


Recovery Readiness Assessment: Ottumwa

September, 2024



Report provided to the Iowa Department of Health and Human Services

This project is supported by State Opioid Response funds through the Iowa Department of Health and Human Services, Bureau of Substance Use (IowaHHS) via a subaward from the Substance Abuse and Mental Health Services Administration (SAMHSA) of the U.S. Department of Health and Human Services (HHS). The contents are those of the author(s) and do not necessarily represent the official views of, nor an endorsement by, IowaHHS, SAMHSA/HHS, or the U.S. Government.

Table of contents

Overview	2
What is a Recovery-Ready Community?	2
What is Recovery?	2
What is Recovery Readiness?	3
What is a Recovery Community Organization?	3
Is Your Community Recovery Ready?	4
What Are the Resources in Your Community?	5
SAMHSA Dimensions of Recovery Resources	6
Social Determinants of Health Recovery Resources	9
Which Neighborhoods in Your Community Need Additional Health Resources and Support?	12
Substance Use Vulnerability	12
Social Determinants of Health	
Appendix 1: Data Used in this Report	18
Appendix 2: Mutual Aid Meetings Near Ottumwa	19
Appendix 3: Resources Near Ottumwa	20

Overview

At the request of the lowa Department of Health and Human Services, Bureau of Substance Use, the Public Science Collaborative (PSC) developed community-specific reports to support recovery efforts in Iowa. Recognizing the need to strengthen substance use recovery efforts throughout the state, we identified a large number of existing recovery-oriented resources in Ottumwa, which we describe and map in the following pages. We developed additional maps to identify at-risk neighborhoods that will benefit from targeted health interventions and additional community resources. For additional questions or information about this report, the data tools described, or the Public Science Collaborative, please reach out to the principal investigators of this study, Dr. Shawn Dorius at sdorius@iastate.edu, or Dr. Cassandra Dorius at cdorius@iastate.edu.

In this report, we define recovery and recovery-ready communities and describe some of the recovery organizations that are emerging across lowa. We then describe the recovery resources that we collected for your community, providing summary information about where your community has strength and where its resource base can look to grow in the future. We then show you how your community recovery services and resources align with the Substance Abuse and Mental Health Administration (SAMHSA) categories of recovery and where those resources are in your community. We also classified your community assets according to the Centers for Disease Control's social determinants of health framework, which can be useful as you think holistically about the health and well-being of people living there.

We have added two other sets of data and maps in this report that might be helpful in your recovery readiness planning. The first is a set of maps that identify substance use vulnerability for census tracts in your community. These can be helpful in knowing what kinds of substances people are most likely to be recovering from in your community, where to marshal resources and efforts to support at-risk neighborhoods, and where to plan events that meet people where they are. A second set of data and maps project neighborhood-level scores for a community health index that measures the social determinants of health problems. This index is designed to help practitioners and local community groups better understand neighborhoods that could use extra support, resources, and investments to improve the health and well-being of individuals and families.

What is a Recovery-Ready Community?

What is Recovery?

The Iowa Department of Health and Human Services and the Substance Abuse and Mental Health Services Administration (SAMHSA) use the following working definition:

"A process of change through which individuals improve their health and wellness, live a self-directed life, and strive to reach their full potential."

A second useful definition of recovery that has influenced the PSC approach to recovery community readiness was developed by Bill White:

"Recovery is the experience through which individuals, families, and communities impacted by severe alcohol and other drug (AOD) problems utilize internal and external resources to voluntarily resolve these problems, heal the wounds inflicted by AOD-related problems, actively manage their continued vulnerability to such problems, and develop a healthy, productive, and meaningful life."

Common to both definitions is that recovery is not a state or moment in life, but a process of moving toward better health in an actively managed and self-directed way. Recovery takes time and often involves not just the individual, but family and community. For this reason, the external resources noted in the White definition are what motivate our emphasis on recovery-ready communities. Resources outside of the individual, including housing, transportation, recreation, alcohol advertising, and schools, can lead to an early onset of recovery, longer recovery, and more stable recovery. One way these external resources contribute to recovery is through their impact on individual recovery capital. If we knew which resources were most helpful to long-run recovery, we could target towns and cities with large stocks of 'recovery resources' to grow Recovery Community Centers.

What is Recovery Readiness?

A recovery-ready community provides a comprehensive and supportive environment for individuals recovering from substance use disorders (SUD). This includes a continuum of care that spans prevention, treatment, and long-term recovery support. Key elements include accessible healthcare, peer support networks, educational and employment opportunities, harm reduction services, anti-stigma initiatives, and a sense of purpose. By fostering collaboration among community members, institutions, and policymakers, a recovery-ready community aims to create a nurturing ecosystem that promotes sustained recovery and overall well-being.

In lowa, a recovery-ready community supports multiple recovery pathways, meets the needs of its recovery population, is integrated and coordinated across the formal and informal recovery-oriented system of care, and has a vibrant recovery culture.

What is a Recovery Community Organization?

Recovery organizations are groups or institutions that support individuals recovering from substance use disorders. While recovery organizations come in many forms, they share a common commitment to providing a range of services and resources to help people sustain their recovery, improve their health and well-being, and reintegrate into society. Most community-based recovery organizations will offer some form of peer support, either in the form of peer support specialists, recovery coaches, or mutual aid meetings, and a range of activities and services to grow community and connection among people in recovery. These organizations also offer a substance-free environment where all are welcome and people in recovery can receive guidance in daily living activities such as finding stable housing, a job, volunteer opportunities, recreation and social groups, and linkages to legal support, for example. A few of the most well-known recovery organizations include:

- Recovery Houses: These are safe, substance-free living environments that support people in recovery from substance use disorders. Most recovery houses provide a structured and supportive community where residents can focus on their recovery journey and live among other people in recovery. Oxford Houses are among the most well-known recovery residences.
- Recovery Community Centers: These centers are free, universal access physical spaces that offer a variety
 of services to support individuals in recovery. A typical recovery community center will host mutual aid meetings, maintain a network of local recovery coaches, engage in community advocacy for people in recovery,
 and coordinate life-skills training, social activities, employment assistance, housing assistance, and linkages
 to educational resources. They will also coordinate with first responders, parole officers, and emergency departments to support people with substance use disorders.
- Recovery Cafes: These community spaces bring people in recovery together, providing a space to socialize
 with other people in recovery, support one another, and engage in service. Cafés often provide free hot meals,
 beverages, and other basic needs to support people in recovery. They might also offer peer support and other
 activities in a welcoming, substance-free environment. The Recovery Café Network¹ is a good starting place
 to learn more.
- Recovery High Schools and Collegiate Recovery Programs: These educational institutions provide a supportive environment for students in recovery, helping them achieve academic success while maintaining their sobriety. They do this in much the same way as community centers and cafes, by offering peer support, community, and recovery-focused activities. Iowa currently has three collegiate recovery programs.

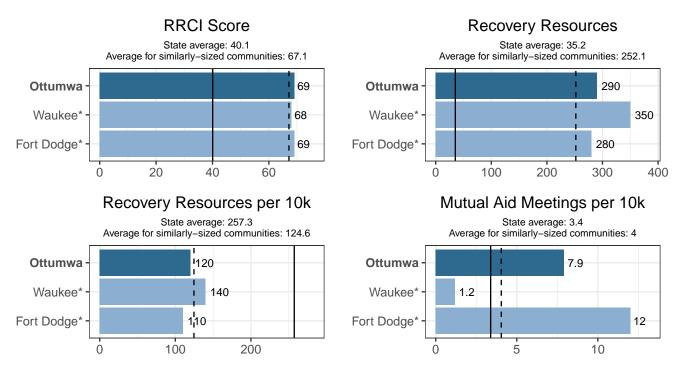
¹https://recoverycafenetwork.org/

Is Your Community Recovery Ready?

We consulted scientific literature on substance use recovery and engaged key stakeholders, including people in recovery and individuals from around the country and in Iowa who work directly with recoverees. From these efforts, we identify 24 categories of community-based recovery resources and services. Collecting all of that data for each of Iowa's cities and towns yielded a total of nearly 40,000 community resources that support recovery. We mapped and analyzed these resources to identify a short list of 'Recovery Ready' communities across the state, culminating in the first-of-its-kind index: The Recovery Ready Community Index (RRCI).

The RRCI is comprised of three sub-indices: total number of resources, total resources per 10,000 population, and total mutual aid meetings per 10,000 population (the first two categories include all resources except mutual aid meetings). A community's score is calculated by its percentile rank among all lowa communities. For instance, the community with the most resources has a total resources percentile score of 99, while the one with the fewest has a score of 0. A community's overall recovery readiness score is the average of its percentile ranking across each of the three sub-indices. The Public Science Collaborative designed and created a public-facing, interactive dashboard that allows people to for further explore the RRCI, compare recovery readiness scores, and evaluate communities.

Figure 1 below displays recovery resources in Ottumwa compared to the two lowa cities most similar in population, Waukee and Fort Dodge, as well as the state average and average for cities in a similar population group (10,000 - 49,999).



^{*} The Iowa cities most comparable to Ottumwa by population are Waukee and Fort Dodge.

Figure 1: Recovery Resources in Ottumwa

Ottumwa ranks 12th of 31 on the RRCI in its size category (10,000 - 49,999). In the same population group, Ottumwa ranks 9th in total resources, 18th in resources per 10,000 people, and 3rd in mutual aid meetings per 10,000 people.

In addition to the RRCI, a community might also consider resource diversity. That is, whether Ottumwa has a wide range of types of resources to support multiple pathways to recovery. On this measure, Ottumwa has 18 types of non-meeting resources, compared to the average of 13.7 for cities with a population of 10,000 - 49,999.

^{**} The solid vertical line represents the average for all 944 communities in Iowa and the dashed vertical line represents the average for Iowa communities with populations of 10,000 – 49,999 people.

²https://publicsciencecollaborative.shinyapps.io/RRCI/

What Are the Resources in Your Community?

Overall, Ottumwa has 27 mutual aid meetings and 263 non-meeting recovery resources non-meeting recovery resources. The tables below include data about the specific kinds of mutual aid meetings and other recovery resources available in your community. Appendices 2 and 3 have a full list of these resources. Following the tables, we have prepared maps that break up the data into categories of similar types of resources and show where resources are located in Ottumwa. These maps can be used to help identify areas that already have plentiful recovery resources and those that have limited resources and may need additional support.

Table 1: Types of Mutual Aid Meetings in Ottumwa

Meeting Type	Total Meeting Locations	Total Meetings
Alcoholics Anonymous	13	13
Narcotics Anonymous	4	11
Celebrate Recovery	2	2
Gamblers Anonymous	1	1

Table 2: Types of Recovery Resources in Ottumwa

Resource Type	Total Resources
Place of Worship	62
Playground	41
Baseball/Softball Diamond	24
Childcare Provider	24
Public Park	17
Tennis Court	16
School	11
Outdoor Basketball Court	9
MAT Site	7
SUD or Gambling Treatment Center	7
Drug Drop-off Site	5
Outdoor Volleyball Court	4
Peer Support Provider	4
Rural Health Clinic	4
Soccer Field	4
Family Support Specialist	3
Football Field	3
Hospital	3 3 3 3 2
Mental & Behavioral Health Center	3
Other Sports Facilities	3
Section 8 Housing	
College or University	1
Lake	1
Library	1
SUD Recovery Coach	1
VA Hospital or Clinic	1
Workforce Development Office	1
YMCA	1

SAMHSA Dimensions of Recovery Resources

As defined by SAMHSA, recovery is "A process of change through which individuals improve their health and wellness, live self-directed lives, and strive to reach their full potential." Because recovery is holistic and can look different for everybody, the SAMHSA Dimensions of Recovery listed below help identify the different parts of life and the different resources that are useful in supporting recovery. The following maps identify resources in Ottumwa that fit into each of those dimensions of recovery.

The SAMHSA Dimensions of Recovery include (Click here for more information³):

- **Community** (Peer Support–Specialists and Coaches, Recovery Organizations–Community and Collegiate, Mutual Aid Meetings, Libraries, Parks and Playgrounds, Lakes and Beaches, Trails, Sports Facilities)
- **Health** (Access Centers, Drug Drop Off Sites, Hospitals and Clinics, MAT Sites, Mental & Behavioral Health Centers, SUD and Gambling Treatment Centers, YMCA Gyms)
- **Home** (Childcare Providers, Recovery Housing, Section Eight Housing, Shelters, Intimate Partner Violence Programs)
- Purpose (Workforce Development Offices, Colleges and Universities, K-12 Schools, Places of Worship)

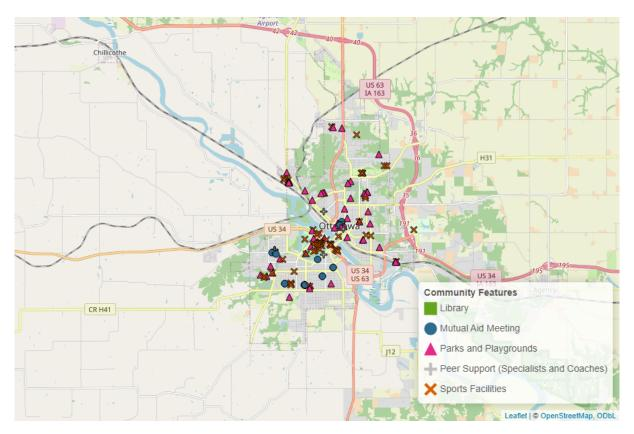


Figure 2: Community Resources in Ottumwa

³https://www.samhsa.gov/find-help/recovery

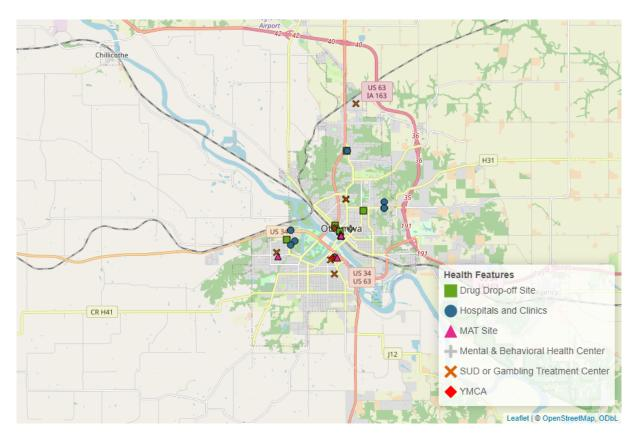


Figure 3: Health Resources in Ottumwa

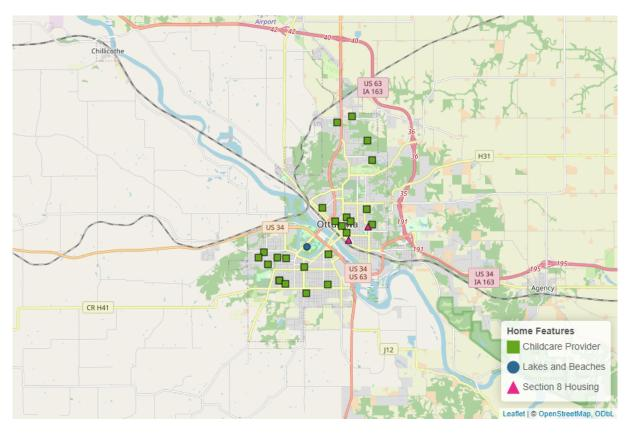


Figure 4: Home Resources in Ottumwa

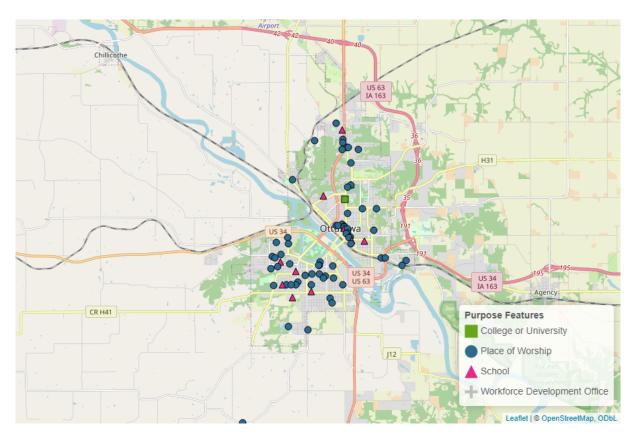


Figure 5: Purpose Resources in Ottumwa

Social Determinants of Health Recovery Resources

The Social Determinants of Health is an established framework for thinking about the conditions of a person's life that contribute to their overall well-being. For example, a family that living in an area with limited resources supporting families and children (such as childcare providers and parks or playgrounds) may experience other struggles as a result, like increased transportation costs that place stressors on a family's finances. These maps can also be used in conjunction with the population data in the next section to help identify vulnerable populations and neighborhoods. Neighborhoods with health and substance use vulnerabilities may need greater access to specific supporting resources.

The SDOH categories include (Click here for more information⁴):

- Health Care Access and Quality (Access Centers, Drug Drop Off Sites, Hospitals and Clinics, MAT Sites, Mental & Behavioral Health Centers, SUD and Gambling Treatment Centers)
- Social and Community Context (Peer Support–Specialists and Coaches, Recovery Organizations–Community and Collegiate, Intimate Partner Violence Programs, Mutual Aid Meetings, Places of Worship)
- **Neighborhood and Built Environment** (Libraries, Parks and Playgrounds, YMCA Gyms, Lakes and Beaches, Trails, Sports Facilities)
- Education Access and Quality (Colleges and Universities, K-12 Schools)
- Economic Stability (Childcare Providers, Recovery Housing, Section Eight Housing, Shelters, Workforce Development Offices)

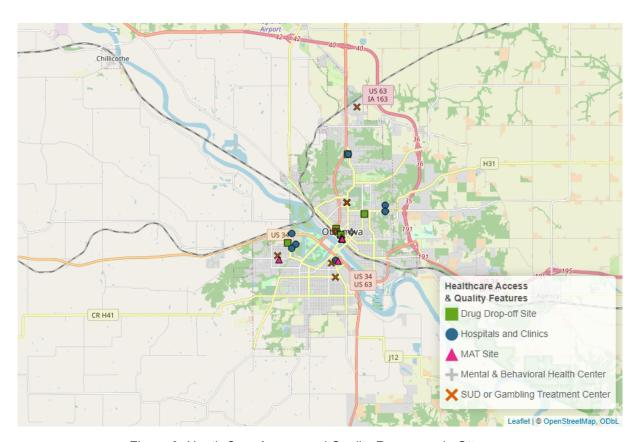


Figure 6: Heath Care Access and Quality Resources in Ottumwa

⁴https://health.gov/healthypeople/priority-areas/social-determinants-health

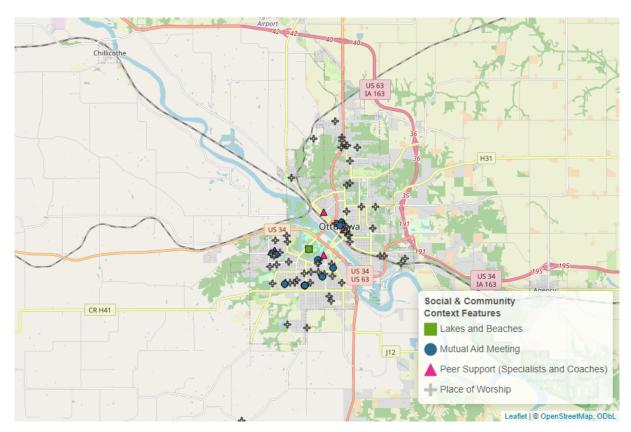


Figure 7: Social and Community Context Resources in Ottumwa

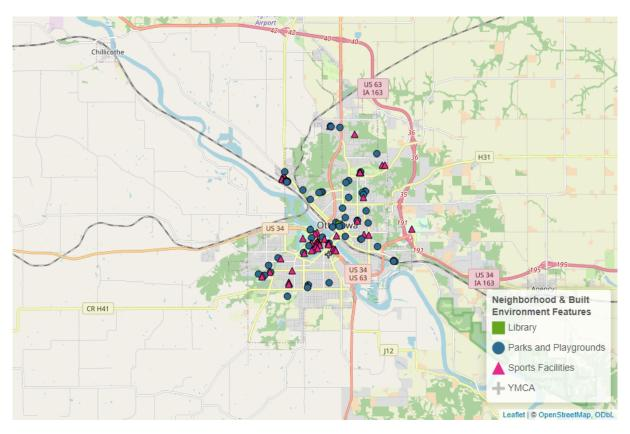


Figure 8: Neighborhood and Built Environment Resources in Ottumwa

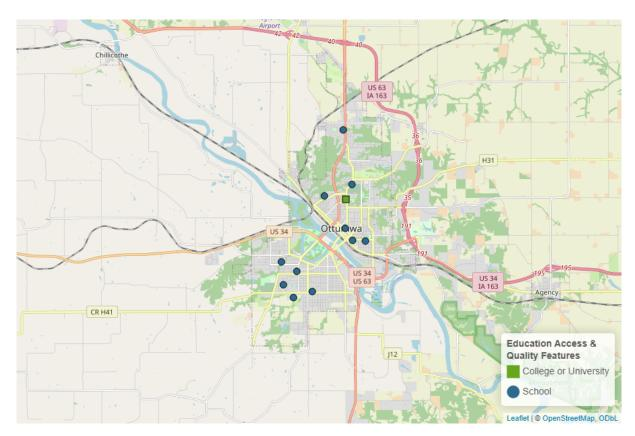


Figure 9: Education Access and Quality Resources in Ottumwa

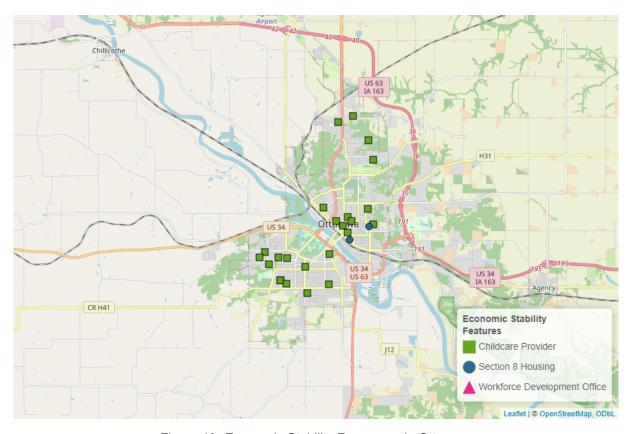


Figure 10: Economic Stability Resources in Ottumwa

Which Neighborhoods in Your Community Need Additional Health Resources and Support?

Substance Use Vulnerability

The Public Science Collaborative has developed data resources to help community organizations, local governments, and public health practitioners resources more effectively target substance use prevention, treatment, and recovery interventions to the places in greatest need. Geographic 'hot spots' identify places where local residents are at exceptionally high risk for substance use disorder. We estimated statistical models using administrative data from the Treatment Episode Admissions Dataset (TEDS-A) and the National Survey of Drug Use and Health (NSDUH) to measure significant relationships between substances of misuse and socio-demographic characteristics known to affect health equity and substance use vulnerability. These maps use Census Bureau estimates of these same neighborhood characteristics, by census tract, to create indexes for each substance. Once mapped, these data help us to identify places with especially high concentrations of at-risk characteristics that need targeted resources to reduce health inequities. You can explore the maps interactively and learn more about the underlying models on PSC's dashboard for substance use vulnerability.⁵

Identification of towns and neighborhoods with exceptionally high (or low) risk of harmful use of a specific substance can guide public health outreach efforts and enable more targeted, substance-specific interventions based on known neighborhood risk factors. To assist in this work, the following pages include substance use vulnerability maps for overall substance use, opioids, methamphetamine, heroin, alcohol, cannabis, cocaine, and benzodiazepines.

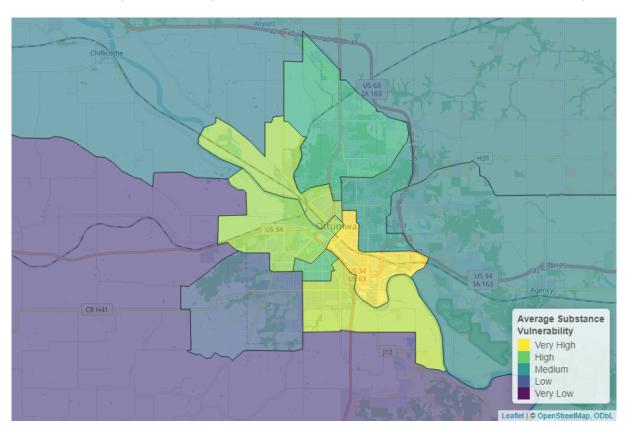


Figure 11: Overall Substance Use Vulnerability in Ottumwa

Overall substance use vulnerability varies by neighborhood in Ottumwa, but is generally higher than other communities in lowa. Due to neighborhood vulnerability, specific neighborhoods may benefit from a targeted approach rather than community-wide efforts. Community-wide vulnerability was highest for heroin, and a breakdown for each substance is shown in the figures below.

⁵https://publicsciencecollaborative.shinyapps.io/substance_use_vulnerability/

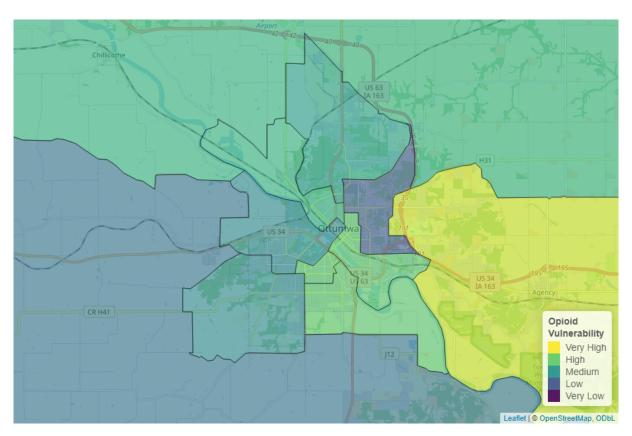


Figure 12: Opioid Vulnerability in Ottumwa

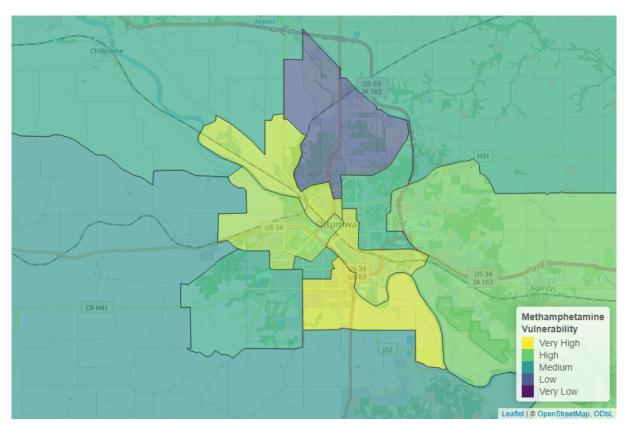


Figure 13: Methamphetamine Vulnerability in Ottumwa

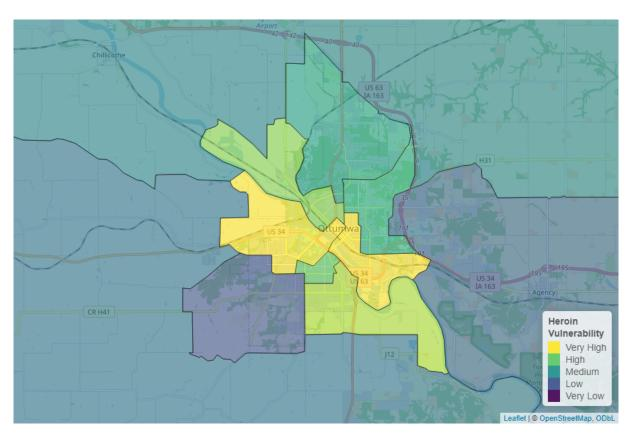


Figure 14: Heroin Vulnerability in Ottumwa

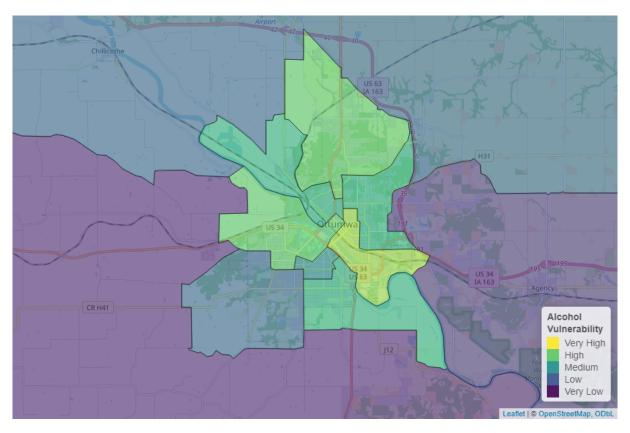


Figure 15: Alcohol Vulnerability in Ottumwa

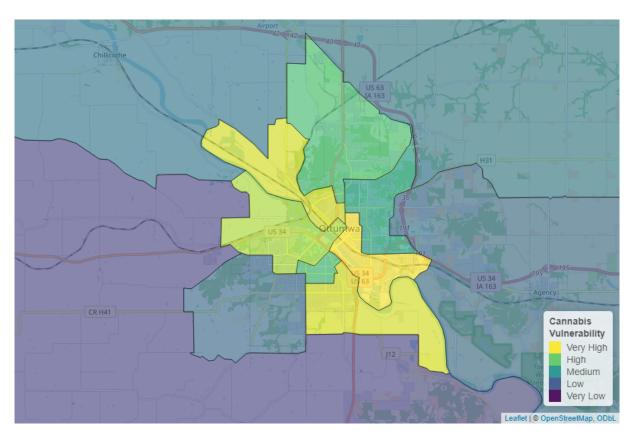


Figure 16: Cannabis Vulnerability in Ottumwa

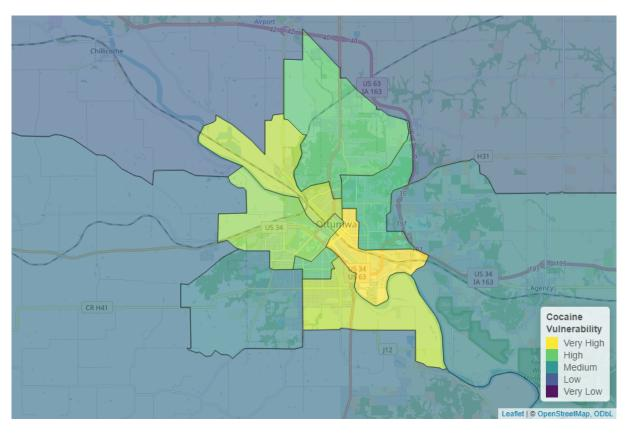


Figure 17: Cocaine Vulnerability in Ottumwa

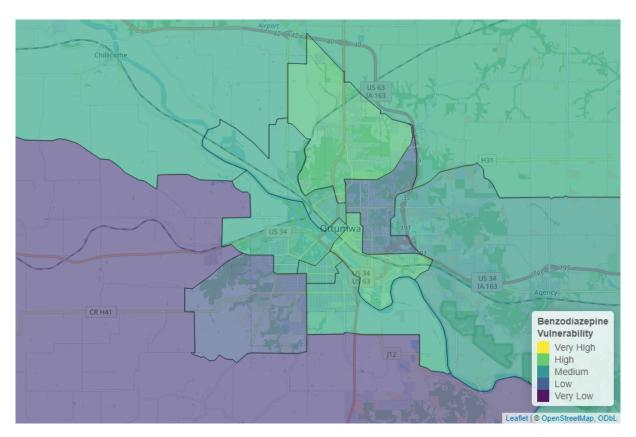


Figure 18: Benzodiazepine Vulnerability in Ottumwa

Social Determinants of Health

In addition to the neighborhood vulnerability maps above, the Public Science Collaborative created a neighborhood map to understand health disparities in Ottumwa that draws on well-established social determinants of health. By social determinants, we refer to social and environmental risks that can affect someone's overall health and well-being. For example, in places with high average levels of education and low unemployment rates, residents tend also to have better overall health (e.g. longer life span and more healthy years of living). In places where average incomes are low and the rates of single parenting are high, people often have worse health, including higher death rates due to overdose and fewer healthy days. Knowing something about where the social determinants of health support well-being and where their scarcity decreases well-being can help local community organizations and governments to target better investments to reduce health disparities between neighborhoods. You can interactively explore social determinants of health across the state and look at individual components on PSC's SDOH Dashboard.⁶

Our index of social determinants of health looks at overall health vulnerability, education, health insurance coverage, English proficiency, unemployment, and poverty. According to the social determinants we considered, lack of education is the biggest risk factor for poor health in Ottumwa. Overall, health risks in Ottumwa are higher than the average for communities in lowa.

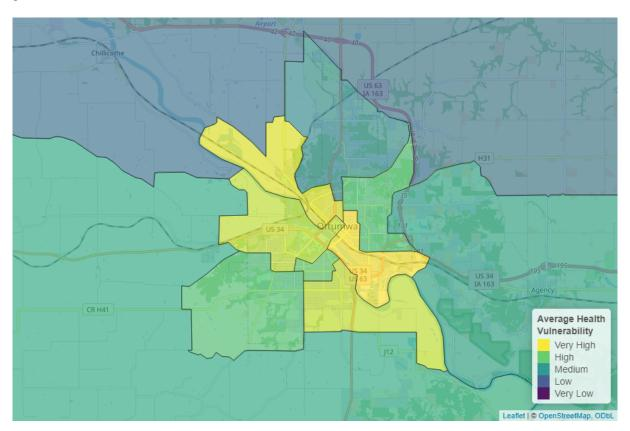


Figure 19: Overall Health Vulnerability in Ottumwa

⁶https://publicsciencecollaborative.shinyapps.io/sdoh/

Appendix 1: Data Used in this Report

The data used in this report is a variety of recovery, community, and well-being resources that can be useful to individuals in recovery. To collect this data, we used various public resources, including government agencies and recovery websites. The data sources can be found in the table below. Our collection of data may not cover every single resource in lowa, but it represents the primarily publicly available data found through our research and following the advice of substance use experts and researchers. This data was acquired through several means, including simple downloads, manual data entry, computer reading of PDF files, scraping websites, and utilization of APIs. There are also several resource finder tools to help find a specific resource in an area, including the Recovery Resource Finder, Well-Being Resource Finder, and Physical Activity Resource Finder.

Table 3: Recovery Data Sources

Resource Type	Source
Beach	Iowa DNR
Library	Institute of Museum and Library Services
Playground	OpenStreetMap
Public Park	OpenStreetMap
Trail	OpenStreetMap
Outdoor Basketball Court	OpenStreetMap
Football Field	OpenStreetMap
Soccer Field	OpenStreetMap
Baseball/Softball Diamond	OpenStreetMap
Tennis Court	OpenStreetMap
Pickleball Court	OpenStreetMap
Outdoor Volleyball Court	OpenStreetMap
Other Sports Facilities	OpenStreetMap
Family Support Specialist	Wellpoint Peer Support Inventory
Mutual Aid Meeting	Various Websites
Peer Support Provider	Wellpoint Peer Support Inventory
Recovery Organizations (Community and Collegiate)	Manual Addition
SUD Recovery Coach	Wellpoint Peer Support Inventory
Lake	Iowa DNR
Access Center	Manual Addition
Drug Drop-off Site	Iowa Geodata
Hospital	Iowa Medicaid Provider Search
MAT Site	SAMHSA
Mental & Behavioral Health Center	Iowa DHHS
Rural Health Clinic	Iowa Association of Rural Health Clinics
SUD or Gambling Treatment Center	Iowa DHHS
VA Hospital or Clinic	U.S. Department of Veterans Affairs
YMCA	Heartland YMCA Alliance
Childcare Provider	Iowa DHHS
Recovery Housing	Iowa DHHS
Section 8 Housing	U.S. Department of Housing and Urban Development
Shelter	Homeless Shelters Directory
Intimate Partner Violence Program	Iowa Coalition Against Domestic Violence
Workforce Development Office	Iowa Workforce Development
College or University	Wikipedia
School	lowa Department of Education
Place of Worship	ExpertGPS.com
State Park	lowa DNR

⁷http://public-science.org/recoveryresources

⁸http://public-science.org/communityresources

⁹http://public-science.org/physicalactivity

Appendix 2: Mutual Aid Meetings Near Ottumwa

Table 4: Mutual Aid Meetings in Ottumwa

Meeting Type	Group	Address	Weekly Meeting #
Alcoholics Anonymous	A New Life Group	1601 Albia Rd, Ottumwa, IA 52501, USA	1
Alcoholics Anonymous	Beginners Meeting	410 W Keota St, Ottumwa, IA 52501, USA	1
Alcoholics Anonymous	Bloom Where You Are Planted Group	1210 W Williams St, Ottumwa, IA 52501, USA	1
Alcoholics Anonymous	Camel Club 2nd Saturday Potluck and Speaker	410 W Keota St, Ottumwa, IA 52501, USA	1
Alcoholics Anonymous	Come as You Are, Stick Meeting	410 W Keota St, Ottumwa, IA 52501, USA	1
Alcoholics Anonymous	Drunks Unlimited Group	1210 W Williams St, Ottumwa, IA 52501, USA	1
Alcoholics Anonymous	Group Neuva Vida Monday Night	410 W Keota St, Ottumwa, IA 52501, USA	1
Alcoholics Anonymous	Just Because We Can	410 W Keota St, Ottumwa, IA 52501, USA	1
Alcoholics Anonymous	Just The Facts Book Study	410 W Keota St, Ottumwa, IA 52501, USA	1
Alcoholics Anonymous	Marvelous Monday	410 W Keota St, Ottumwa, IA 52501, USA	1
Alcoholics Anonymous	Recovery Group	205 N James St, Ottumwa, IA 52501, USA	1
Alcoholics Anonymous	Turning Point	1527 Albia Rd, Ottumwa, IA 52501, USA	1
Alcoholics Anonymous	UAW Hall Group	205 N James St, Ottumwa, IA 52501, USA	1
Celebrate Recovery	Selix Hall & Life Center	733 Church St, Ottumwa, IA 52501	1
Celebrate Recovery	The Church of Ottumwa	138TH N Washington St, Ottumwa IA 52501	1
Gamblers Anonymous	Ottumwa G.A.	410 W Keota St, Ottumwa, IA 52501, USA	1
Narcotics Anonymous	Camel Club	410 W Keota St, Ottumwa, IA 52501, USA	1
Narcotics Anonymous	Never Alone Never Again Group	202 S Davis St, Ottumwa, IA 52501, USA	3
Narcotics Anonymous	New Beginnings	138 N Washington St, Ottumwa, IA 52501, USA	1
Narcotics Anonymous	O-Town NA at Noon Group	202 S Davis St, Ottumwa, IA 52501, USA	6

Appendix 3: Resources Near Ottumwa

Table 5: Recovery Resources in Ottumwa

Resource Type	Name	Address
Baseball/Softball Diamond	Frank Huston Field	Ottumwa, Wapello County, Iowa, 52501, United States
Baseball/Softball Diamond	Legion Memorial Field	Ottumwa, Wapello County, Iowa, 52501, United States
Baseball/Softball Diamond	R.L. Hellyer Softball Field	Ottumwa, Wapello County, Iowa, 52501, United States
Baseball/Softball Diamond	21 Baseball/Softball Diamonds	Ottumwa, Wapello County, Iowa, 52501, United States
Outdoor Basketball Court	8 Outdoor Basketball Courts	Ottumwa, Wapello County, Iowa, 52501, United States
Outdoor Basketball Court	1 Outdoor Basketball Court	Wapello County, Iowa, 52501, United States
Childcare Provider	Cara McElmury	606 Lee AVE, Ottumwa, IA, 52501
Childcare Provider	Caritas Felices, LLC	726 W 4th ST, Ottumwa, IA, 52501
Childcare Provider	Donel Ghastalani	225 Gara ST, Ottumwa, IA, 52501
Childcare Provider	Elizabeth Weber	2634 Marilyn RD, Ottumwa, IA, 52501
Childcare Provider	Ericka Styles	1120 Elm CT, Ottumwa, IA, 52501
Childcare Provider	Gee Gee's Home Daycare Services	501 Hamilton ST, Ottumwa, IA, 52501
Childcare Provider	Heather Jones	2831 Oak Meadow DR, Ottumwa, IA, 52501
Childcare Provider	Kathy Robertson	1814 Albia RD, Ottumwa, IA, 52501
Childcare Provider	Kimberly Hoff	577 Crestview AVE, Ottumwa, IA, 52501
Childcare Provider	Kimberly Stansberry-Clark	141 E Court ST, Ottumwa, IA, 52501
Childcare Provider	Lindsay Breese	430 N Quincy AVE, Ottumwa, IA, 52501
Childcare Provider	Lori Nichols	545 Morris ST, Ottumwa, IA, 52501
Childcare Provider	Melissa Daycare, LLC	336 Lynwood AVE, Ottumwa, IA, 52501
Childcare Provider	Ottumwa Christian School Preschool	438 McKinley Ave, Ottumwa, IA, 52501
Childcare Provider	Ottumwa Y Discovery Lane	611 N Hancock, Ottumwa, IA, 52501
Childcare Provider	Pickwick Early Childhood Center	1306 W Williams St, Ottumwa, IA, 52501
Childcare Provider	Prime Time Youth Care - Pickwick	1306 W Williams, Ottumwa, IA, 52501
Childcare Provider	Rachel Spurgeon	1931 Gladstone ST, Ottumwa, IA, 52501
Childcare Provider	Seton Catholic Preschool and After Care	117 E 4th ST, Ottumwa, IA, 52501
Childcare Provider	Sherry McKay	308 Wildwood DR, Ottumwa, IA, 52501
Childcare Provider	Sieda Child Development Center	Bldg 16 613 Indian Hills Drive, Ottumwa, IA, 52501
Childcare Provider	Wapello County Head Start @ Lutheran	126 N Jefferson St, Ottumwa, IA, 52501
Childcare Provider	Wapello County Head Start @ Presbyterian	228 W 4th St, Ottumwa, IA, 52501
Childcare Provider	Yurieska Aguero Cancio	1203 George ST, Ottumwa, IA, 52501
College or University	Indian Hills Community College	Indian Hills Community College, Ottumwa, IA, 52501
Drug Drop-off Site	Hy-Vee Drugstores Pharmacy	1140 N Jefferson St, Ottumwa, IA, 52501
Drug Drop-off Site	Hy-Vee Pharmacy #1 (1504)	1025 N. Quincy, Ottumwa, IA, 52501
Drug Drop-off Site	Hy-Vee Pharmacy #2 (1505)	2453 N. Court, Ottumwa, IA, 52501
Drug Drop-off Site	NuCara Pharmacy	107 West Main, Ottumwa, IA, 52501
Drug Drop-off Site	Ottumwa Police Department	330 West 2nd Street, Ottumwa, IA, 52501
Family Support Specialist	Community Regional Center	123 E 3rd St, Ste 2, Ottumwa, IA 52501
Family Support Specialist	Children Integrated Health Home	1527 Albia Rd, Ottumwa, IA 52501
Family Support Specialist	Childrn Integrated Health Home	1527 Albia Rd, Ottumwa, IA 52501
Football Field	Ottumwa High School Football Practice Facility	Ottumwa, Wapello County, Iowa, 52501, United States
Football Field	Schaefer Field	Ottumwa, Wapello County, Iowa, 52501, United States
Football Field	1 Football Field	Ottumwa, Wapello County, Iowa, 52501, United States
Hospital	Ottumwa Regional Health Center	Psychiatric Unit, 1001 Pennsylvania Ave , Ottumwa, la 52501

Hospital Ottumwa Regional Health Center Rchp-Ottumwa, Inc, 1001 East Pennsylvania Ave, Ottumwa, la 52501 Hospital Ottumwa Regional Health Center Aru Rehabilitation Sub-Part, 1001 Pennsylvania Ave, Ottumwa, la 52501 Lake No Address in Data Ottumwa Lagoon Ottumwa Public Library Library 102 W 4th St, Ottumwa, IA, MAT Site Angie Marie Catlin, NP River Hills Community Health Center, 201 S Market, Otttumwa, IA 52501 MAT Site Dr. Cyndi Jo McCormick, D.O. 201 South Market Street, Ottumwa, IA 52501 MAT Site Kimberly Joan Brown, NP 522 N Hancock, Ottumwa, IA 52501 MAT Site Margaret Maeve Fuller, NP 201 S. Market, Ottumwa, IA 52501 MAT Site Misti D Deutschle, NP 2111 330th Ave., PO Box 316, Fort Madison, IA MAT Site Patricia Lou Tucker 1626 Morgan St Suite 4, Keokuk, IA 52632 MAT Site Rebecca Elizabeth Bowman, NP 201 S Market, Ottumwa, IA 52501 217 E. 5th ST., Ottumwa, IA Mental & Behavioral Health American Home Finding Association Center Mental & Behavioral Health Southern Iowa Economic Development; 310 W. Main St., Ottumwa, IA Center SEIDA Behavioral Health Southern Iowa Mental Health Center Mental & Behavioral Health 110 East Main Street, Ottumwa, IA Center Ottumwa Skate Park Other Sports Facilities Ottumwa, Wapello County, Iowa, 52501, United States Other Sports Facilities 1 Other Sports Facility Ottumwa, Wapello County, Iowa, 52501, United States Other Sports Facilities 1 Other Sports Facility Wapello County, Iowa, 52501, United States Public Park Ballingall Park No Address in Data Public Park Bell Park No Address in Data Caldwell Park No Address in Data Public Park Public Park Central Park No Address in Data Public Park Foster Park No Address in Data Public Park Franklin Park No Address in Data No Address in Data Public Park Greater Ottumwa Park Hamilton Park No Address in Data Public Park Public Park Hillcrest Park No Address in Data Public Park Jefferson Park No Address in Data Memorial Park No Address in Data Public Park Public Park Pickwick Park No Address in Data Public Park Riverside Park No Address in Data Public Park Union Park No Address in Data Public Park War Memorial Park No Address in Data Public Park Wayside Park No Address in Data Public Park Wildwood Park No Address in Data Peer Support Provider **ACT Team** 1528 Albia Rd, Ottumwa, IA 52501 Peer Support Provider Adult Integrated Health Home 1527 Albia Rd, Ottumwa, IA 52501 Peer Support Provider Adult Integrated Health Home 1527 Albia Rd, Ottumwa, IA 52501 Peer Support Provider **Promise Center** 531 Church St, Ottumwa, IA 52501 Place of Worship Albia Road Southern Baptist Church No Address in Data Place of Worship Apostolic Church of Christ No Address in Data Place of Worship **Bethany Baptist Church** No Address in Data Place of Worship Bethel United Pentecostal Church No Address in Data Place of Worship Bible Baptist Church No Address in Data Place of Worship Bnai Jacob Synagogue No Address in Data Place of Worship Calvary Baptist Church No Address in Data Place of Worship Calvary Open Bible Church No Address in Data Place of Worship Church of God Prophecy No Address in Data Place of Worship Church of Jesus Christ Ottumwa No Address in Data Place of Worship Church of the Brethren No Address in Data Place of Worship Cornerstone Community Church No Address in Data Davis Street Christian Church Place of Worship No Address in Data Place of Worship **Dove Ministries Church** No Address in Data Place of Worship No Address in Data East End Christian Church Place of Worship East End Pentecostal Church No Address in Data

Place of Worship	East End Presbyterian Church	No Address in Data
Place of Worship	Evangelistic Foursquare Church	No Address in Data
Place of Worship	Evangelistic Temple	
·		No Address in Data
Place of Worship	Faith Chapel Open Bible	No Address in Data
Place of Worship	First Assembly of God Church	No Address in Data
Place of Worship	First Baptist Church	No Address in Data
Place of Worship	First Christian Church	No Address in Data
Place of Worship	First Church - Open Bible	No Address in Data
Place of Worship	First Church of Christ Science	No Address in Data
Place of Worship	First Church of God	No Address in Data
Place of Worship	First Church of the Nazarene	No Address in Data
Place of Worship	First Church of the Open Bible	No Address in Data
Place of Worship	First Foursquare Church	No Address in Data
Place of Worship	First Lutheran Church	No Address in Data
Place of Worship	First Pentecostal Assembly of God	No Address in Data
	Church	
Place of Worship	First Presbyterian Church	No Address in Data
Place of Worship	High Point Foursquare Gospel Church	No Address in Data
Place of Worship	Jehovahs Witnesses	No Address in Data
·		
Place of Worship	Jesus is the Answer Fellowship	No Address in Data
Place of Worship	New Hope Baptist Church	No Address in Data
Place of Worship	New Life Church	No Address in Data
Place of Worship	North Court Baptist Church	No Address in Data
Place of Worship	Northgate Alliance Church	No Address in Data
Place of Worship	Ottumwa Baptist Temple	No Address in Data
Place of Worship	Ottumwa Church of Christ	No Address in Data
Place of Worship	Ottumwa Community Church	No Address in Data
Place of Worship	Penn Avenue Free Methodist Church	No Address in Data
Place of Worship	Pickwick Church of Christ	No Address in Data
Place of Worship	Plymouth Brethren Bible Chapel	No Address in Data
Place of Worship	Plymouth Congergational United Church	No Address in Data
Place of Worship	Riverside United Methodist Church	No Address in Data
Place of Worship	Saint Marys Catholic Church	No Address in Data
Place of Worship	Saint Patricks Catholic Church	No Address in Data
Place of Worship	Saint Paul Lutheran Church	No Address in Data
	_	
Place of Worship	Savannah Church of Christ	No Address in Data
Place of Worship	Second Baptist Church	No Address in Data
Place of Worship	Seventh Day Adventist Church	No Address in Data
Place of Worship	The Church of Jesus Christ of Latter Day	No Address in Data
	Saints	
Place of Worship	Trinity Church of the Nazarene	No Address in Data
Place of Worship	Trinity Episcopal Church	No Address in Data
Place of Worship	Trinity Lutheran Church	No Address in Data
Place of Worship	Wesley United Methodist Church	No Address in Data
Place of Worship	Westminster Presbyterian Church	No Address in Data
Place of Worship	Wildwood Evangelical Free Church	No Address in Data
Place of Worship	Zion Church	No Address in Data
Place of Worship	Zion Community Church of God	No Address in Data
Playground	41 Playgrounds	No Address in Data
SUD Recovery Coach	LORE Program	725 W 2nd St, Ottumwa, IA 52501
Rural Health Clinic	Easycare Walk In Clinic	2453 N Court Street, Ottumwa, IA, 52501
Rural Health Clinic	Mercyone Ottumwa Family & Internal	522 N Hancock Street, Ottumwa, IA, 52501
Nurai Health Cililic		322 N Hallcock Street, Ottumwa, IA, 32301
Dural Health Clinic	Medicine Clinic	020 N. Ouiney Avenue Ottumus IA E2E01
Rural Health Clinic	Ottumwa Medical Clinic	920 N Quincy Avenue, Ottumwa, IA, 52501
Rural Health Clinic	Ottumwa Walk In Clinic	1255 Theatre Drive, Ottumwa, IA, 52501
School	Douma Elementary School	307 W. Mary St., Ottumwa, IA, 52501
School	Eisenhower Elementary School	2624 Marilyn Rd, Ottumwa, IA, 52501
School	Evans Middle School	812 Chester Avenue, Ottumwa, IA, 52501
School	Horace Mann Elementary School	1523 N Court St, Ottumwa, IA, 52501
School	James Elementary School	1001 N Benton, Ottumwa, IA, 52501
School	Liberty Elementary School	50 Traxler Drive, Ottumwa, IA, 52501
School	Ottumwa High School	501 E 2nd, Ottumwa, IA, 52501
School	Pickwick Early Childhood Center	1306 W Williams, Ottumwa, IA, 52501
	-	

School Wilson Elementary School 1102 E. 4th St., Ottumwa, IA, 52501 School Ottumwa Christian School 438 McKinley Ave, Ottumwa, IA, 52501 School Seton Catholic School 117 E 4th St, Ottumwa, IA, 52501 Section 8 Housing HILLSIDE APTS ~ OTTUMWA 118 S Union St, Ottumwa, IA, 52501 Section 8 Housing Wapello Woods 720 N Fellows Ave, Ottumwa, IA, 52501 Soccer Field 3 Soccer Fields Ottumwa, Wapello County, Iowa, 52501, United States Soccer Field 1 Soccer Field Wapello County, Iowa, 52501, United States SUD or Gambling Treatment First Resources Corporation 102 N Hancock St., Ottumwa, IA, 52501, United Center SUD or Gambling Treatment First Resources Corporation 2942 Oak Meadow Dr., Ottumwa, IA, 52501, Center **United States** SUD or Gambling Treatment First Resources Corporation 433 N Weller, Ottumwa, IA, 52501, United Center States SUD or Gambling Treatment River Hills Community Health Center PO Box 458, 201 S Market Street, Ottumwa, IA, Substance Use Disorder Program Center 52501, United States River Hills Community Health Center SUD or Gambling Treatment PO Box 458, 216 S Market, Ottu, IA, 52501, Center Substance Use Disorder Program **United States** Southern Iowa Economic Development SUD or Gambling Treatment 310 W Main, Ottumwa, IA, 52501, United States Center Association Behavioral Health and Treatment Services (SIEDA) Southern Iowa Mental Health Center SUD or Gambling Treatment 1527 Albia Road, Ottumwa, IA, 52501, United Center States **Tennis Court** 16 Tennis Courts Ottumwa, Wapello County, Iowa, 52501, United States VA Hospital or Clinic Ottumwa VA Clinic 1020 N Quincy Ave, Ste 1, Ottumwa, IA 52501 Outdoor Volleyball Court 3 Outdoor Volleyball Courts Ottumwa, Wapello County, Iowa, 52501, United Outdoor Volleyball Court 1 Outdoor Volleyball Court Wapello County, Iowa, 52501, United States Workforce Development IowaWORKS Ottumwa 15260 Truman St, Ottumwa, IA 52501 Office 611 N Hancock St, Ottumwa, IA 52501 **YMCA** Ottumwa Family Ymca