

# **Recovery Readiness Assessment: Dubuque**

September, 2024



Report provided to the Iowa Department of Health and Human Services

This project is supported by State Opioid Response funds through the Iowa Department of Health and Human Services, Bureau of Substance Use (IowaHHS) via a subaward from the Substance Abuse and Mental Health Services Administration (SAMHSA) of the U.S. Department of Health and Human Services (HHS). The contents are those of the author(s) and do not necessarily represent the official views of, nor an endorsement by, IowaHHS, SAMHSA/HHS, or the U.S. Government.

## **Table of contents**

Overview	2
What is a Recovery-Ready Community?	2
What is Recovery?	2
What is Recovery Readiness?	
What is a Recovery Community Organization?	3
s Your Community Recovery Ready?	4
What Are the Resources in Your Community?	5
SAMHSA Dimensions of Recovery Resources	
	9
Which Neighborhoods in Your Community Need Additional Health Resources and Support?	12
Substance Use Vulnerability	12
	17
Appendix 1: Data Used in this Report	18
Appendix 2: Mutual Aid Meetings Near Dubuque	19
Appendix 3: Resources Near Dubuque	21

## Overview

At the request of the Iowa Department of Health and Human Services, Bureau of Substance Use, the Public Science Collaborative (PSC) developed community-specific reports to support recovery efforts in Iowa. Recognizing the need to strengthen substance use recovery efforts throughout the state, we identified a large number of existing recoveryoriented resources in Dubuque, which we describe and map in the following pages. We developed additional maps to identify at-risk neighborhoods that will benefit from targeted health interventions and additional community resources. For additional questions or information about this report, the data tools described, or the Public Science Collaborative, please reach out to the principal investigators of this study, Dr. Shawn Dorius at sdorius@iastate.edu, or Dr. Cassandra Dorius at cdorius@iastate.edu.

In this report, we define recovery and recovery-ready communities and describe some of the recovery organizations that are emerging across lowa. We then describe the recovery resources that we collected for your community, providing summary information about where your community has strength and where its resource base can look to grow in the future. We then show you how your community recovery services and resources align with the Substance Abuse and Mental Health Administration (SAMHSA) categories of recovery and where those resources are in your community. We also classified your community assets according to the Centers for Disease Control's social determinants of health framework, which can be useful as you think holistically about the health and well-being of people living there.

We have added two other sets of data and maps in this report that might be helpful in your recovery readiness planning. The first is a set of maps that identify substance use vulnerability for census tracts in your community. These can be helpful in knowing what kinds of substances people are most likely to be recovering from in your community, where to marshal resources and efforts to support at-risk neighborhoods, and where to plan events that meet people where they are. A second set of data and maps project neighborhood-level scores for a community health index that measures the social determinants of health problems. This index is designed to help practitioners and local community groups better understand neighborhoods that could use extra support, resources, and investments to improve the health and well-being of individuals and families.

## What is a Recovery-Ready Community?

#### What is Recovery?

The Iowa Department of Health and Human Services and the Substance Abuse and Mental Health Services Administration (SAMHSA) use the following working definition:

"A process of change through which individuals improve their health and wellness, live a self-directed life, and strive to reach their full potential."

A second useful definition of recovery that has influenced the PSC approach to recovery community readiness was developed by Bill White:

"Recovery is the experience through which individuals, families, and communities impacted by severe alcohol and other drug (AOD) problems utilize internal and external resources to voluntarily resolve these problems, heal the wounds inflicted by AOD-related problems, actively manage their continued vulnerability to such problems, and develop a healthy, productive, and meaningful life."

Common to both definitions is that recovery is not a state or moment in life, but a process of moving toward better health in an actively managed and self-directed way. Recovery takes time and often involves not just the individual, but family and community. For this reason, the external resources noted in the White definition are what motivate our emphasis on recovery-ready communities. Resources outside of the individual, including housing, transportation, recreation, alcohol advertising, and schools, can lead to an early onset of recovery, longer recovery, and more stable recovery. One way these external resources contribute to recovery is through their impact on individual recovery capital. If we knew which resources were most helpful to long-run recovery, we could target towns and cities with large stocks of 'recovery resources' to grow Recovery Community Centers.

#### What is Recovery Readiness?

A recovery-ready community provides a comprehensive and supportive environment for individuals recovering from substance use disorders (SUD). This includes a continuum of care that spans prevention, treatment, and long-term recovery support. Key elements include accessible healthcare, peer support networks, educational and employment opportunities, harm reduction services, anti-stigma initiatives, and a sense of purpose. By fostering collaboration among community members, institutions, and policymakers, a recovery-ready community aims to create a nurturing ecosystem that promotes sustained recovery and overall well-being.

In lowa, a recovery-ready community supports multiple recovery pathways, meets the needs of its recovery population, is integrated and coordinated across the formal and informal recovery-oriented system of care, and has a vibrant recovery culture.

## What is a Recovery Community Organization?

Recovery organizations are groups or institutions that support individuals recovering from substance use disorders. While recovery organizations come in many forms, they share a common commitment to providing a range of services and resources to help people sustain their recovery, improve their health and well-being, and reintegrate into society. Most community-based recovery organizations will offer some form of peer support, either in the form of peer support specialists, recovery coaches, or mutual aid meetings, and a range of activities and services to grow community and connection among people in recovery. These organizations also offer a substance-free environment where all are welcome and people in recovery can receive guidance in daily living activities such as finding stable housing, a job, volunteer opportunities, recreation and social groups, and linkages to legal support, for example. A few of the most well-known recovery organizations include:

- **Recovery Houses:** These are safe, substance-free living environments that support people in recovery from substance use disorders. Most recovery houses provide a structured and supportive community where residents can focus on their recovery journey and live among other people in recovery. Oxford Houses are among the most well-known recovery residences.
- Recovery Community Centers: These centers are free, universal access physical spaces that offer a variety of services to support individuals in recovery. A typical recovery community center will host mutual aid meetings, maintain a network of local recovery coaches, engage in community advocacy for people in recovery, and coordinate life-skills training, social activities, employment assistance, housing assistance, and linkages to educational resources. They will also coordinate with first responders, parole officers, and emergency departments to support people with substance use disorders.
- **Recovery Cafes:** These community spaces bring people in recovery together, providing a space to socialize with other people in recovery, support one another, and engage in service. Cafés often provide free hot meals, beverages, and other basic needs to support people in recovery. They might also offer peer support and other activities in a welcoming, substance-free environment. The Recovery Café Network<sup>1</sup> is a good starting place to learn more.
- Recovery High Schools and Collegiate Recovery Programs: These educational institutions provide a supportive environment for students in recovery, helping them achieve academic success while maintaining their sobriety. They do this in much the same way as community centers and cafes, by offering peer support, community, and recovery-focused activities. Iowa currently has three collegiate recovery programs.

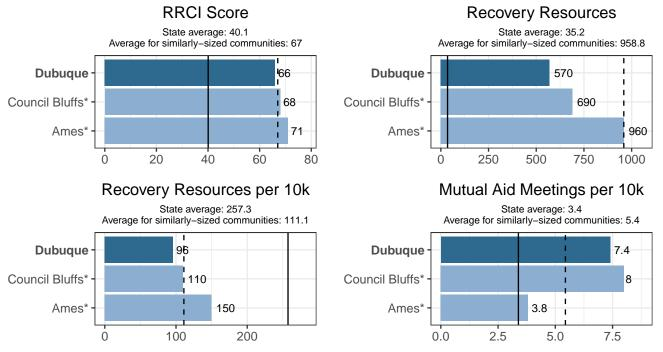
<sup>&</sup>lt;sup>1</sup>https://recoverycafenetwork.org/

## Is Your Community Recovery Ready?

We consulted scientific literature on substance use recovery and engaged key stakeholders, including people in recovery and individuals from around the country and in Iowa who work directly with recoverees. From these efforts, we identify 24 categories of community-based recovery resources and services. Collecting all of that data for each of Iowa's cities and towns yielded a total of nearly 40,000 community resources that support recovery. We mapped and analyzed these resources to identify a short list of 'Recovery Ready' communities across the state, culminating in the first-of-its-kind index: The Recovery Ready Community Index (RRCI).

The RRCI is comprised of three sub-indices: total number of resources, total resources per 10,000 population, and total mutual aid meetings per 10,000 population (the first two categories include all resources except mutual aid meetings). A community's score is calculated by its percentile rank among all lowa communities. For instance, the community with the most resources has a total resources percentile score of 99, while the one with the fewest has a score of 0. A community's overall recovery readiness score is the average of its percentile ranking across each of the three sub-indices. The Public Science Collaborative designed and created a public-facing, interactive dashboard<sup>2</sup> that allows people to for further explore the RRCI, compare recovery readiness scores, and evaluate communities.

Figure 1 below displays recovery resources in Dubuque compared to the two lowa cities most similar in population, Council Bluffs and Ames, as well as the state average and average for cities in a similar population group (50,000+).



\* The Iowa cities most comparable to Dubuque by population are Council Bluffs and Ames.

\*\* The solid vertical line represents the average for all 944 communities in Iowa and the dashed vertical line represents the average for Iowa communities with populations of 50,000+ people.



Dubuque ranks 7th of 11 on the RRCI in its size category (50,000+). In the same population group, Dubuque ranks 11th in total resources, 8th in resources per 10,000 people, and 3rd in mutual aid meetings per 10,000 people.

In addition to the RRCI, a community might also consider resource diversity. That is, whether Dubuque has a wide range of types of resources to support multiple pathways to recovery. On this measure, Dubuque has 19 types of non-meeting resources, compared to the average of 19.7 for cities with a population of 50,000+.

<sup>&</sup>lt;sup>2</sup>https://publicsciencecollaborative.shinyapps.io/RRCI/

## What Are the Resources in Your Community?

Overall, Dubuque has 49 mutual aid meetings and 504 non-meeting recovery resources non-meeting recovery resources. The tables below include data about the specific kinds of mutual aid meetings and other recovery resources available in your community. Appendices 2 and 3 have a full list of these resources. Following the tables, we have prepared maps that break up the data into categories of similar types of resources and show where resources are located in Dubuque. These maps can be used to help identify areas that already have plentiful recovery resources and those that have limited resources and may need additional support.

Meeting Type	Total Meeting Locations	Total Meetings
Alcoholics Anonymous	28	29
Narcotics Anonymous	8	12
Al-Anon	8	8

Table 1.	Types of	Mutual Aid	Mootings in	Dubuque
Table 1.	Types of	iviulual Alu	Meetings in	Dubuque

Table 2:	Types of F	Recovery	Resources	in Dubuque

Resource Type	Total Resources
Playground	83
Public Park	67
Childcare Provider	65
Place of Worship	52
Tennis Court	52
Baseball/Softball Diamond	38
Soccer Field	26
School	23
Other Sports Facilities	12
Outdoor Basketball Court	11
Drug Drop-off Site	10
Pickleball Court	9
Hospital	7
Peer Support Provider	6
SUD or Gambling Treatment Center	6
Football Field	5
MAT Site	5
Section 8 Housing	5
College or University	4
Shelter	4
Family Support Specialist	3
SUD Recovery Coach	3
Mental & Behavioral Health Center	2
Intimate Partner Violence Program	1
Library	1
Outdoor Volleyball Court	1
VA Hospital or Clinic	1
Workforce Development Office	1
YMCA	1

#### **SAMHSA Dimensions of Recovery Resources**

As defined by SAMHSA, recovery is "A process of change through which individuals improve their health and wellness, live self-directed lives, and strive to reach their full potential." Because recovery is holistic and can look different for everybody, the SAMHSA Dimensions of Recovery listed below help identify the different parts of life and the different resources that are useful in supporting recovery. The following maps identify resources in Dubuque that fit into each of those dimensions of recovery.

The SAMHSA Dimensions of Recovery include (Click here for more information<sup>3</sup>):

- **Community** (Peer Support–Specialists and Coaches, Recovery Organizations–Community and Collegiate, Mutual Aid Meetings, Libraries, Parks and Playgrounds, Lakes and Beaches, Trails, Sports Facilities)
- Health (Access Centers, Drug Drop Off Sites, Hospitals and Clinics, MAT Sites, Mental & Behavioral Health Centers, SUD and Gambling Treatment Centers, YMCA Gyms)
- Home (Childcare Providers, Recovery Housing, Section Eight Housing, Shelters, Intimate Partner Violence Programs)
- Purpose (Workforce Development Offices, Colleges and Universities, K-12 Schools, Places of Worship)

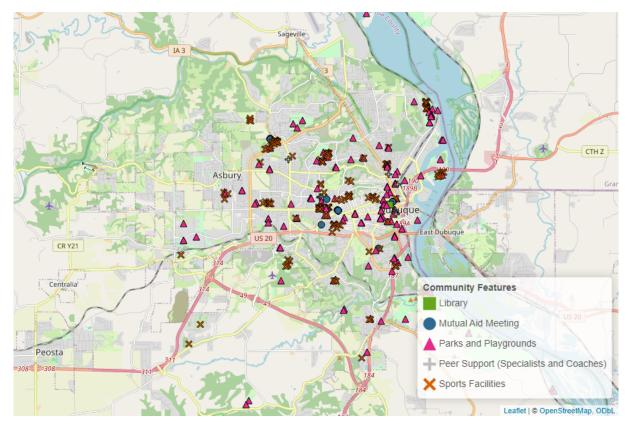


Figure 2: Community Resources in Dubuque

<sup>3</sup>https://www.samhsa.gov/find-help/recovery

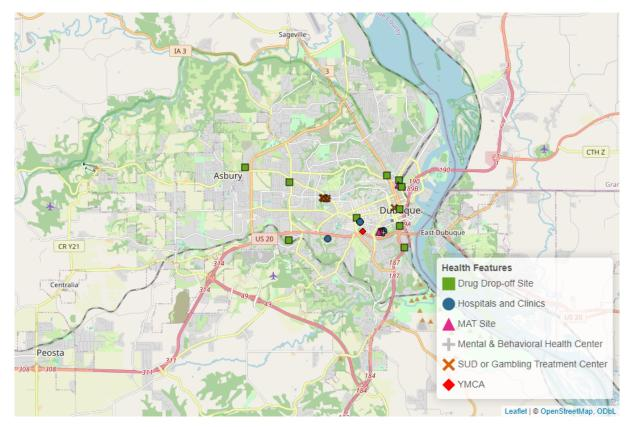


Figure 3: Health Resources in Dubuque

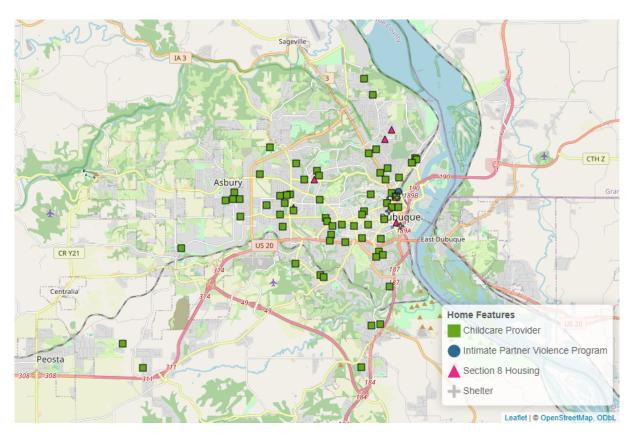


Figure 4: Home Resources in Dubuque

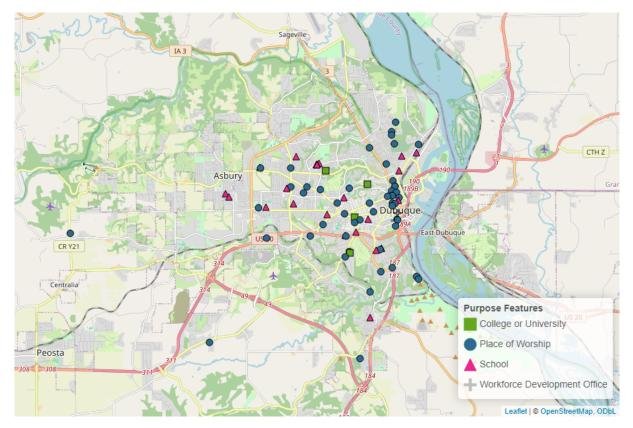


Figure 5: Purpose Resources in Dubuque

#### Social Determinants of Health Recovery Resources

The Social Determinants of Health is an established framework for thinking about the conditions of a person's life that contribute to their overall well-being. For example, a family that living in an area with limited resources supporting families and children (such as childcare providers and parks or playgrounds) may experience other struggles as a result, like increased transportation costs that place stressors on a family's finances. These maps can also be used in conjunction with the population data in the next section to help identify vulnerable populations and neighborhoods. Neighborhoods with health and substance use vulnerabilities may need greater access to specific supporting resources.

The SDOH categories include (Click here for more information<sup>4</sup>):

- Health Care Access and Quality (Access Centers, Drug Drop Off Sites, Hospitals and Clinics, MAT Sites, Mental & Behavioral Health Centers, SUD and Gambling Treatment Centers)
- Social and Community Context (Peer Support–Specialists and Coaches, Recovery Organizations– Community and Collegiate, Intimate Partner Violence Programs, Mutual Aid Meetings, Places of Worship)
- Neighborhood and Built Environment (Libraries, Parks and Playgrounds, YMCA Gyms, Lakes and Beaches, Trails, Sports Facilities)
- Education Access and Quality (Colleges and Universities, K-12 Schools)
- Economic Stability (Childcare Providers, Recovery Housing, Section Eight Housing, Shelters, Workforce Development Offices)

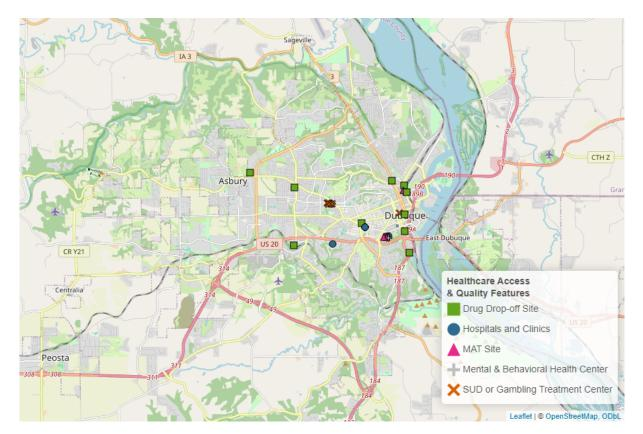


Figure 6: Heath Care Access and Quality Resources in Dubuque

<sup>&</sup>lt;sup>4</sup>https://health.gov/healthypeople/priority-areas/social-determinants-health

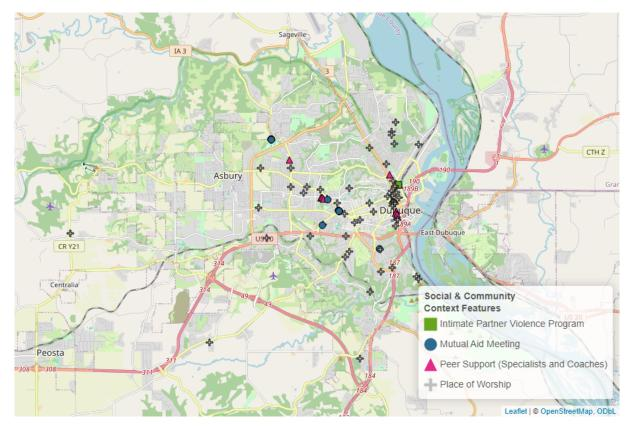


Figure 7: Social and Community Context Resources in Dubuque

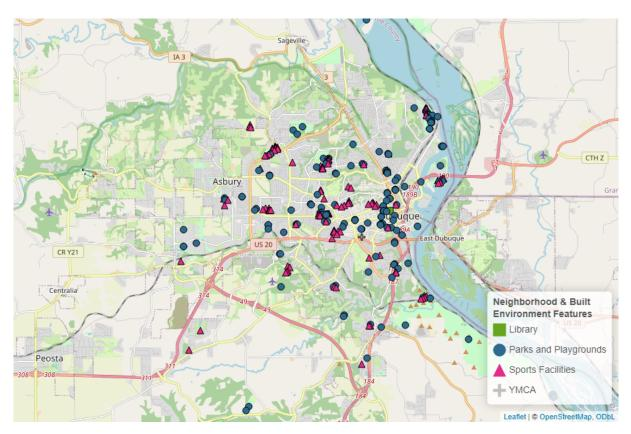


Figure 8: Neighborhood and Built Environment Resources in Dubuque

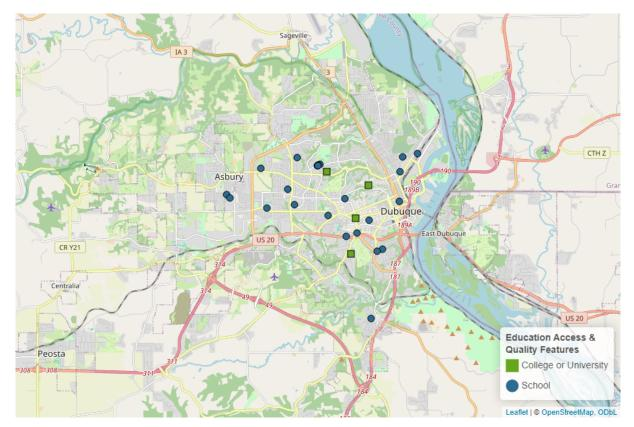


Figure 9: Education Access and Quality Resources in Dubuque

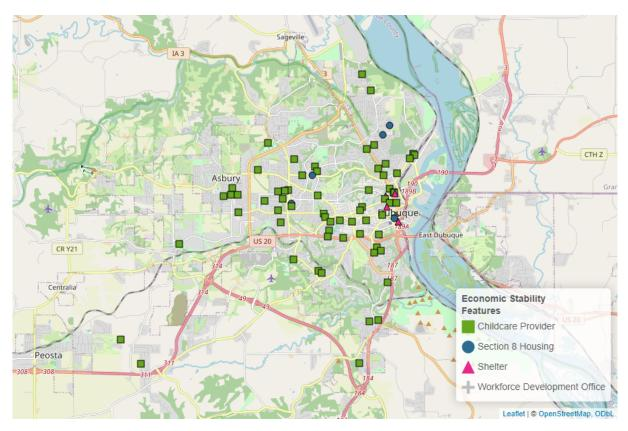


Figure 10: Economic Stability Resources in Dubuque

# Which Neighborhoods in Your Community Need Additional Health Resources and Support?

### Substance Use Vulnerability

The Public Science Collaborative has developed data resources to help community organizations, local governments, and public health practitioners resources more effectively target substance use prevention, treatment, and recovery interventions to the places in greatest need. Geographic 'hot spots' identify places where local residents are at exceptionally high risk for substance use disorder. We estimated statistical models using administrative data from the Treatment Episode Admissions Dataset (TEDS-A) and the National Survey of Drug Use and Health (NSDUH) to measure significant relationships between substances of misuse and socio-demographic characteristics known to affect health equity and substance use vulnerability. These maps use Census Bureau estimates of these same neighborhood characteristics, by census tract, to create indexes for each substance. Once mapped, these data help us to identify places with especially high concentrations of at-risk characteristics that need targeted resources to reduce health inequities. You can explore the maps interactively and learn more about the underlying models on PSC's dashboard for substance use vulnerability.<sup>5</sup>

Identification of towns and neighborhoods with exceptionally high (or low) risk of harmful use of a specific substance can guide public health outreach efforts and enable more targeted, substance-specific interventions based on known neighborhood risk factors. To assist in this work, the following pages include substance use vulnerability maps for overall substance use, opioids, methamphetamine, heroin, alcohol, cannabis, cocaine, and benzodiazepines.

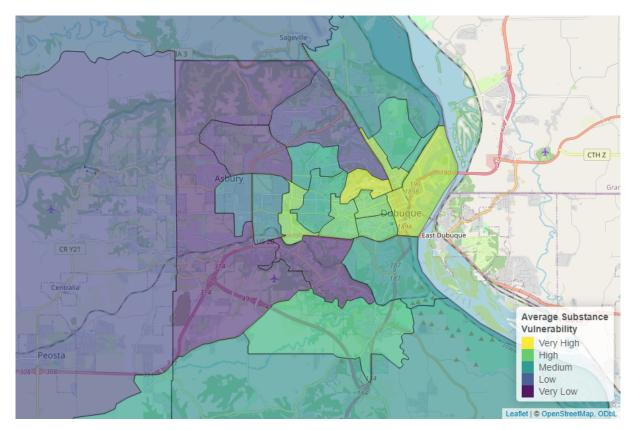


Figure 11: Overall Substance Use Vulnerability in Dubuque

Overall substance use vulnerability varies by neighborhood in Dubuque, but is generally about equal to other communities in Iowa. Due to neighborhood vulnerability, specific neighborhoods may benefit from a targeted approach rather than community-wide efforts. Community-wide vulnerability was highest for benzodiazepines, and a breakdown for each substance is shown in the figures below.

<sup>&</sup>lt;sup>5</sup>https://publicsciencecollaborative.shinyapps.io/substance\_use\_vulnerability/

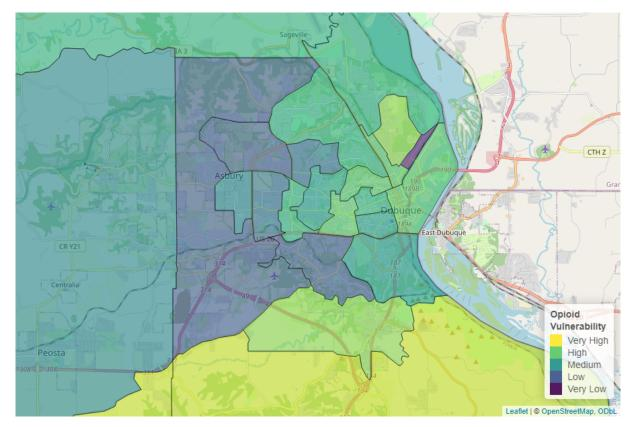


Figure 12: Opioid Vulnerability in Dubuque

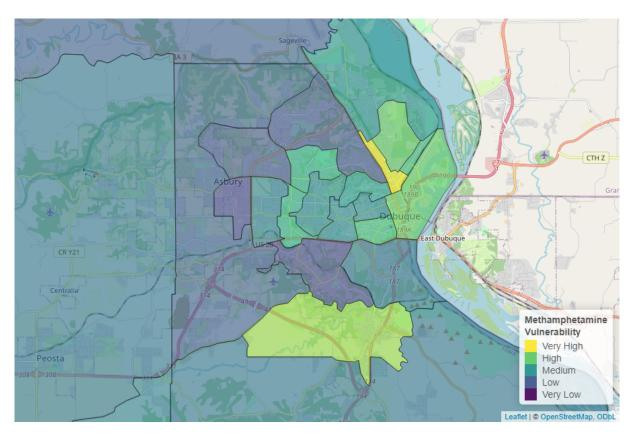


Figure 13: Methamphetamine Vulnerability in Dubuque

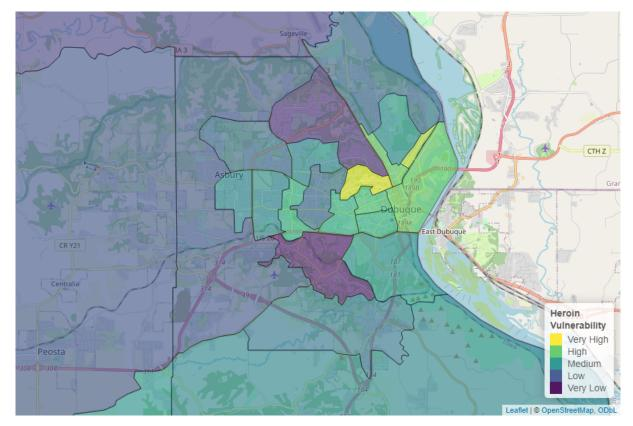


Figure 14: Heroin Vulnerability in Dubuque

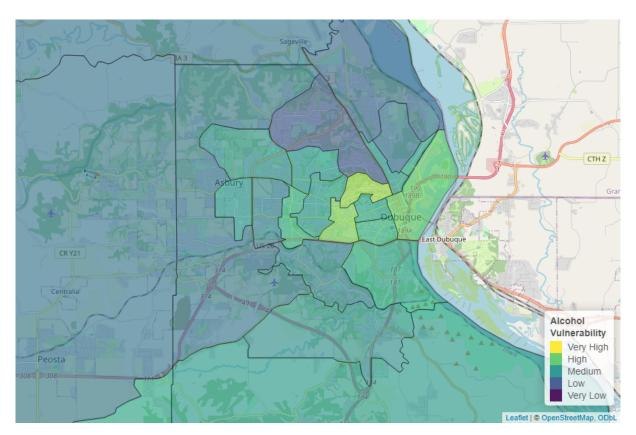


Figure 15: Alcohol Vulnerability in Dubuque

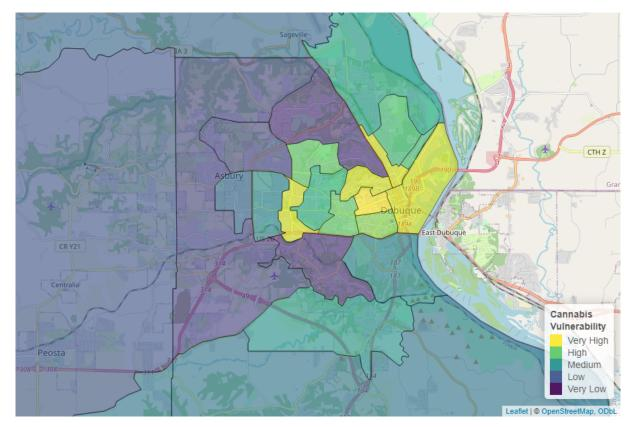


Figure 16: Cannabis Vulnerability in Dubuque

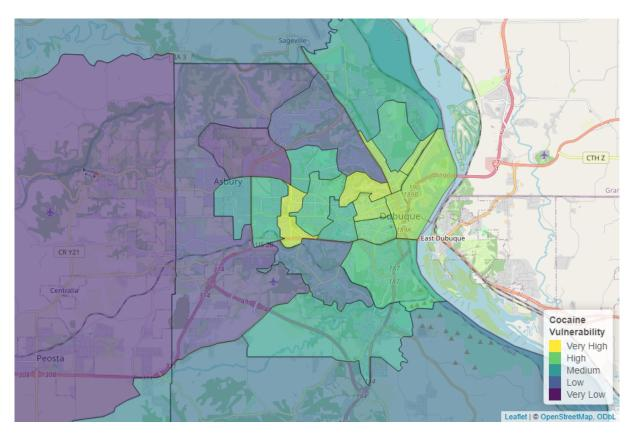


Figure 17: Cocaine Vulnerability in Dubuque

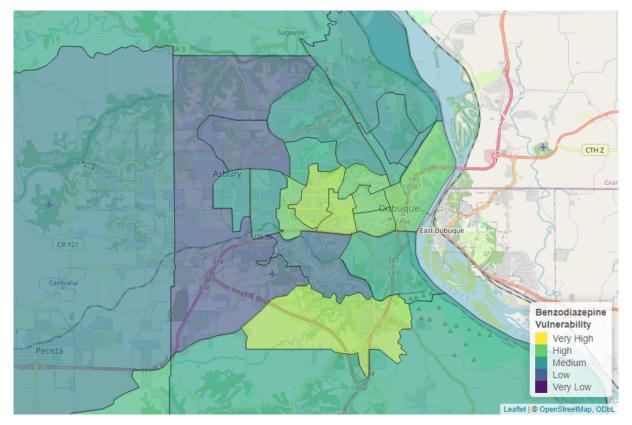


Figure 18: Benzodiazepine Vulnerability in Dubuque

#### **Social Determinants of Health**

In addition to the neighborhood vulnerability maps above, the Public Science Collaborative created a neighborhood map to understand health disparities in Dubuque that draws on well-established social determinants of health. By social determinants, we refer to social and environmental risks that can affect someone's overall health and wellbeing. For example, in places with high average levels of education and low unemployment rates, residents tend also to have better overall health (e.g. longer life span and more healthy years of living). In places where average incomes are low and the rates of single parenting are high, people often have worse health, including higher death rates due to overdose and fewer healthy days. Knowing something about where the social determinants of health support well-being and where their scarcity decreases well-being can help local community organizations and governments to target better investments to reduce health disparities between neighborhoods. You can interactively explore social determinants of health across the state and look at individual components on PSC's SDOH Dashboard.<sup>6</sup>

Our index of social determinants of health looks at overall health vulnerability, education, health insurance coverage, English proficiency, unemployment, and poverty. According to the social determinants we considered, unemployment is the biggest risk factor for poor health in Dubuque. Overall, health risks in Dubuque are about equal to the average for communities in Iowa.

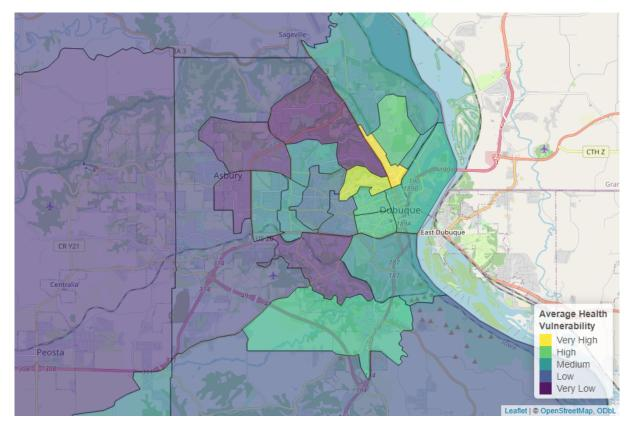


Figure 19: Overall Health Vulnerability in Dubuque

<sup>&</sup>lt;sup>6</sup>https://publicsciencecollaborative.shinyapps.io/sdoh/

## Appendix 1: Data Used in this Report

The data used in this report is a variety of recovery, community, and well-being resources that can be useful to individuals in recovery. To collect this data, we used various public resources, including government agencies and recovery websites. The data sources can be found in the table below. Our collection of data may not cover every single resource in lowa, but it represents the primarily publicly available data found through our research and following the advice of substance use experts and researchers. This data was acquired through several means, including simple downloads, manual data entry, computer reading of PDF files, scraping websites, and utilization of APIs. There are also several resource finder tools to help find a specific resource in an area, including the Recovery Resource Finder,<sup>7</sup> Well-Being Resource Finder,<sup>8</sup> and Physical Activity Resource Finder.<sup>9</sup>

Resource Type	Source
Beach	lowa DNR
Library	Institute of Museum and Library Services
Playground	OpenStreetMap
Public Park	OpenStreetMap
Trail	OpenStreetMap
Outdoor Basketball Court	OpenStreetMap
Football Field	OpenStreetMap
Soccer Field	OpenStreetMap
Baseball/Softball Diamond	OpenStreetMap
Tennis Court	OpenStreetMap
Pickleball Court	OpenStreetMap
Outdoor Volleyball Court	OpenStreetMap
Other Sports Facilities	OpenStreetMap
Family Support Specialist	Wellpoint Peer Support Inventory
Mutual Aid Meeting	Various Websites
Peer Support Provider	Wellpoint Peer Support Inventory
Recovery Organizations (Community and Collegiate)	Manual Addition
SUD Recovery Coach	Wellpoint Peer Support Inventory
Lake	Iowa DNR
Access Center	Manual Addition
Drug Drop-off Site	Iowa Geodata
Hospital	Iowa Medicaid Provider Search
MAT Site	SAMHSA
Mental & Behavioral Health Center	Iowa DHHS
Rural Health Clinic	Iowa Association of Rural Health Clinics
SUD or Gambling Treatment Center	Iowa DHHS
VA Hospital or Clinic	U.S. Department of Veterans Affairs
YMCA	Heartland YMCA Alliance
Childcare Provider	Iowa DHHS
Recovery Housing	Iowa DHHS
Section 8 Housing	U.S. Department of Housing and Urban Development
Shelter	Homeless Shelters Directory
Intimate Partner Violence Program	Iowa Coalition Against Domestic Violence
Workforce Development Office	Iowa Workforce Development
College or University	Wikipedia
School	Iowa Department of Education
Place of Worship	ExpertGPS.com
State Park	Iowa DNR

Table 3: Recovery Data Sources

<sup>&</sup>lt;sup>7</sup>http://public-science.org/recoveryresources

<sup>&</sup>lt;sup>8</sup>http://public-science.org/communityresources

<sup>&</sup>lt;sup>9</sup>http://public-science.org/physicalactivity

## Appendix 2: Mutual Aid Meetings Near Dubuque

Meeting Type	Group	Address	Weekly Meeting #
Alcoholics Anonymous	12 Steps Group	3342 John Wesley Dr, Dubuque, IA 52002, USA	1
Alcoholics Anonymous	1st 164 Pages Group	1646 Asbury Rd #7, Dubuque, IA 52001, USA	1
Alcoholics Anonymous	24 Hour Group	1166 Main St, Dubuque, IA 52001, USA	1
Alcoholics Anonymous	Attitude Adjustment Group	1166 Main St, Dubuque, IA 52001, USA	1
Alcoholics Anonymous	Day At A Time Group	1646 Asbury Rd #7, Dubuque, IA 52001, USA	2
Alcoholics Anonymous	Dubuque Beginners Group	1646 Asbury Rd #7, Dubuque, IA 52001, USA	1
Alcoholics Anonymous	Early Birds Grapevine Group	1646 Asbury Rd #7, Dubuque, IA 52001, USA	1
Alcoholics Anonymous	Family Afterwards B/B Study Gp	1240 Rush St, Dubuque, IA 52003, USA	1
Alcoholics Anonymous	Founders Group	1166 Main St, Dubuque, IA 52001, USA	1
Alcoholics Anonymous	Happy Hour Group	1646 Asbury Rd #7, Dubuque, IA 52001, USA	1
Alcoholics Anonymous	High Noon Group	1166 Main St, Dubuque, IA 52001, USA	1
Alcoholics Anonymous	Jaywalkers Group	2001 Asbury Rd, Dubuque, IA 52001, USA	1
Alcoholics Anonymous	Keyway Lodge Group	3342 John Wesley Dr, Dubuque, IA 52002, USA	1
Alcoholics Anonymous	Live & Let Live Group	1646 Asbury Rd #7, Dubuque, IA 52001, USA	1
Alcoholics Anonymous	Living Room Discussion Group	1646 Asbury Rd #7, Dubuque, IA 52001, USA	1
Alcoholics Anonymous	Living Sober Group	1646 Asbury Rd #7, Dubuque, IA 52001, USA	1
Alcoholics Anonymous	Messenger Group	1646 Asbury Rd #7, Dubuque, IA 52001, USA	1
Alcoholics Anonymous	Missing Link Group	1166 Main St, Dubuque, IA 52001, USA	1
Alcoholics Anonymous	Pass It On Group	1646 Asbury Rd #7, Dubuque, IA 52001, USA	1
Alcoholics Anonymous	Rule 62 Group	1646 Asbury Rd #7, Dubuque, IA 52001, USA	1
Alcoholics Anonymous	Saturday Night Special Group	1646 Asbury Rd #7, Dubuque, IA 52001, USA	1
Alcoholics Anonymous	Sober Sisters Group	1646 Asbury Rd #7, Dubuque, IA 52001, USA	1
Alcoholics Anonymous	Unity Step Group	1646 Asbury Rd #7, Dubuque, IA 52001, USA	1
Alcoholics Anonymous	Vision For Hope Group	1646 Asbury Rd #7, Dubuque, IA 52001, USA	1
Alcoholics Anonymous	Wednesday Morning 24 Hr. Group	1646 Asbury Rd #7, Dubuque, IA 52001, USA	1
Alcoholics Anonymous	Wednesday Night Womens Step Grp	1166 Main St, Dubuque, IA 52001, USA	1
Alcoholics Anonymous	Women's Big Book Study Group	1646 Asbury Rd #7, Dubuque, IA 52001, USA	1
Alcoholics Anonymous	Womens Discussion Group	1646 Asbury Rd #7, Dubuque, IA 52001, USA	1
Al-Anon	Beginners AFG	1670 Asbury Road, Dubuque, IA, 52001, USA	1
Al-Anon	Hope for Teens Alateen	3342 John Wesley Dr, Dubuque, IA, 52002, USA	1

#### Table 4: Mutual Aid Meetings in Dubuque

Al-Anon	Julien AFG	1670 Asbury Rd, Dubuque, IA, 52001, USA	1
Al-Anon	Missing Link AFG	3342 John Wesley Dr, Dubuque, IA, 52001, USA	1
Al-Anon	Monday Morning AFG	3342 John Wesley Dr, Dubuque, IA, 52002, USA	1
Al-Anon	Saturday Morning AFG	3342 John Wesley Dr, Dubuque, IA, 52001, USA	1
Al-Anon	Thursday Noon Rush AFG	1646 Asbury Road, Dubuque, IA, 52003, USA	1
Al-Anon	Westside AFG	1646 Asbury Rd, Dubuque, IA, 52001, USA	1
Narcotics Anonymous	Back to Basics	1166 Main St, Dubuque, IA 52001, USA	1
Narcotics Anonymous	It Works - How & Why	1166 Main St, Dubuque, IA 52001, USA	1
Narcotics Anonymous	Just For Today	1166 Main St, Dubuque, IA 52001, USA	5
Narcotics Anonymous	Keep It Real	1166 Main St, Dubuque, IA 52001, USA	1
Narcotics Anonymous	Miracles Happen	1166 Main St, Dubuque, IA 52001, USA	1
Narcotics Anonymous	Misfits with Attitude	1166 Main St, Dubuque, IA 52001, USA	1
Narcotics Anonymous	Monday Night Munchies	1195 Prysi St, Dubuque, IA 52001, USA	1
Narcotics Anonymous	Simple Not Easy	1166 Main St, Dubuque, IA 52001, USA	1

## Appendix 3: Resources Near Dubuque

Resource Type	Name	Address
Baseball/Softball Diamond	Comiskey Field	Dubuque, Dubuque County, Iowa, 52001, United States
Baseball/Softball Diamond	Dan Runkle Baseball Field	Dubuque, Dubuque County, Iowa, 52001, United States
Baseball/Softball Diamond	Field I	Dubuque, Dubuque County, Iowa, 52001, United States
Baseball/Softball Diamond	Field II	Dubuque, Dubuque County, Iowa, 52001, United States
Baseball/Softball Diamond	Field III	Dubuque, Dubuque County, Iowa, 52001, United States
Baseball/Softball Diamond	Petrakis Park	Dubuque, Dubuque County, Iowa, 52001, United States
Baseball/Softball Diamond	Softball Field	Dubuque, Dubuque County, Iowa, 52001, United States
Baseball/Softball Diamond	3 Baseball/Softball Diamonds	Dubuque County, Iowa, 52002, United States
Baseball/Softball Diamond	6 Baseball/Softball Diamonds	Dubuque County, Iowa, 52002, United States
Baseball/Softball Diamond	11 Baseball/Softball Diamonds	Dubuque, Dubuque County, Iowa, 52001, United States
Baseball/Softball Diamond	3 Baseball/Softball Diamonds	Dubuque, Dubuque County, Iowa, 52002, United States
Baseball/Softball Diamond	8 Baseball/Softball Diamonds	Dubuque, Dubuque County, Iowa, 52003, United States
Outdoor Basketball Court	1 Outdoor Basketball Court	Dubuque County, Iowa, 52003, United States
Outdoor Basketball Court	7 Outdoor Basketball Courts	Dubuque, Dubuque County, Iowa, 52001, United States
Outdoor Basketball Court	2 Outdoor Basketball Courts	Dubuque, Dubuque County, Iowa, 52002, United States
Outdoor Basketball Court	1 Outdoor Basketball Court	Dubuque, Dubuque County, Iowa, 52003, United States
Childcare Provider	ABC Learning Early Childhood Center	15 Nightengale LN, Dubuque, IA, 52003
Childcare Provider	Ameche Child Care LLC	1245 Loras BLVD, Dubuque, IA, 52001
Childcare Provider	Angie Gislain	180 Devon DR, Dubuque, IA, 52001
Childcare Provider	Aspire Home Daycare LLC	2347 Sunnyslope DR, Dubuque, IA, 52002
Childcare Provider	Burds Nest LLC	3113 Kaufmann AVE, Dubuque, IA, 52001
Childcare Provider	Carrie Cusack	17550 River Vista DR, Dubuque, IA, 52001
Childcare Provider	Catherine Boland	2605 Chaney RD, Dubuque, IA, 52001
Childcare Provider	DCY Creative Learning Center	35 N Booth ST, Dubuque, IA, 52001
Childcare Provider	DCY Early Learning Center	7788 Chavenelle Road, Dubuque, IA, 52002
Childcare Provider	DCY School-Age Program - Carver	2007 Radford Rd, Dubuque, IA, 52002
Childcare Provider	DCY School-Age Program - Eisenhower	3170 Spring Valley Rd, Dubuque, IA, 52001
Childcare Provider	DCY School-Age Program-Table Mound	100 Tower Dr, Dubuque, IA, 52003
Childcare Provider	Deanne Johll	2149 Graham CIR, Dubuque, IA, 52002
Childcare Provider	Dereka Williams	1095 Vernon ST, Dubuque, IA, 52001
Childcare Provider	Dubuque Childcare Center, LLC	3074 Cedar Crest CT, Dubuque, IA, 52003
Childcare Provider	Dubuque Dream Center	1600 White ST, Dubuque, IA, 52001
Childcare Provider	Dubuque Montessori School	2605 Pennsylvania Ave, Dubuque, IA, 52001
Childcare Provider	Early Learners CDC on Duggan	610 Duggan Dr, Dubuque, IA, 52003
Childcare Provider Childcare Provider	Gelicia White Groce M Brade	620 University AVE, Dubuque, IA, 52001
Childcare Provider Childcare Provider	Grace M Brade Grand View Child Development Center	2939 Elm Street, Dubuque, IA, 52001
Childcare Provider	Grand View Child Development Center	3342 John Wesley DR, Dubuque, IA, 52002 1805 Central Ave, Dubuque, IA, 52001
Childcare Provider	HACAP Head Start-Engine House HACAP Head Start-Marita Theisen	1584 White Street, Dubuque, IA, 52001
Childcare Provider	HACAP Head Start-Warta Theisen HACAP Head Start-Westside	
Childcare Provider	Heidi Kieffer	Suite B 4135 Pennsylvania Ave, Dubuque, IA, 52002 2522 Washington ST, Dubuque, IA, 52001
Childcare Provider	Hills & Dales Childcare	3505 Stoneman Rd, Dubuque, IA, 52001

Table 5: Recovery Resources in Dubuque

Childcare Provider Childcare Provider Childcare Provider

Childcare Provider

Childcare Provider

Childcare Provider

**Childcare Provider** 

**Childcare Provider** 

Childcare Provider

**Childcare Provider** 

Childcare Provider Childcare Provider

Childcare Provider Childcare Provider Childcare Provider Childcare Provider Childcare Provider Childcare Provider Childcare Provider Childcare Provider Childcare Provider Childcare Provider Childcare Provider Childcare Provider Childcare Provider Childcare Provider Childcare Provider

Childcare Provider Childcare Provider Childcare Provider Childcare Provider

College or University College or University College or University College or University

Drug Drop-off Site Drug Drop-off Site Drug Drop-off Site Drug Drop-off Site Drug Drop-off Site

Drug Drop-off Site Drug Drop-off Site Holy Ghost Early Childhood Jessica Meyer KCE Champions LLC @ Audubon Elementary KCE Champions LLC @ Bryant Elementary KCE Champions LLC @ Hoover Elementary KCE Champions LLC @ Irving Elementary KCE Champions LLC @ Kennedy Elementary KCE Champions LLC @ Lincoln Elementary KCE Champions LLC @ Marshall Elementary KCE Champions LLC @ Prescott Elementary Key West Early Childhood Center LIttle Leaps Learning Academy Laura Cole Laurie Ihm Lil Lee Tots Childcare Little Leaps Learning Academy Keywest Little Rascals Daycare and Preschool **Little Treasures** Lynn Goerdt MercyOne Dubuque Child Development Ctr and PS Meyer, Marc Mini Masterpieces Preschool Inc **Nicole Richey** Noah's Ark Child Development Center Our Lady of Guadalupe Early Childhood **Our Redeemer Lutheran Preschool** Patti Richey **Resurrection Early Childhood Richie Tykes LLC Romper Room Childcare Center** Romper Stompers Childcare Center Shenitha Leatherwood St Columbkille Early Childhood St. Joseph The Worker Early Childhood Tender Traditions Child Development Home **Tristen Edwards** Tsg Togetherstandingngrowing University of Dubuque Child Care Center Young-Uns Preschool & Child Care Center **Clarke University** Loras College University of Dubuque Wartburg Theological Seminary Dubuque County Sheriff's Office Hartig Drug Hartig Drug Hartig Drug Hartig Drug

Hy-Vee Pharmacy Hy-Vee Pharmacy #1 (1159) 2981 Central Ave, Dubuque, IA, 52001 4503 Camelot DR, Dubuque, IA, 52002 605 Lincoln AVE, Dubuque, IA, 52001 1280 Rush ST, Dubuque, IA, 52003 3259 Saint Anne DR, Dubuque, IA, 52001 2520 Pennsylvania AVE, Dubuque, IA, 52001 2135 Woodland DR, Dubuque, IA, 52002 555 Nevada ST, Dubuque, IA, 52001 1450 Rhomberg AVE, Dubuque, IA, 52001 1151 White ST, Dubuque, IA, 52001 10244 Key West Dr, Dubuque, IA, 52003 715 W Locust St, Dubuque, IA, 52001 30 Devon DR, Dubuque, IA, 52001 10888 Cedar Ridge CT, Peosta, IA, 52068 1233 Rhomberg AVE, Dubuque, IA, 52001 2155 Southpark CT, Dubuque, IA, 52003 1125 Rockdale Rd, Dubuque, IA, 52003 2035 Radford Rd, Dubuque, IA, 52002 17148 Pepper LN, Dubuque, IA, 52001 250 Mercy Dr, Dubuque, IA, 52001 1423 Rhomberg AVE, Dubuque, IA, 52001 1205 Cleveland Ave, Dubuque, IA, 52003 2553 Pearl ST, Dubuque, IA, 52001 1755 Delhi ST, Dubuque, IA, 52001 2005 Kane Street, Dubuque, IA, 52001 2145 John F Kennedy RD, Dubuque, IA, 52002 1930 Lagen ST, Dubuque, IA, 52002 4320 Asbury Road, Dubuque, IA, 52002 1756 Richie DR, Dubuque, IA, 52002 1275 Main ST, Dubuque, IA, 52001 2307 Central AVE, Dubuque, IA, 52001 1499 Bluff ST APT 1, Dubuque, IA, 52001 1220 Rush ST, Dubuque, IA, 52003 2105 St Joseph Street, Dubuque, IA, 52001 2545 Asbury RD, Dubuque, IA, 52001 10259 Cypress DR, Peosta, IA, 52068 2506 Broadway APT 4, Dubuque, IA, 52001 1001 McCormick St, Dubuque, IA, 52001 3375 Kennedy Circle, Dubuque, IA, 52002

Clarke University, Dubuque, IA, 52001 Loras College, Dubuque, IA, 52001 University of Dubuque, Dubuque, IA, 52001 Wartburg Theological Seminary, Dubuque, IA, 52003 770 Iowa Street, Dubuque, IA, 52004 127 Locust St, Dubuque, IA, 52001 1600 University Ave., Dubuque, IA, 52001 2225 Central Ave, Dubuque, IA, 52001 2255 John F Kennedy Road #16, Dubuque, IA, 52002 2395 NW Arterial, Dubuque, IA, 52002 3500 Dodge Street, Dubuque, IA, 52003

Drug Drop-off Site		
	Hy-Vee Pharmacy #3 (1162)	400 S. Locust, Dubuque, IA, 52003
Drug Drop-off Site	Infocus Pharmacy	1690 Elm Street, Dubuque, IA, 52001
Drug Drop-off Site	MercyOne Dubuque Elm Pharmacy	1920 Elm Street, Dubuque, IA, 52001
Family Support Specialist	Community Regional Center	1789 Elm St, Ste B, Dubuque, IA 52001
Family Support Specialist	Children Integrated Health Home	2489 Hillcrest Rd, Dubuque, IA 52001
Family Support Specialist	Program Center/Main Ofice	W 6th St, Dubuque, IA 52001
Football Field	Burrows Field	Dubuque, Dubuque County, Iowa, 52001,
		United States
Football Field	Chalmers Field	Dubuque, Dubuque County, Iowa, 52001,
		United States
		• • • • • • • • • • • • • • • • • • • •
Football Field	Dalzell Field	Dubuque, Dubuque County, Iowa, 52001,
		United States
Football Field	2 Football Fields	Dubuque, Dubuque County, Iowa, 52001,
		United States
Hospital	Finley Hospital	Neonatal Unit, 350 N Grandview Avenue
· · F · ·		Dubuque, la 52001
Hoopital	Finlow Hoonital	Phys Rehab Unit, 350 N Grandview Avenue
Hospital	Finley Hospital	
		Dubuque, la 52001
Hospital	Finley Hospital	Psychiatric Unit, 350 North Grandview Avenue
		Dubuque, la 52001
Hospital	Finley Hospital	The Finley Hospital, 350 North Grandview
		Avenue Dubuque, la 52001
Hospital	Mercyone Dubuque Medical Center	Mercy Medical Center-Dubuque, 250 Mercy
Hoopital	Moreyone Dabaque Medical Conter	Drive , Dubuque, la 52001
Heenitel	Marayana Dubugua Madigal Cantar	Neonatal Unit, 250 Mercy Drive , Dubuque, la
Hospital	Mercyone Dubuque Medical Center	
		52001
Hospital	Mercyone Dubuque Medical Center	Rehabilitation, 250 Mercy Drive , Dubuque, la
		52001
Intimate Partner Violence	Monsoon Asians & Pacific Islanders in	c/o Riverview Center, 1789 Elm Street, ,
Program	Solidarity -Main Office -Dubuque Office	Dubuque, IA 52001 , US
Library	Carnegie-Stout Public Library	360 W 11th St, Dubuque, IA,
MAT Site	Amber Nicole Kemp, NP	1000 Langworthy Street, Dubuque, IA 52001
MAT Site	Dr. Adib Kassas, M.D.	Professional Arts Plaza- Psych. Dept MAC, 200
		Mercy Drive, Suite 201, Dubuque, IA 52001
MAT Site	Dr. Cynthia Woods, MD	Crescent Community Health Center, 1789 Elm
		Street, Dubuque, IA 52001
MAT Site	Heather Kruse	1690 Elm St, Suite 300, Dubuque, IA 52001
MAT Site	Shay Elizabeth Lehman	1690 Elm St, STE 300, Dubuque, IA 52001
Mental & Behavioral Health	Hillcrest Family Services	200 Mercy Drive, Dubuque, IA
Center		200 morey Brive, Babaque, int
-	Lillenset Femily Comvises	
Mental & Behavioral Health		2005 Ashum Dd Dubugus IA
	Hillcrest Family Services	2005 Asbury Rd., Dubuque, IA
Center		
Center Other Sports Facilities	Dbq Skate park	2005 Asbury Rd., Dubuque, IA Dubuque, Dubuque County, Iowa, 52001,
		Dubuque, Dubuque County, Iowa, 52001, United States
		Dubuque, Dubuque County, Iowa, 52001, United States
Other Sports Facilities	Dbq Skate park	Dubuque, Dubuque County, Iowa, 52001, United States Dubuque, Dubuque County, Iowa, 52001,
Other Sports Facilities Other Sports Facilities	Dbq Skate park Dirt Bike Park	Dubuque, Dubuque County, Iowa, 52001, United States Dubuque, Dubuque County, Iowa, 52001, United States
Other Sports Facilities	Dbq Skate park	Dubuque, Dubuque County, Iowa, 52001, United States Dubuque, Dubuque County, Iowa, 52001, United States Dubuque, Dubuque County, Iowa, 52001,
Other Sports Facilities Other Sports Facilities Other Sports Facilities	Dbq Skate park Dirt Bike Park North Athletic Field	Dubuque, Dubuque County, Iowa, 52001, United States Dubuque, Dubuque County, Iowa, 52001, United States Dubuque, Dubuque County, Iowa, 52001, United States
Other Sports Facilities Other Sports Facilities Other Sports Facilities Other Sports Facilities	Dbq Skate park Dirt Bike Park North Athletic Field 1 Other Sports Facility	Dubuque, Dubuque County, Iowa, 52001, United States Dubuque, Dubuque County, Iowa, 52001, United States Dubuque, Dubuque County, Iowa, 52001, United States Dubuque County, Iowa, 52002, United States
Other Sports Facilities Other Sports Facilities Other Sports Facilities	Dbq Skate park Dirt Bike Park North Athletic Field	Dubuque, Dubuque County, Iowa, 52001, United States Dubuque, Dubuque County, Iowa, 52001, United States Dubuque, Dubuque County, Iowa, 52001, United States Dubuque County, Iowa, 52002, United States Dubuque, Dubuque County, Iowa, 52001,
Other Sports Facilities Other Sports Facilities Other Sports Facilities Other Sports Facilities Other Sports Facilities	Dbq Skate park Dirt Bike Park North Athletic Field 1 Other Sports Facility 8 Other Sports Facilities	Dubuque, Dubuque County, Iowa, 52001, United States Dubuque, Dubuque County, Iowa, 52001, United States Dubuque, Dubuque County, Iowa, 52001, United States Dubuque County, Iowa, 52002, United States
Other Sports Facilities Other Sports Facilities Other Sports Facilities Other Sports Facilities	Dbq Skate park Dirt Bike Park North Athletic Field 1 Other Sports Facility	Dubuque, Dubuque County, Iowa, 52001, United States Dubuque, Dubuque County, Iowa, 52001, United States Dubuque, Dubuque County, Iowa, 52001, United States Dubuque County, Iowa, 52002, United States Dubuque, Dubuque County, Iowa, 52001,
Other Sports Facilities Other Sports Facilities Other Sports Facilities Other Sports Facilities Other Sports Facilities	Dbq Skate park Dirt Bike Park North Athletic Field 1 Other Sports Facility 8 Other Sports Facilities	Dubuque, Dubuque County, Iowa, 52001, United States Dubuque, Dubuque County, Iowa, 52001, United States Dubuque, Dubuque County, Iowa, 52001, United States Dubuque County, Iowa, 52002, United States Dubuque, Dubuque County, Iowa, 52001, United States
Other Sports Facilities Other Sports Facilities Other Sports Facilities Other Sports Facilities Other Sports Facilities Public Park Public Park	Dbq Skate park Dirt Bike Park North Athletic Field 1 Other Sports Facility 8 Other Sports Facilities A.Y. McDonald Park Allison-Henderson Park	Dubuque, Dubuque County, Iowa, 52001, United States Dubuque, Dubuque County, Iowa, 52001, United States Dubuque, Dubuque County, Iowa, 52001, United States Dubuque County, Iowa, 52002, United States Dubuque, Dubuque County, Iowa, 52001, United States No Address in Data No Address in Data
Other Sports Facilities Other Sports Facilities Other Sports Facilities Other Sports Facilities Other Sports Facilities Public Park Public Park Public Park	Dbq Skate park Dirt Bike Park North Athletic Field 1 Other Sports Facility 8 Other Sports Facilities A.Y. McDonald Park Allison-Henderson Park Avon Park	Dubuque, Dubuque County, Iowa, 52001, United States Dubuque, Dubuque County, Iowa, 52001, United States Dubuque, Dubuque County, Iowa, 52001, United States Dubuque County, Iowa, 52002, United States Dubuque, Dubuque County, Iowa, 52001, United States No Address in Data No Address in Data No Address in Data
Other Sports Facilities Other Sports Facilities Other Sports Facilities Other Sports Facilities Other Sports Facilities Public Park Public Park Public Park Public Park Public Park	Dbq Skate park Dirt Bike Park North Athletic Field 1 Other Sports Facility 8 Other Sports Facilities A.Y. McDonald Park Allison-Henderson Park Avon Park Bee Branch Creek Greenway	Dubuque, Dubuque County, Iowa, 52001, United States Dubuque, Dubuque County, Iowa, 52001, United States Dubuque, Dubuque County, Iowa, 52001, United States Dubuque County, Iowa, 52002, United States Dubuque, Dubuque County, Iowa, 52001, United States No Address in Data No Address in Data No Address in Data 509 Lincoln Avenue, Dubuque, IA 52001
Other Sports Facilities Other Sports Facilities Other Sports Facilities Other Sports Facilities Other Sports Facilities Public Park Public Park Public Park Public Park Public Park Public Park	Dbq Skate park Dirt Bike Park North Athletic Field 1 Other Sports Facility 8 Other Sports Facilities A.Y. McDonald Park Allison-Henderson Park Avon Park Bee Branch Creek Greenway Bee Branch Watershed	Dubuque, Dubuque County, Iowa, 52001, United States Dubuque, Dubuque County, Iowa, 52001, United States Dubuque, Dubuque County, Iowa, 52001, United States Dubuque County, Iowa, 52002, United States Dubuque, Dubuque County, Iowa, 52001, United States No Address in Data No Address in Data No Address in Data 509 Lincoln Avenue, Dubuque, IA 52001 No Address in Data
Other Sports Facilities Other Sports Facilities Other Sports Facilities Other Sports Facilities Other Sports Facilities Public Park Public Park Public Park Public Park Public Park Public Park Public Park Public Park Public Park	Dbq Skate park Dirt Bike Park North Athletic Field 1 Other Sports Facility 8 Other Sports Facilities A.Y. McDonald Park Allison-Henderson Park Avon Park Bee Branch Creek Greenway Bee Branch Watershed Bergfeld Recreation Area	Dubuque, Dubuque County, Iowa, 52001, United States Dubuque, Dubuque County, Iowa, 52001, United States Dubuque, Dubuque County, Iowa, 52001, United States Dubuque County, Iowa, 52002, United States Dubuque, Dubuque County, Iowa, 52001, United States No Address in Data No Address in Data S09 Lincoln Avenue, Dubuque, IA 52001 No Address in Data No Address in Data No Address in Data
Other Sports Facilities Other Sports Facilities Other Sports Facilities Other Sports Facilities Other Sports Facilities Public Park Public Park	Dbq Skate park Dirt Bike Park North Athletic Field 1 Other Sports Facility 8 Other Sports Facilities A.Y. McDonald Park Allison-Henderson Park Avon Park Bee Branch Creek Greenway Bee Branch Watershed Bergfeld Recreation Area Bluff Side Park	Dubuque, Dubuque County, Iowa, 52001, United States Dubuque, Dubuque County, Iowa, 52001, United States Dubuque, Dubuque County, Iowa, 52001, United States Dubuque County, Iowa, 52002, United States Dubuque, Dubuque County, Iowa, 52001, United States No Address in Data No Address in Data S09 Lincoln Avenue, Dubuque, IA 52001 No Address in Data No Address in Data
Other Sports Facilities Other Sports Facilities Other Sports Facilities Other Sports Facilities Other Sports Facilities Public Park Public Park	Dbq Skate park Dirt Bike Park North Athletic Field 1 Other Sports Facility 8 Other Sports Facilities A.Y. McDonald Park Allison-Henderson Park Avon Park Bee Branch Creek Greenway Bee Branch Watershed Bergfeld Recreation Area Bluff Side Park Burden Park	Dubuque, Dubuque County, Iowa, 52001, United States Dubuque, Dubuque County, Iowa, 52001, United States Dubuque, Dubuque County, Iowa, 52001, United States Dubuque County, Iowa, 52002, United States Dubuque, Dubuque County, Iowa, 52001, United States No Address in Data No Address in Data S09 Lincoln Avenue, Dubuque, IA 52001 No Address in Data No Address in Data
Other Sports Facilities Other Sports Facilities Other Sports Facilities Other Sports Facilities Other Sports Facilities Public Park Public Park	Dbq Skate park Dirt Bike Park North Athletic Field 1 Other Sports Facility 8 Other Sports Facilities A.Y. McDonald Park Allison-Henderson Park Avon Park Bee Branch Creek Greenway Bee Branch Watershed Bergfeld Recreation Area Bluff Side Park	Dubuque, Dubuque County, Iowa, 52001, United States Dubuque, Dubuque County, Iowa, 52001, United States Dubuque, Dubuque County, Iowa, 52001, United States Dubuque County, Iowa, 52002, United States Dubuque, Dubuque County, Iowa, 52001, United States No Address in Data No Address in Data S09 Lincoln Avenue, Dubuque, IA 52001 No Address in Data No Address in Data
Other Sports Facilities Other Sports Facilities Other Sports Facilities Other Sports Facilities Other Sports Facilities Public Park Public Park	Dbq Skate park Dirt Bike Park North Athletic Field 1 Other Sports Facility 8 Other Sports Facilities A.Y. McDonald Park Allison-Henderson Park Avon Park Bee Branch Creek Greenway Bee Branch Watershed Bergfeld Recreation Area Bluff Side Park Burden Park	Dubuque, Dubuque County, Iowa, 52001, United States Dubuque, Dubuque County, Iowa, 52001, United States Dubuque, Dubuque County, Iowa, 52001, United States Dubuque County, Iowa, 52002, United States Dubuque, Dubuque County, Iowa, 52001, United States No Address in Data No Address in Data S09 Lincoln Avenue, Dubuque, IA 52001 No Address in Data No Address in Data
Other Sports Facilities Other Sports Facilities Other Sports Facilities Other Sports Facilities Other Sports Facilities Public Park Public Park	Dbq Skate park Dirt Bike Park North Athletic Field 1 Other Sports Facility 8 Other Sports Facilities A.Y. McDonald Park Allison-Henderson Park Avon Park Bee Branch Creek Greenway Bee Branch Watershed Bergfeld Recreation Area Bluff Side Park Burden Park Cancer Survivor Park	Dubuque, Dubuque County, Iowa, 52001, United States Dubuque, Dubuque County, Iowa, 52001, United States Dubuque, Dubuque County, Iowa, 52001, United States Dubuque County, Iowa, 52002, United States Dubuque, Dubuque County, Iowa, 52001, United States No Address in Data No Address in Data So9 Lincoln Avenue, Dubuque, IA 52001 No Address in Data No Address in Data
Other Sports Facilities Other Sports Facilities Other Sports Facilities Other Sports Facilities Other Sports Facilities Public Park Public Park	Dbq Skate park Dirt Bike Park North Athletic Field 1 Other Sports Facility 8 Other Sports Facilities A.Y. McDonald Park Allison-Henderson Park Avon Park Bee Branch Creek Greenway Bee Branch Creek Greenway Bee Branch Watershed Bergfeld Recreation Area Bluff Side Park Burden Park Cancer Survivor Park Cathedral Square	Dubuque, Dubuque County, Iowa, 52001, United States Dubuque, Dubuque County, Iowa, 52001, United States Dubuque, Dubuque County, Iowa, 52001, United States Dubuque County, Iowa, 52002, United States Dubuque, Dubuque County, Iowa, 52001, United States No Address in Data No Address in Data So9 Lincoln Avenue, Dubuque, IA 52001 No Address in Data No Address in Data

Public Park	Cottingham & Butler Park	No Address in Data
Public Park	Creek Wood Park	No Address in Data
Public Park	Deere Dike Park	No Address in Data
Public Park	E B Lyons Prairie and Woodland	No Address in Data
	Preserve	
Public Park	Eagle Point Park	2601 Shiras Avenue, Dubuque, IA 52001
Public Park	Eagle Valley Park	No Address in Data
Public Park	Eleventh Street Elevator Landing	No Address in Data
Public Park	Elmwood Green Park	No Address in Data
Public Park	FDR Park	No Address in Data
Public Park	Falk Park	No Address in Data
Public Park	Fenelon Place Elevator	No Address in Data
Public Park	Flat Iron Park	No Address in Data
	Flora Park	No Address in Data
Public Park		No Address in Data
Public Park	Gay Park	
Public Park	Gerald McAleece Park & Recreation	No Address in Data
	Complex	
Public Park	Grant Park	No Address in Data
Public Park	Harvest View Park	No Address in Data
Public Park	Hillcrest Park	2825 Hillcrest Road, Dubuque, IA 52001
Public Park	Hilltop Park	No Address in Data
Public Park	Jackson Park	1500 Main Street, Dubuque, IA 52001
Public Park	Jefferson Park	No Address in Data
Public Park	Key West Community Park	No Address in Data
Public Park	Lock and Dam 11 Park	No Address in Data
Public Park	Louis Murphy Park	No Address in Data
Public Park	Madison Park	No Address in Data
Public Park	Marshall Park & Dubuque Arboretum	No Address in Data
Public Park	Massey Marina Park	No Address in Data
	Massey Marina Fark Maus Park	No Address in Data
Public Park	Maus Faik Miller Riverview Park	
Public Park		No Address in Data
Public Park	Mines of Spain - Riprow Valley	No Address in Data
Public Park	Mines of Spain State Recreation Area	No Address in Data
Public Park	Mississippi Riverwalk	No Address in Data
Public Park	North Quad	No Address in Data
Public Park	Orange Park	No Address in Data
Public Park	Pinard Park	No Address in Data
Public Park	Riley Park	No Address in Data
Public Park	Rocco Buda Jr. Park	No Address in Data
Public Park	Rockdale - Grandview Entry	No Address in Data
Public Park	Sister City International Park	1600 Kerper Boulevard, Dubuque, IA 52001
Public Park	Softball Complex	No Address in Data
Public Park	Southern Park	No Address in Data
Public Park	Swiss Valley Nature Preserve	No Address in Data
Public Park	Swiss Valley Park	No Address in Data
Public Park	Teddy Bear Park	No Address in Data
Public Park	Union Camp Park	No Address in Data
Public Park	Usha Park	No Address in Data
Public Park	Valentine Park	No Address in Data
Public Park	Valley High Park	No Address in Data
Public Park	Veterans Memorial Park	No Address in Data
Public Park	Wallace Common	No Address in Data
	-	
Public Park	Waller-Cooper Park	No Address in Data
Public Park	Washington Park	700 Locust Street, Dubuque, IA 52001
Public Park	Welu Park	No Address in Data
Public Park	Westbrook Park	No Address in Data
Peer Support Provider	Partners in Change/Community in	220 W 7th St, Ste 101, Dubuque, IA 52001
	Change	
Peer Support Provider	A New Day Walk In Behavioral Health	2505 Wilbricht Ln, Dubuque, IA 52001
	Center	
Peer Support Provider	Adult Integrated Health Home	2489 Hillcrest Rd, Dubuque, IA 52001
Peer Support Provider	Assertive Community Treatment	2005 Asbury Rd, Dubuque, IA 52001
Peer Support Provider	Wellness Center	2445 Hillcrest Rd, Dubuque, IA 52001
		· · ·

Peer Support Provider Pickleball Court

Place of Worship Place of Worship

Place of Worship Place of Worship Playground Playground Playground Playground Playground Playground Playground Playground Playground

#### Program Center/Main Ofice 9 Pickleball Courts

Centralia Church Christ the King Chapel Church of the Nazarene Dubuque Assembly of God Church **Dubuque Friends Worship Group Dubuque Rescue Mission** Faith United Methodist Church Fellowship of Dubuque First Baptist Church First Congregational Church First Presbyterian Church Grandview Avenue Church Grandview Heights Baptist Church Holv Ghost Catholic Church Holy Trinity Catholic Church Holy Trinity Lutheran Church Immanuel Congregational Church Mount Carmel Convent Nativity Catholic Church Our Redeemer Lutheran Church **Reeds Chapel Ressurrection Catholic Church** Rock of Ages Chapel **Rockdale Church** Sacred Heart Catholic Church Sacred Heart Chapel Saint Anthonys Catholic Church Saint Catherines Catholic Church Saint Columbkilles Catholic Church Saint Francis Convent Saint Johns Episcopal Church Saint Johns Lutheran Church Saint Joseph Church Saint Joseph the Worker Church Saint Lukes United Methodist Church Saint Marys Catholic Church Saint Matthew Lutheran Church Saint Patricks Catholic Church Saint Paul Lutheran Church Saint Peter Lutheran Church Saint Raphaels Cathedral Saint Rose Priory Saint Thomas of Canterbury Church Salvation Army Church Summit Congregational Church Temple Beth El The Church of Jesus Christ of Latter-Day Saints Third Presbyterian Church **United Community Ministries** Westminster Presbyterian Church Word of Life Church **Blue Playground** Children's Play Area Courtney M Davis Memorial Park Harvest View Playground McDonald's PlayPlace

W 6th St, Dubuque, IA 52001 Dubuque, Dubuque County, Iowa, 52001, United States No Address in Data No Address in Data

Yellow playground

dbq soccer complex playground

Playground SUD Recovery Coach SUD Recovery Coach SUD Recovery Coach School Section 8 Housing Shelter Shelter Shelter Shelter Soccer Field Soccer Field Soccer Field Soccer Field SUD or Gambling Treatment Center Tennis Court Tennis Court Tennis Court **Tennis Court** 

#### 75 Playgrounds 1 SUD Recovery Coach Recovery Support Services Sober Living House

Audubon Elementary School Bryant Elementary School **Carver Elementary School Dubuque Senior High School Eisenhower Elementary School** Eleanor Roosevelt Middle School George Washington Middle School Hempstead High School Hoover Elementary School Irving Elementary School John Kennedy Elementary School Lincoln Elementary School Marshall Elementary School Prescott Elementary School Table Mound Elementary School Thomas Jefferson Middle School Holy Family System - Dubuque Mazzuchelli Catholic Middle School Our Lady of Guadalupe Resurrection Elementary St Columbkille School St Joseph The Worker School Wahlert Catholic High School Alverno Apartments **Ecumenical Tower** Hillcrest Apartments Sheridan Village St.mary's Apartments **Dubuque Rescue Mission** Hope House Catholic Worker Maria House Teresa Shelter **Oven Field** 21 Soccer Fields **3 Soccer Fields** 

1 Soccer Field

Area Substance Abuse Council, Inc.hentHillcrest Community Mental HealthhentHillcrest Community Mental HealthhentTurning Point Treatment Center1 Tennis Court41 Tennis Courts6 Tennis Courts4 Tennis Courts

No Address in Data 799 Main St, Ste 110, Dubuque, IA 52001 2216 White St, Dubuque, IA 52001 3335 Sunset Park Cir, Dubuque, IA 52002 605 Lincoln Ave, Dubuque, IA, 52001 1280 Rush St, Dubuque, IA, 52003 2007 Radford Road, Dubuque, IA, 52002 1800 Clarke Dr, Dubuque, IA, 52001 3170 Spring Valley Rd, Dubuque, IA, 52001 2001 Radford Rd, Dubuque, IA, 52002 51 N Grandview Ave, Dubuque, IA, 52001 3715 Pennsylvania Ave, Dubuque, IA, 52002 3259 St Anne Dr, Dubuque, IA, 52001 2520 Pennsylvania Ave, Dubuque, IA, 52001 2135 Woodland, Dubuque, IA, 52002 555 Nevada Street, Dubuque, IA, 52001 1450 Rhomberg Ave. Dubugue. IA. 52001 1151 White St, Dubuque, IA, 52001 100 Tower Dr, Dubuque, IA, 52003 1105 Althauser Ave, Dubuque, IA, 52001 2005 Kane St, Dubuque, IA, 52001 2005 Kane Street, Dubuque, IA, 52001 2005 Kane Street, Dubuque, IA, 52001 4320 Asbury Rd, Dubuque, IA, 52002 1198 Rush St, Dubuque, IA, 52003 2105 St Joseph St, Dubuque, IA, 52001 2005 Kane St, Dubuque, IA, 50315 3525 Windsor Ave, Dubuque, IA, 52001 250 W 6th St, Dubuque, IA, 52001 3290 Hillcrest Rd, Dubuque, IA, 52001 701 Hogrefe Ave, Dubuque, IA, 52001 2955 Kaufmann Ave, Dubuque, IA, 52001 398 Main Street, Dubuque, IA, 52004 1592 Locust St, Dubuque, IA, 52001 1561 Jackson Street, Dubuque, IA, 52001 1111 Bluff Street, Dubugue, IA, 52001 Dubuque, Dubuque County, Iowa, 52001, United States Dubuque, Dubuque County, Iowa, 52001, United States Dubuque, Dubuque County, Iowa, 52002, United States Dubuque, Dubuque County, Iowa, 52003, United States 909 West Main St., Dubuque, IA, 52001, United States 2005 Asbury Road, Dubuque, IA, 52001, United States 2435 Hillcrest Road, Dubuque, IA, 52001, United States 2445 Hillcrest Road, Dubuque, IA, 52001, United States 2505 Wilbricht Lane, Dubuque, IA, 52001, United States 250 Mercy Drive, Dubuque, IA, 52001, United States Dubuque County, Iowa, 52003, United States Dubuque, Dubuque County, Iowa, 52001, United States Dubuque, Dubuque County, Iowa, 52002, United States Dubuque, Dubuque County, Iowa, 52003,

United States

VA Hospital or Clinic Outdoor Volleyball Court	Dubuque VA Clinic 1 Outdoor Volleyball Court	2600 Dodge St, Ste A1, Dubuque, IA 52003 Dubuque, Dubuque County, Iowa, 52001, United States
Workforce Development Office	IowaWORKS Dubuque	680 Main St, Fl 2, Dubuque, IA 52001
YMCA	Dubuque Community YMCA	1657 Dodge St, Dubuque, IA 52001