

Recovery Readiness Assessment: Davenport

September, 2024



Report provided to the Iowa Department of Health and Human Services

This project is supported by State Opioid Response funds through the Iowa Department of Health and Human Services, Bureau of Substance Use (IowaHHS) via a subaward from the Substance Abuse and Mental Health Services Administration (SAMHSA) of the U.S. Department of Health and Human Services (HHS). The contents are those of the author(s) and do not necessarily represent the official views of, nor an endorsement by, IowaHHS, SAMHSA/HHS, or the U.S. Government.

Table of contents

Overview	2
What is a Recovery-Ready Community?	2
What is Recovery?	2
What is Recovery Readiness?	
What is a Recovery Community Organization?	3
Is Your Community Recovery Ready?	4
What Are the Resources in Your Community?	5
SAMHSA Dimensions of Recovery Resources	6
Social Determinants of Health Recovery Resources	9
Which Neighborhoods in Your Community Need Additional Health Resources and Support?	12
Substance Use Vulnerability	12
Social Determinants of Health	
Appendix 1: Data Used in this Report	18
Appendix 2: Mutual Aid Meetings Near Davenport	19
Appendix 3: Resources Near Davenport	20

Overview

At the request of the Iowa Department of Health and Human Services, Bureau of Substance Use, the Public Science Collaborative (PSC) developed community-specific reports to support recovery efforts in Iowa. Recognizing the need to strengthen substance use recovery efforts throughout the state, we identified a large number of existing recoveryoriented resources in Davenport, which we describe and map in the following pages. We developed additional maps to identify at-risk neighborhoods that will benefit from targeted health interventions and additional community resources. For additional questions or information about this report, the data tools described, or the Public Science Collaborative, please reach out to the principal investigators of this study, Dr. Shawn Dorius at sdorius@iastate.edu, or Dr. Cassandra Dorius at cdorius@iastate.edu.

In this report, we define recovery and recovery-ready communities and describe some of the recovery organizations that are emerging across lowa. We then describe the recovery resources that we collected for your community, providing summary information about where your community has strength and where its resource base can look to grow in the future. We then show you how your community recovery services and resources align with the Substance Abuse and Mental Health Administration (SAMHSA) categories of recovery and where those resources are in your community. We also classified your community assets according to the Centers for Disease Control's social determinants of health framework, which can be useful as you think holistically about the health and well-being of people living there.

We have added two other sets of data and maps in this report that might be helpful in your recovery readiness planning. The first is a set of maps that identify substance use vulnerability for census tracts in your community. These can be helpful in knowing what kinds of substances people are most likely to be recovering from in your community, where to marshal resources and efforts to support at-risk neighborhoods, and where to plan events that meet people where they are. A second set of data and maps project neighborhood-level scores for a community health index that measures the social determinants of health problems. This index is designed to help practitioners and local community groups better understand neighborhoods that could use extra support, resources, and investments to improve the health and well-being of individuals and families.

What is a Recovery-Ready Community?

What is Recovery?

The Iowa Department of Health and Human Services and the Substance Abuse and Mental Health Services Administration (SAMHSA) use the following working definition:

"A process of change through which individuals improve their health and wellness, live a self-directed life, and strive to reach their full potential."

A second useful definition of recovery that has influenced the PSC approach to recovery community readiness was developed by Bill White:

"Recovery is the experience through which individuals, families, and communities impacted by severe alcohol and other drug (AOD) problems utilize internal and external resources to voluntarily resolve these problems, heal the wounds inflicted by AOD-related problems, actively manage their continued vulnerability to such problems, and develop a healthy, productive, and meaningful life."

Common to both definitions is that recovery is not a state or moment in life, but a process of moving toward better health in an actively managed and self-directed way. Recovery takes time and often involves not just the individual, but family and community. For this reason, the external resources noted in the White definition are what motivate our emphasis on recovery-ready communities. Resources outside of the individual, including housing, transportation, recreation, alcohol advertising, and schools, can lead to an early onset of recovery, longer recovery, and more stable recovery. One way these external resources contribute to recovery is through their impact on individual recovery capital. If we knew which resources were most helpful to long-run recovery, we could target towns and cities with large stocks of 'recovery resources' to grow Recovery Community Centers.

What is Recovery Readiness?

A recovery-ready community provides a comprehensive and supportive environment for individuals recovering from substance use disorders (SUD). This includes a continuum of care that spans prevention, treatment, and long-term recovery support. Key elements include accessible healthcare, peer support networks, educational and employment opportunities, harm reduction services, anti-stigma initiatives, and a sense of purpose. By fostering collaboration among community members, institutions, and policymakers, a recovery-ready community aims to create a nurturing ecosystem that promotes sustained recovery and overall well-being.

In lowa, a recovery-ready community supports multiple recovery pathways, meets the needs of its recovery population, is integrated and coordinated across the formal and informal recovery-oriented system of care, and has a vibrant recovery culture.

What is a Recovery Community Organization?

Recovery organizations are groups or institutions that support individuals recovering from substance use disorders. While recovery organizations come in many forms, they share a common commitment to providing a range of services and resources to help people sustain their recovery, improve their health and well-being, and reintegrate into society. Most community-based recovery organizations will offer some form of peer support, either in the form of peer support specialists, recovery coaches, or mutual aid meetings, and a range of activities and services to grow community and connection among people in recovery. These organizations also offer a substance-free environment where all are welcome and people in recovery can receive guidance in daily living activities such as finding stable housing, a job, volunteer opportunities, recreation and social groups, and linkages to legal support, for example. A few of the most well-known recovery organizations include:

- **Recovery Houses:** These are safe, substance-free living environments that support people in recovery from substance use disorders. Most recovery houses provide a structured and supportive community where residents can focus on their recovery journey and live among other people in recovery. Oxford Houses are among the most well-known recovery residences.
- Recovery Community Centers: These centers are free, universal access physical spaces that offer a variety of services to support individuals in recovery. A typical recovery community center will host mutual aid meetings, maintain a network of local recovery coaches, engage in community advocacy for people in recovery, and coordinate life-skills training, social activities, employment assistance, housing assistance, and linkages to educational resources. They will also coordinate with first responders, parole officers, and emergency departments to support people with substance use disorders.
- **Recovery Cafes:** These community spaces bring people in recovery together, providing a space to socialize with other people in recovery, support one another, and engage in service. Cafés often provide free hot meals, beverages, and other basic needs to support people in recovery. They might also offer peer support and other activities in a welcoming, substance-free environment. The Recovery Café Network¹ is a good starting place to learn more.
- Recovery High Schools and Collegiate Recovery Programs: These educational institutions provide a supportive environment for students in recovery, helping them achieve academic success while maintaining their sobriety. They do this in much the same way as community centers and cafes, by offering peer support, community, and recovery-focused activities. Iowa currently has three collegiate recovery programs.

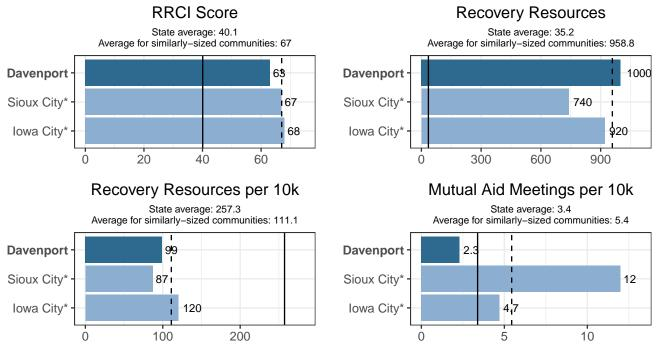
¹https://recoverycafenetwork.org/

Is Your Community Recovery Ready?

We consulted scientific literature on substance use recovery and engaged key stakeholders, including people in recovery and individuals from around the country and in Iowa who work directly with recoverees. From these efforts, we identify 24 categories of community-based recovery resources and services. Collecting all of that data for each of Iowa's cities and towns yielded a total of nearly 40,000 community resources that support recovery. We mapped and analyzed these resources to identify a short list of 'Recovery Ready' communities across the state, culminating in the first-of-its-kind index: The Recovery Ready Community Index (RRCI).

The RRCI is comprised of three sub-indices: total number of resources, total resources per 10,000 population, and total mutual aid meetings per 10,000 population (the first two categories include all resources except mutual aid meetings). A community's score is calculated by its percentile rank among all lowa communities. For instance, the community with the most resources has a total resources percentile score of 99, while the one with the fewest has a score of 0. A community's overall recovery readiness score is the average of its percentile ranking across each of the three sub-indices. The Public Science Collaborative designed and created a public-facing, interactive dashboard² that allows people to for further explore the RRCI, compare recovery readiness scores, and evaluate communities.

Figure 1 below displays recovery resources in Davenport compared to the two lowa cities most similar in population, Sioux City and Iowa City, as well as the state average and average for cities in a similar population group (50,000+).



* The Iowa cities most comparable to Davenport by population are Sioux City and Iowa City.

** The solid vertical line represents the average for all 944 communities in Iowa and the dashed vertical line represents the average for Iowa communities with populations of 50,000+ people.

Figure 1: Recovery Resources in Davenport

Davenport ranks 11th of 11 on the RRCI in its size category (50,000+). In the same population group, Davenport ranks 4th in total resources, 7th in resources per 10,000 people, and 11th in mutual aid meetings per 10,000 people.

In addition to the RRCI, a community might also consider resource diversity. That is, whether Davenport has a wide range of types of resources to support multiple pathways to recovery. On this measure, Davenport has 21 types of non-meeting resources, compared to the average of 19.7 for cities with a population of 50,000+.

²https://publicsciencecollaborative.shinyapps.io/RRCI/

What Are the Resources in Your Community?

Overall, Davenport has 89 mutual aid meetings and 779 non-meeting recovery resources non-meeting recovery resources. The tables below include data about the specific kinds of mutual aid meetings and other recovery resources available in your community. Appendices 2 and 3 have a full list of these resources. Following the tables, we have prepared maps that break up the data into categories of similar types of resources and show where resources are located in Davenport. These maps can be used to help identify areas that already have plentiful recovery resources and those that have limited resources and may need additional support.

Meeting Type	Total Meeting Locations	Total Meetings
Alcoholics Anonymous	11	68
Narcotics Anonymous	5	12
Al-Anon	2	4
Adult Children of Alcoholics	1	1
Buddhist Recovery	1	1
Dual Recovery Anonymous	1	1
Gamblers Anonymous	1	1
Refuge Recovery	1	1

Table 1: Ty	pes of Mutual	Aid Meetings	in Davenport
-------------	---------------	--------------	--------------

Table 2: Types of Recovery Resources in Davenport

Resource Type	Total Resources
Childcare Provider	171
Place of Worship	119
Tennis Court	74
Playground	69
Baseball/Softball Diamond	67
Public Park	56
Outdoor Basketball Court	53
School	31
Outdoor Volleyball Court	25
Soccer Field	21
Section 8 Housing	10
Drug Drop-off Site	9
SUD or Gambling Treatment Center	9
Pickleball Court	8
Football Field	7
Peer Support Provider	7
College or University	5
Other Sports Facilities	5
Lake	4
MAT Site	4
YMCA	4
Hospital	3
Library	3
VA Hospital or Clinic	3
Family Support Specialist	2
Intimate Partner Violence Program Mental & Behavioral Health Center	3 2 2 2 2 2 2 2
	2
Recovery Housing	2
Shelter Beach	2 1
	1
Workforce Development Office	I

SAMHSA Dimensions of Recovery Resources

As defined by SAMHSA, recovery is "A process of change through which individuals improve their health and wellness, live self-directed lives, and strive to reach their full potential." Because recovery is holistic and can look different for everybody, the SAMHSA Dimensions of Recovery listed below help identify the different parts of life and the different resources that are useful in supporting recovery. The following maps identify resources in Davenport that fit into each of those dimensions of recovery.

The SAMHSA Dimensions of Recovery include (Click here for more information³):

- **Community** (Peer Support–Specialists and Coaches, Recovery Organizations–Community and Collegiate, Mutual Aid Meetings, Libraries, Parks and Playgrounds, Lakes and Beaches, Trails, Sports Facilities)
- Health (Access Centers, Drug Drop Off Sites, Hospitals and Clinics, MAT Sites, Mental & Behavioral Health Centers, SUD and Gambling Treatment Centers, YMCA Gyms)
- Home (Childcare Providers, Recovery Housing, Section Eight Housing, Shelters, Intimate Partner Violence Programs)
- Purpose (Workforce Development Offices, Colleges and Universities, K-12 Schools, Places of Worship)

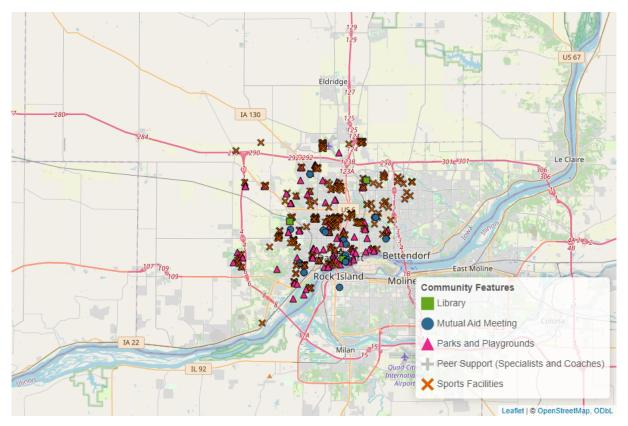


Figure 2: Community Resources in Davenport

³https://www.samhsa.gov/find-help/recovery

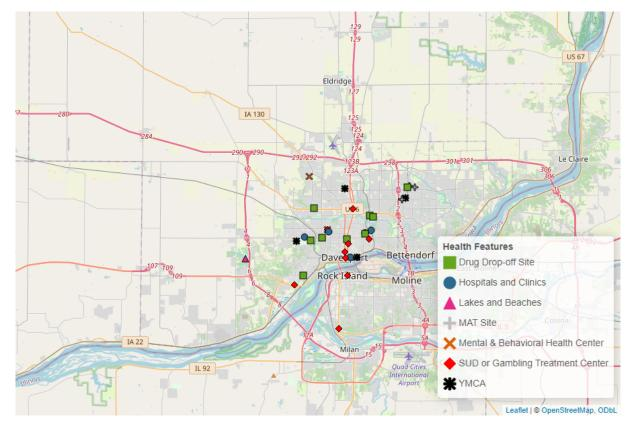


Figure 3: Health Resources in Davenport

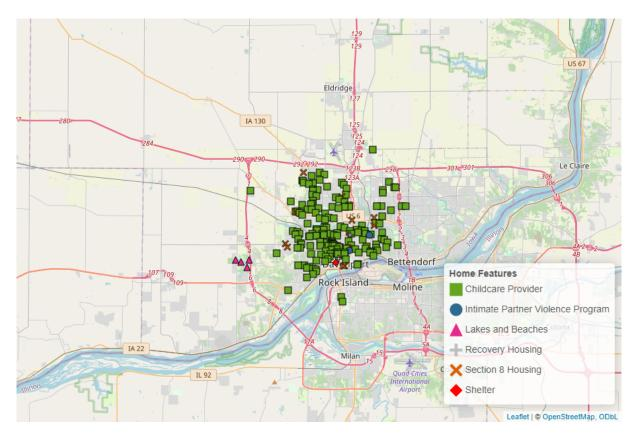


Figure 4: Home Resources in Davenport

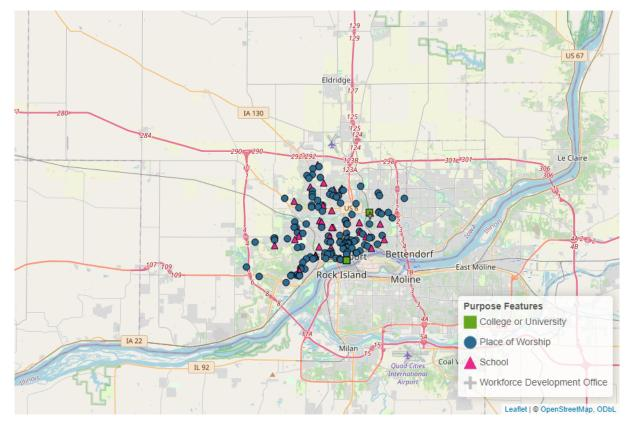


Figure 5: Purpose Resources in Davenport

Social Determinants of Health Recovery Resources

The Social Determinants of Health is an established framework for thinking about the conditions of a person's life that contribute to their overall well-being. For example, a family that living in an area with limited resources supporting families and children (such as childcare providers and parks or playgrounds) may experience other struggles as a result, like increased transportation costs that place stressors on a family's finances. These maps can also be used in conjunction with the population data in the next section to help identify vulnerable populations and neighborhoods. Neighborhoods with health and substance use vulnerabilities may need greater access to specific supporting resources.

The SDOH categories include (Click here for more information⁴):

- Health Care Access and Quality (Access Centers, Drug Drop Off Sites, Hospitals and Clinics, MAT Sites, Mental & Behavioral Health Centers, SUD and Gambling Treatment Centers)
- Social and Community Context (Peer Support–Specialists and Coaches, Recovery Organizations– Community and Collegiate, Intimate Partner Violence Programs, Mutual Aid Meetings, Places of Worship)
- Neighborhood and Built Environment (Libraries, Parks and Playgrounds, YMCA Gyms, Lakes and Beaches, Trails, Sports Facilities)
- Education Access and Quality (Colleges and Universities, K-12 Schools)
- Economic Stability (Childcare Providers, Recovery Housing, Section Eight Housing, Shelters, Workforce Development Offices)

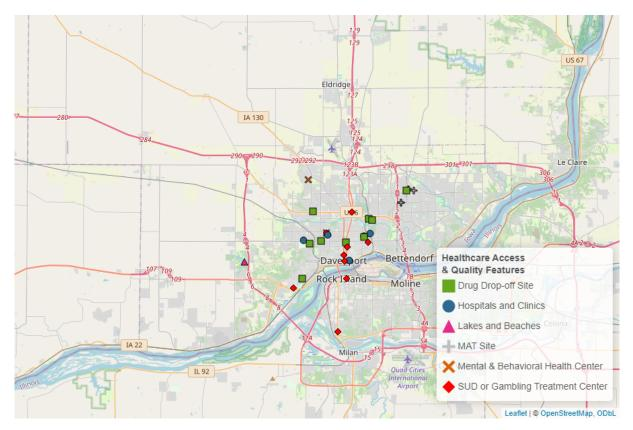


Figure 6: Heath Care Access and Quality Resources in Davenport

⁴https://health.gov/healthypeople/priority-areas/social-determinants-health

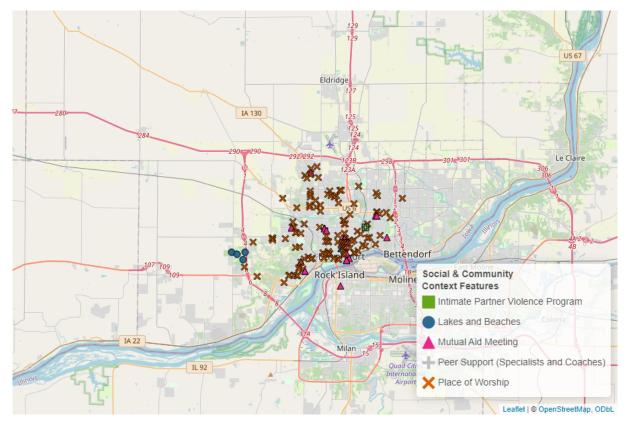


Figure 7: Social and Community Context Resources in Davenport

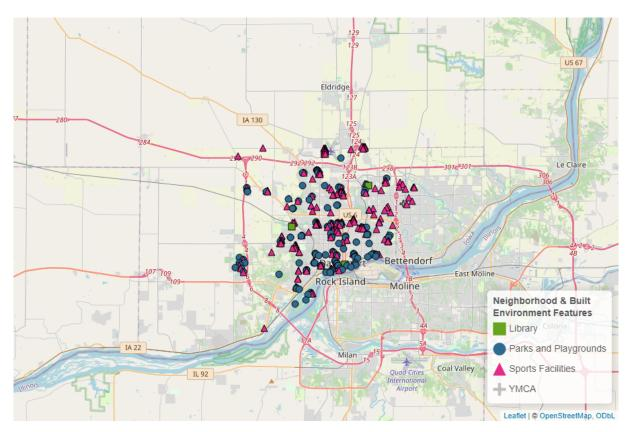


Figure 8: Neighborhood and Built Environment Resources in Davenport

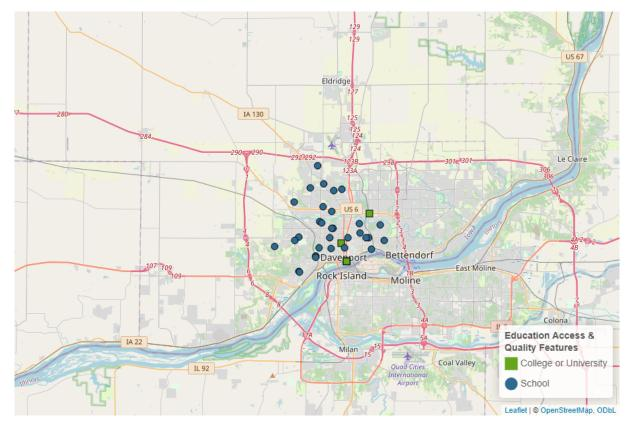


Figure 9: Education Access and Quality Resources in Davenport

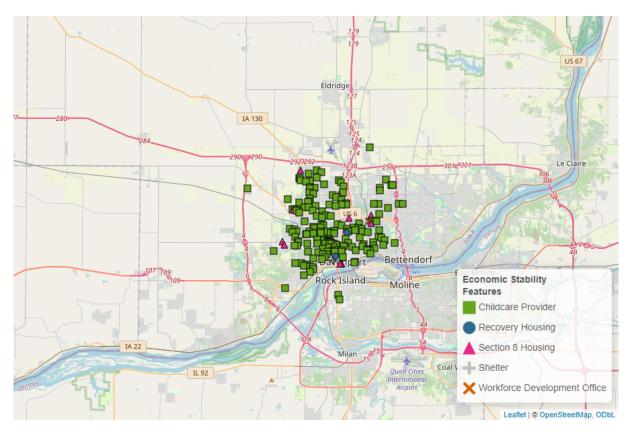


Figure 10: Economic Stability Resources in Davenport

Which Neighborhoods in Your Community Need Additional Health Resources and Support?

Substance Use Vulnerability

The Public Science Collaborative has developed data resources to help community organizations, local governments, and public health practitioners resources more effectively target substance use prevention, treatment, and recovery interventions to the places in greatest need. Geographic 'hot spots' identify places where local residents are at exceptionally high risk for substance use disorder. We estimated statistical models using administrative data from the Treatment Episode Admissions Dataset (TEDS-A) and the National Survey of Drug Use and Health (NSDUH) to measure significant relationships between substances of misuse and socio-demographic characteristics known to affect health equity and substance use vulnerability. These maps use Census Bureau estimates of these same neighborhood characteristics, by census tract, to create indexes for each substance. Once mapped, these data help us to identify places with especially high concentrations of at-risk characteristics that need targeted resources to reduce health inequities. You can explore the maps interactively and learn more about the underlying models on PSC's dashboard for substance use vulnerability.⁵

Identification of towns and neighborhoods with exceptionally high (or low) risk of harmful use of a specific substance can guide public health outreach efforts and enable more targeted, substance-specific interventions based on known neighborhood risk factors. To assist in this work, the following pages include substance use vulnerability maps for overall substance use, opioids, methamphetamine, heroin, alcohol, cannabis, cocaine, and benzodiazepines.

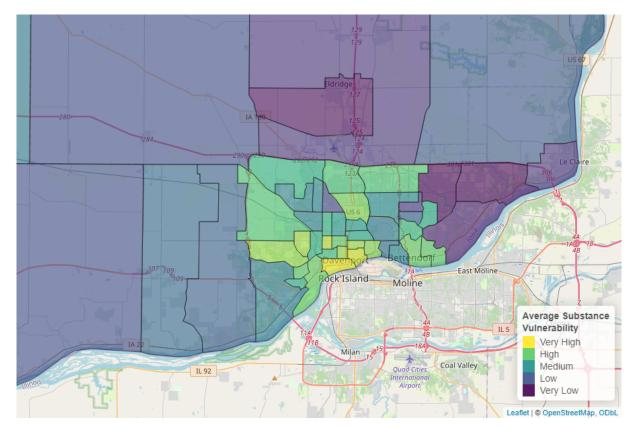


Figure 11: Overall Substance Use Vulnerability in Davenport

Overall substance use vulnerability varies by neighborhood in Davenport, but is generally about equal to other communities in Iowa. Due to neighborhood vulnerability, specific neighborhoods may benefit from a targeted approach rather than community-wide efforts. Community-wide vulnerability was highest for cannabis, and a breakdown for each substance is shown in the figures below.

⁵https://publicsciencecollaborative.shinyapps.io/substance_use_vulnerability/

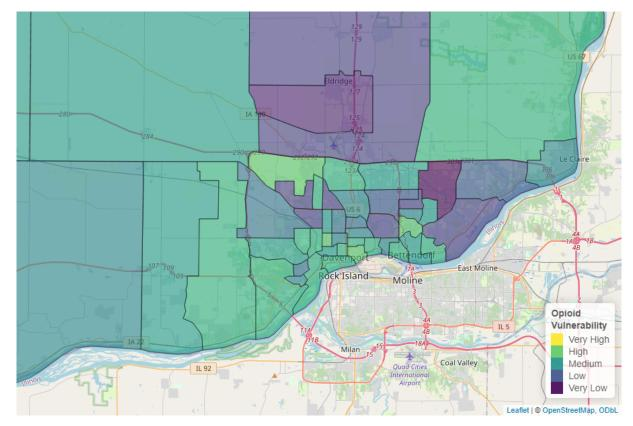


Figure 12: Opioid Vulnerability in Davenport

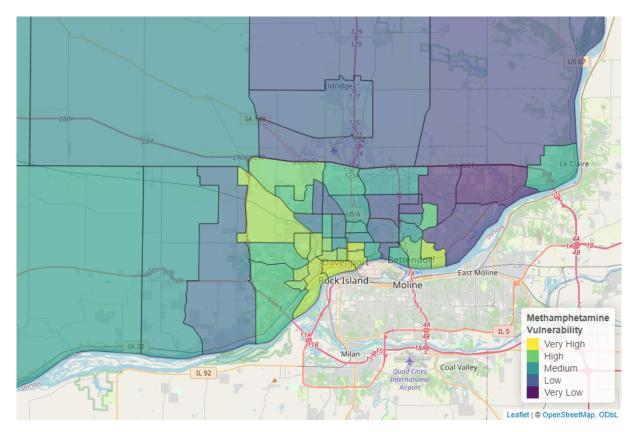


Figure 13: Methamphetamine Vulnerability in Davenport

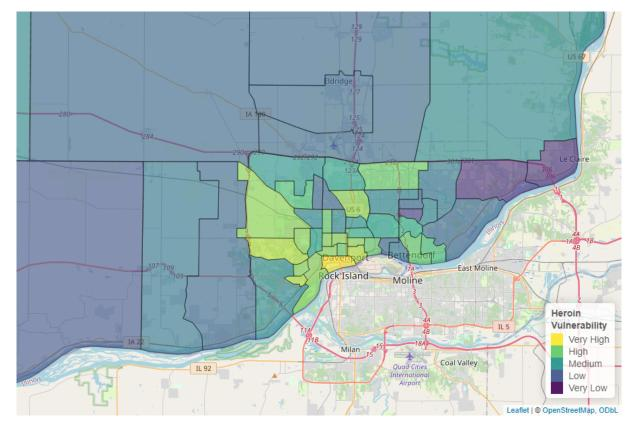


Figure 14: Heroin Vulnerability in Davenport

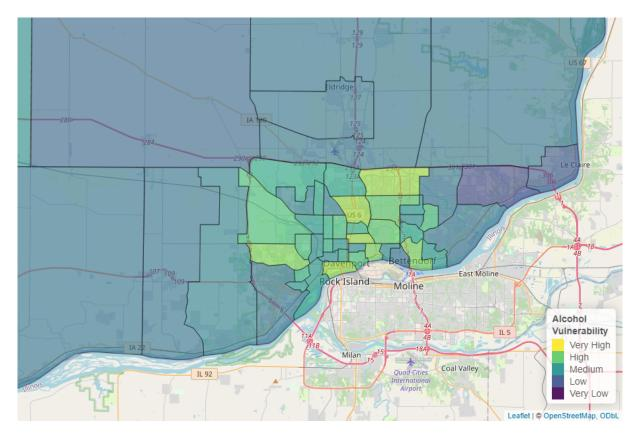


Figure 15: Alcohol Vulnerability in Davenport

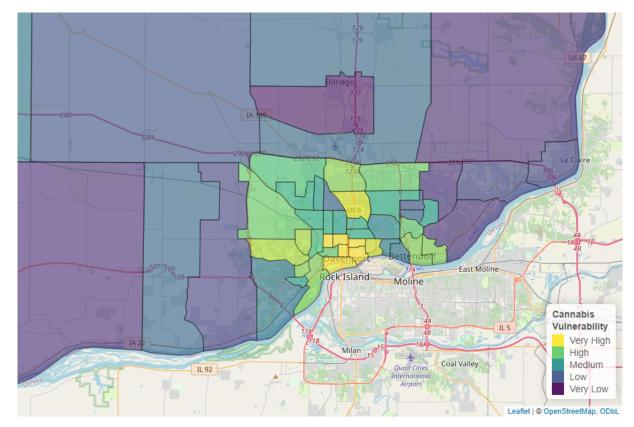


Figure 16: Cannabis Vulnerability in Davenport

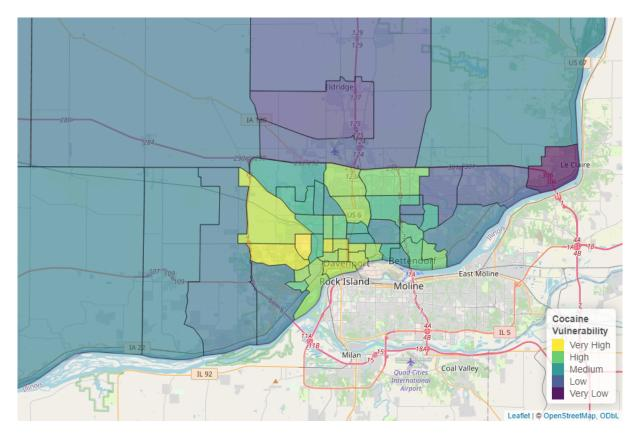


Figure 17: Cocaine Vulnerability in Davenport

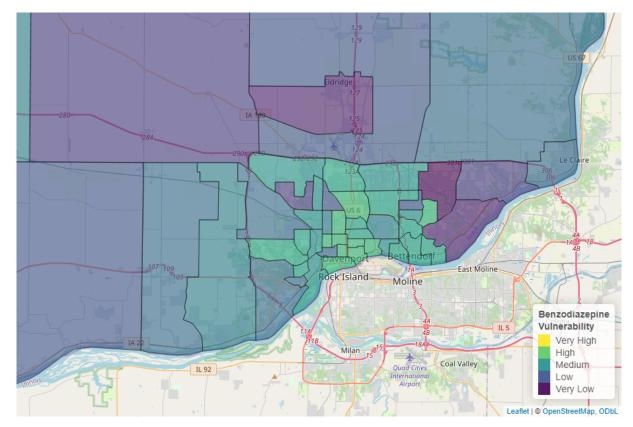


Figure 18: Benzodiazepine Vulnerability in Davenport

Social Determinants of Health

In addition to the neighborhood vulnerability maps above, the Public Science Collaborative created a neighborhood map to understand health disparities in Davenport that draws on well-established social determinants of health. By social determinants, we refer to social and environmental risks that can affect someone's overall health and wellbeing. For example, in places with high average levels of education and low unemployment rates, residents tend also to have better overall health (e.g. longer life span and more healthy years of living). In places where average incomes are low and the rates of single parenting are high, people often have worse health, including higher death rates due to overdose and fewer healthy days. Knowing something about where the social determinants of health support well-being and where their scarcity decreases well-being can help local community organizations and governments to target better investments to reduce health disparities between neighborhoods. You can interactively explore social determinants of health across the state and look at individual components on PSC's SDOH Dashboard.⁶

Our index of social determinants of health looks at overall health vulnerability, education, health insurance coverage, English proficiency, unemployment, and poverty. According to the social determinants we considered, unemployment is the biggest risk factor for poor health in Davenport. Overall, health risks in Davenport are about equal to the average for communities in Iowa.

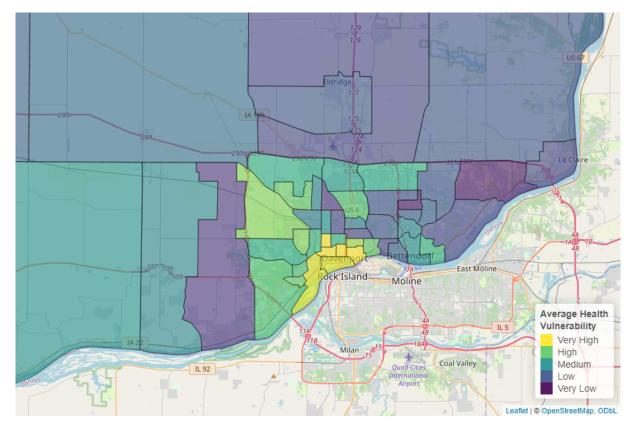


Figure 19: Overall Health Vulnerability in Davenport

⁶https://publicsciencecollaborative.shinyapps.io/sdoh/

Appendix 1: Data Used in this Report

The data used in this report is a variety of recovery, community, and well-being resources that can be useful to individuals in recovery. To collect this data, we used various public resources, including government agencies and recovery websites. The data sources can be found in the table below. Our collection of data may not cover every single resource in lowa, but it represents the primarily publicly available data found through our research and following the advice of substance use experts and researchers. This data was acquired through several means, including simple downloads, manual data entry, computer reading of PDF files, scraping websites, and utilization of APIs. There are also several resource finder tools to help find a specific resource in an area, including the Recovery Resource Finder,⁷ Well-Being Resource Finder,⁸ and Physical Activity Resource Finder.⁹

Resource Type	Source
Beach	lowa DNR
Library	Institute of Museum and Library Services
Playground	OpenStreetMap
Public Park	OpenStreetMap
Trail	OpenStreetMap
Outdoor Basketball Court	OpenStreetMap
Football Field	OpenStreetMap
Soccer Field	OpenStreetMap
Baseball/Softball Diamond	OpenStreetMap
Tennis Court	OpenStreetMap
Pickleball Court	OpenStreetMap
Outdoor Volleyball Court	OpenStreetMap
Other Sports Facilities	OpenStreetMap
Family Support Specialist	Wellpoint Peer Support Inventory
Mutual Aid Meeting	Various Websites
Peer Support Provider	Wellpoint Peer Support Inventory
Recovery Organizations (Community and Collegiate)	Manual Addition
SUD Recovery Coach	Wellpoint Peer Support Inventory
Lake	Iowa DNR
Access Center	Manual Addition
Drug Drop-off Site	Iowa Geodata
Hospital	Iowa Medicaid Provider Search
MAT Site	SAMHSA
Mental & Behavioral Health Center	Iowa DHHS
Rural Health Clinic	Iowa Association of Rural Health Clinics
SUD or Gambling Treatment Center	Iowa DHHS
VA Hospital or Clinic	U.S. Department of Veterans Affairs
YMCA	Heartland YMCA Alliance
Childcare Provider	Iowa DHHS
Recovery Housing	Iowa DHHS
Section 8 Housing	U.S. Department of Housing and Urban Development
Shelter	Homeless Shelters Directory
Intimate Partner Violence Program	Iowa Coalition Against Domestic Violence
Workforce Development Office	Iowa Workforce Development
College or University	Wikipedia
School	Iowa Department of Education
Place of Worship	ExpertGPS.com
State Park	Iowa DNR

Table 3: Recovery Data Sources

⁷http://public-science.org/recoveryresources

⁸http://public-science.org/communityresources

⁹http://public-science.org/physicalactivity

Appendix 2: Mutual Aid Meetings Near Davenport

Meeting Type	Group	Address	Weekly Meeting #
Alcoholics Anonymous	Blandine Group	117 N Perry St, Davenport, IA 52801, USA	8
Alcoholics Anonymous	Central Discussion Group	1706 Brady St #105, Davenport, IA 52803, USA	22
Alcoholics Anonymous	Courage To Change Group	1401 N Perry St, Davenport, IA 52803, USA	1
Alcoholics Anonymous	Freedom Group	117 N Perry St, Davenport, IA 52801, USA	1
Alcoholics Anonymous	Grupo La Nueva Vida	322 E 3rd St, Davenport, IA 52801, USA	6
Alcoholics Anonymous	Marquette Group	3510 W Central Park Ave, Davenport, IA 52804, USA	1
Alcoholics Anonymous	Marquette Group	6509 Northwest Blvd, Davenport, IA 52806, USA	10
Alcoholics Anonymous	Northwest Group	6509 Northwest Blvd, Davenport, IA 52806, USA	1
Alcoholics Anonymous	Sisters In Sobriety Group	2930 E Locust St, Davenport, IA 52803, USA	1
Alcoholics Anonymous	Three Legacies Group Online Only	1706 N Brady St Ste 105, Davenport, IA 52803, USA	1
Alcoholics Anonymous	West End A.A. Group	2603 Rockingham Rd, Davenport, IA 52802, USA	16
Adult Children of Alcoholics	Saturday Morning ACA (IA033)	3420 Jersey Ridge Rd, Davenport, IA 52807, USA	1
Al-Anon	Central Discussion AFG	1706 Brady St, Davenport, IA, 52803, USA	3
Al-Anon	Steps To Serenity AFG	3420 Jersey Ridge Rd, Davenport, IA, 52807, USA	1
Buddhist Recovery	Refuge Recovery 'Quad City Sangha' – Davenport, IA – Saturdays 6pm	2651 Telegraph RdDavenport, IA 52804	1
Dual Recovery Anonymous	Sunrise Group	1441 W Central Park AveDavenport, IA 52804	1
Gamblers Anonymous	Davenport G.A.	1351 W Central Park Ave, Davenport, IA 52804, USA	1
Narcotics Anonymous	Promise	2603 Rockingham Rd, Davenport, IA 52802, USA	3
Narcotics Anonymous	Road to Recovery	2651 Telegraph Rd, Davenport, IA 52804, USA	5
Narcotics Anonymous	We Do Recover	117 N Perry St, Davenport, IA 52801, USA	2
Narcotics Anonymous	We Do Recover	611 1/2 N Perry St, Davenport, IA 52803, USA	1
Refuge Recovery	Refuge Recovery 'Quad City Sangha' – Davenport, IA – Saturdays 6pm	2651 Telegraph Rd, Davenport, IA 52804, USA	1
Narcotics Anonymous	Just For Today	927 14th St, Rock Island, IL 61201, USA	1

Table 4: Mutual Aid Meetings in Davenport

Appendix 3: Resources Near Davenport

Resource Type	Name	Address
Baseball/Softball Diamond	Bill Follis Field	Davenport, Scott County, Iowa, 52802, United States
Baseball/Softball Diamond	Carstens Family Field	Davenport, Scott County, Iowa, 52802, United States
Baseball/Softball Diamond	Field 1 North - Dick Lamb Memorial Field	Davenport, Scott County, Iowa, 52803, United States
Baseball/Softball Diamond	Field 1 South	Davenport, Scott County, Iowa, 52803, United States
Baseball/Softball Diamond	Field 2 North	Davenport, Scott County, Iowa, 52803, United States
Baseball/Softball Diamond	Field 2 South	Davenport, Scott County, Iowa, 52803, United States
Baseball/Softball Diamond	Field 3 North	Davenport, Scott County, Iowa, 52803, United States
Baseball/Softball Diamond	Field 3 South	Davenport, Scott County, Iowa, 52803, United States
Baseball/Softball Diamond	Jefferson Ballpark	Davenport, Scott County, Iowa, 52804, United States
Baseball/Softball Diamond	Junge Batting Cage	Davenport, Scott County, Iowa, 52803, United States
Baseball/Softball Diamond	6 Baseball/Softball Diamonds	Davenport, Scott County, Iowa, 52802, United States
Baseball/Softball Diamond	8 Baseball/Softball Diamonds	Davenport, Scott County, Iowa, 52803, United States
Baseball/Softball Diamond	11 Baseball/Softball Diamonds	Davenport, Scott County, Iowa, 52804, United States
Baseball/Softball Diamond	27 Baseball/Softball Diamonds	Davenport, Scott County, Iowa, 52806, United States
Baseball/Softball Diamond	5 Baseball/Softball Diamonds	Davenport, Scott County, Iowa, 52807, United States
Outdoor Basketball Court	12 Outdoor Basketball Courts	Davenport, Scott County, Iowa, 52802, United States
Outdoor Basketball Court	8 Outdoor Basketball Courts	Davenport, Scott County, Iowa, 52803, United States
Outdoor Basketball Court	6 Outdoor Basketball Courts	Davenport, Scott County, Iowa, 52804, United States
Outdoor Basketball Court	10 Outdoor Basketball Courts	Davenport, Scott County, Iowa, 52806, United States
Outdoor Basketball Court	17 Outdoor Basketball Courts	Davenport, Scott County, Iowa, 52807, United States
Beach	West Lake Park Beach	US 61, Davenport, IA 52804
Childcare Provider	Absolutely, Positively, Kids Davenport	2619 N Division ST, Davenport, IA, 52804
Childcare Provider	Adams Elementary Stepping Stones	3029 N Division ST, Davenport, IA, 52804
Childcare Provider	Alexis Olsen	2925 Farnam ST, Davenport, IA, 52803
-		1926 Marquette ST, Davenport, IA, 52803
Childcare Provider	All Saints Catholic School Before & After Care	
Childcare Provider	Allison Jump	3111 W 3rd PL, Davenport, IA, 52804
Childcare Provider	Amilah McCowin	1221 Eastern AVE, Davenport, IA, 52803
Childcare Provider	Andrea Patrick	5112 N Fairmount UNIT 83, Davenport, IA, 52806
Childcare Provider	Angela Terronez	4412 N Hancock AVE, Davenport, IA, 52806
Childcare Provider	Anita McDowell	1711 College AVE, Davenport, IA, 52803
Childcare Provider	Annette Thompson	1821 1/2 E 13th ST, Davenport, IA, 52803
Childcare Provider	Autumn Miles	3242 W 63rd ST, Davenport, IA, 52806
Childcare Provider	Avishia Hodges	905 West Central Park AVE, Davenport, IA,
	Avisilia Houges	52804

Table 5: Recovery Resources in Davenport

Childcare Provider Childcare Provider Childcare Provider Childcare Provider Childcare Provider

Childcare Provider Childcare Provider Childcare Provider

Childcare Provider Childcare Provider Childcare Provider Childcare Provider Childcare Provider Childcare Provider Childcare Provider Childcare Provider

Childcare Provider Childcare Provider Childcare Provider Childcare Provider Childcare Provider Childcare Provider Childcare Provider Childcare Provider Childcare Provider Childcare Provider Childcare Provider Childcare Provider

Childcare Provider Childcare Provider Childcare Provider Childcare Provider Childcare Provider Childcare Provider Childcare Provider Childcare Provider Childcare Provider Childcare Provider

Childcare Provider Childcare Provider Childcare Provider Childcare Provider Childcare Provider Childcare Provider Childcare Provider Childcare Provider Childcare Provider Childcare Provider

Childcare Provider Childcare Provider

Childcare Provider Childcare Provider Childcare Provider Birdie's Nest Child Care Center **Bridget Welge Bridgette Tate Brittney Cole CAEI** Family Enrichment Center Head Start **CAEI-Fairmount Pines HS and EHS** CAEI-Mid City Early Head Start **CAEI-Wittenmyer Head Start & Early** Head Start Candace Holden Candy Jones **Catherines Safe Haven LLC Cathy Wagner Celeste Fuller** Celia Chambers Chamirra Mason **Charity McDermott Chasity Scace**

Cherena Gary Children's Village Hoover Children's Village West Christ's Family Day Care Clarisa Williams Connie Combs Cora Shannon Crystal Hale Cynthia Volquardsen Darsheem Shears Debora Schumacher Debra Haskins

Diane Marshall Diane Sambdman Donya Serrano **Eisenhower Elementary Stepping Stones** Elaine Nicol Elizabeth Wagner Erica Grav Erickah Jensen Fillmore Elementary Stepping Stones **Finger Painted Hearts** Formative Years Growing and Learning Center - Dav Friendly House Kids Corner Garfield Elementary Stepping Stones **Gennett Morrow** Guadalupe Izaguirre Hand in Hand at Edwards Church Harrison Elementary Stepping Stones Heather Olson Heather Walker Hilltop Learning Academy LLC Holy Family Teddy Bear Club JFK Child Care Services at JFK Catholic School Jackson Elementary Stepping Stones Jaletta Hodges

James Ellis & Gloria Ellis Janesha Williams Janet Green 2627 Hickory Grove Rd, Davenport, IA, 52804 2618 W 62nd ST, Davenport, IA, 52806 2649 N Fillmore ST, Davenport, IA, 52804 2026 Forest RD, Davenport, IA, 52803 300 W 59th St, Davenport, IA, 52806

4205 N Fairmount St, Davenport, IA, 52806 3801 Marquette St, Davenport, IA, 52806 2800 Eastern Ave Bldgs D&L, Davenport, IA, 52803 640 Cedar ST, Davenport, IA, 52802 6323 Western AVE, Davenport, IA, 52806 1123 N Lincoln AVE, Davenport, IA, 52804 2214 W 1st ST. Davenport, IA, 52802 3345 W Hayes ST, Davenport, IA, 52804 1216 N Gaines ST, Davenport, IA, 52804 765 W 46th ST. Davenport, IA, 52806 2112 Wilkes AVE, Davenport, IA, 52804 1543 W George Washington BLVD, Davenport, IA. 52804 7102 Madison ST, Davenport, IA, 52806 1002 Spring ST, Davenport, IA, 52803 1757 W 12th St, Davenport, IA, 52804 4601 Utica Ridge Rd, Davenport, IA, 52807 1342 W 12TH ST, Davenport, IA, 52804 2826 Fair AVE, Davenport, IA, 52803 6507 Silver Creek DR, Davenport, IA, 52806 1924 Lillie AVE, Davenport, IA, 52804 2141 W 30th ST, Davenport, IA, 52804 1602 W 6th ST, Davenport, IA, 52802 3439 W 29th ST, Davenport, IA, 52804 2110 W Central Park AVE, Davenport, IA, 52804 1308 W 46Th ST, Davenport, IA, 52806 2510 W 69th ST, Davenport, IA, 52806 2028 Washington ST, Davenport, IA, 52804 2827 Jersey Ridge Rd, Davenport, IA, 52803 6526 Hoover RD, Davenport, IA, 52806 6510 Silver Creek DR, Davenport, IA, 52806 1631 W 38th ST. Davenport. IA. 52806 1736 Fillmore LN, Davenport, IA, 52804 7307 Pacific St, Davenport, IA, 52806 416 W 31st ST, Davenport, IA, 52803 2315 Jersey Ridge Road, Davenport, IA, 52803

1221 Myrtle ST, Davenport, IA, 52804 902 E 29th ST, Davenport, IA, 52803 2126 W 54th ST, Davenport, IA, 52806 1546 W 14th ST, Davenport, IA, 52804 3420 Jersey Ridge Rd, Davenport, IA, 52807 1032 W 53rd ST, Davenport, IA, 52806 2348 W 49th ST, Davenport, IA, 52806 1710 Warren ST, Davenport, IA, 52804 1234 Ripley St, Davenport, IA, 52803 1341 W Pleasant St, Davenport, IA, 52804 1627 W 42nd St, Davenport, IA, 52806

1307 Wisconsin AVE, Davenport, IA, 52804 5901 Elmore AVE APT B2, Davenport, IA, 52807 1312 Eastern AVE, Davenport, IA, 52803 711 W 17th ST, Davenport, IA, 52804 2511 E 58th ST, Davenport, IA, 52807 **Childcare Provider Childcare Provider** Childcare Provider Childcare Provider **Childcare Provider** Childcare Provider Childcare Provider Childcare Provider Childcare Provider Childcare Provider **Childcare Provider** Childcare Provider Childcare Provider Childcare Provider Childcare Provider Childcare Provider Childcare Provider **Childcare Provider** Childcare Provider **Childcare Provider Childcare Provider Childcare Provider Childcare Provider Childcare Provider** Childcare Provider **Childcare Provider Childcare Provider** Childcare Provider **Childcare Provider Childcare Provider** Childcare Provider **Childcare Provider** Childcare Provider Childcare Provider **Childcare Provider Childcare Provider Childcare Provider** Childcare Provider **Childcare Provider Childcare Provider** Childcare Provider Childcare Provider Childcare Provider Childcare Provider Childcare Provider

Childcare Provider

Childcare Provider

Childcare Provider

Childcare Provider

Jchemela Jackson Jennifer Franzen Jennifer Myers Juanice LaGrone-Freeman Justin Blackwood Katelyn Atherton Katelyn Gray Kayatana White Kayla Ellis Kelly Merritt **Kelsie Tillery Keyla Miles** KinderCare Learning Center #0837 Kingdom Kids Childcare Kings Kids Childcare LLC Kristin Beutel LaToya Davis Leandra Paavo Leslie Hamilton Liberty Hill Linda Hayes Linda Tucker Lisa Conger Lolisa Foster Lori Moughler Lori Taylor Lots Of Activity Child Care Center Magical Moments Learning Center Margaret Moore Mary Ann Middleton McKinley Elementary Stepping Stones **Melanie Schneckloth** Melissa Coy Melissa Long Melvin Abbey-Lomas Monique Dillenburg Mrs Neshia Daycare LLC My Little Garden Davcare LLC Natalie Schwerdtfeger New Generations Early Learning Center Nichole Wilhite **Nicole Jackson Odessia Kinney** Pam Kimmel **Pamela Henderson**

Pamela Henderson Pamela Seales Patricia Gunter-Murphy Patricia Terrell Paty Martinez Playtime Academy Quad City Montessori School Rakiisha Krana-Powell Rebecca Gillaspie Rebecca Murphey Red Rover Children's Learning Center Risen Christ Little Blessings Day Care Robert Mendoza Roxanne Clayton Ruth Martinez 735 W 17th ST, Davenport, IA, 52804 4011 Bedford PL, Davenport, IA, 52806 3910 Ridgewood DR, Davenport, IA, 52807 131 Hazelwood AVE, Davenport, IA, 52802 1302 Warren ST, Davenport, IA, 52804 2311 N Ohio AVE, Davenport, IA, 52804 121 Colony DR, Davenport, IA, 52806 1527 Bridge AVE, Davenport, IA, 52803 4137 Regency CT, Davenport, IA, 52806 3203 W 40th ST, Davenport, IA, 52806 3327 E Locust ST, Davenport, IA, 52803 1628 W George Washington BLVD, Davenport, IA, 52804 2108 E Locust ST. Davenport, IA, 52803 510 E 15th ST, Davenport, IA, 52803 1906 Virginia AVE, Davenport, IA, 52803 2423 W Locust ST. Davenport, IA, 52804 1441 W 8th ST, Davenport, IA, 52802 125 W 47th ST, Davenport, IA, 52806 2802 Grand AVE, Davenport, IA, 52803 1524 Mound ST, Davenport, IA, 52803 2727 W 34th ST, Davenport, IA, 52806 1119 Warren ST, Davenport, IA, 52804 2030 N Marquette ST, Davenport, IA, 52804 5901 Elmore AVE T-13, Davenport, IA, 52807 1840 W 38th PL, Davenport, IA, 52806 2603 Julie LN, Davenport, IA, 52807 4508 El Rancho Drive, Davenport, IA, 52806 2323 W 63rd ST, Davenport, IA, 52806 2625 E Lombard ST, Davenport, IA, 52803 4612 Scott ST, Davenport, IA, 52806 1716 Kenwood Ave, Davenport, IA, 52803 17920 210th ST, Davenport, IA, 52807 3551 W Columbia AVE, Davenport, IA, 52804 5007 Western AVE, Davenport, IA, 52806 1731 N Marquette Apt 5, Davenport, IA, 52804 1331 W 15TH ST, Davenport, IA, 52804 2146 W Central Park AVE, Davenport, IA, 52804 1600 12th ST. Rock Island, IA, 61201 719 E 13th ST. Davenport, IA, 52803 2623 W Central Park AVE B, Davenport, IA, 52804 1511 W High ST, Davenport, IA, 52804 2832 Kelling ST, Davenport, IA, 52804 1343 Clay ST, Davenport, IA, 52804 4823 Oakwood DR LOT 79, Davenport, IA, 52806 928 W 15th ST, Davenport, IA, 52804 3504 W 42nd ST APT 96, Davenport, IA, 52806 1338 Christie ST, Davenport, IA, 52803 1518 W 10TH ST, Davenport, IA, 52804 2701 1/2 Bridge AVE, Davenport, IA, 52803 2024 Dixwell ST, Davenport, IA, 52802 2400 E 46th ST, Davenport, IA, 52807 1124 N Ripley ST, Davenport, IA, 52803 2322 W 57th ST, Davenport, IA, 52806 4617 Scott ST, Davenport, IA, 52806 3445 Spring Street, Davenport, IA, 52807 6021 Northwest Blvd, Davenport, IA, 52806 2650 Dubuque ST, Davenport, IA, 52803 1227 11th ST, Rock Island, IA, 61201 1729 Wilkes AVE, Davenport, IA, 52804

Childcare Provider Childcare Provider Childcare Provider Childcare Provider **Childcare Provider** Childcare Provider Childcare Provider Childcare Provider Childcare Provider Childcare Provider **Childcare Provider** Childcare Provider **Childcare Provider** Childcare Provider Childcare Provider Childcare Provider Childcare Provider Childcare Provider **Childcare Provider Childcare Provider** Childcare Provider **Childcare Provider Childcare Provider** Childcare Provider Childcare Provider Childcare Provider Childcare Provider **Childcare Provider Childcare Provider** Childcare Provider **Childcare Provider** Childcare Provider Childcare Provider **Childcare Provider Childcare Provider** Childcare Provider

Childcare Provider Childcare Provider College or University

College or University

College or University

College or University

College or University Drug Drop-off Site Samantha Russell Sara Bebout and Justin Bebout Satin Murphy Savanna Bragg Shannon Ramirez Shardae Care LLC Shayla LaMonte Shining Light Learning Center **Shirley Evans** Shydia Banister Skip-A-Long Childhood Center Small Wonders Childcare, LLC St Alphonsus Early Childhood Education Center St Ambrose Univ Children's Campus St Mark Preschool St Paul Lutheran Church Preschool St Paul The Apostle Catholic School Childcare TaTiana Clayvon Tabbatha Mirfield **Tamethia Mitchell Tammy Hogle** Tanya Hammock Teresa Gillaspie Teri Maxwell The Growing Tree Preschool & Daycare **Toddler Town Childcare Tomaricka Moore Tonae McFulson Treasure Box Before and Afterschool** Daycare Trinity Lutheran School Davenport **Truman Elementary Stepping Stones Ula Miller** Verlina Stewart Villa Maria Child Care-Assumption High School Virgen Rodriguez Wanda Holley Westside Christian Daycare and Preschool Wilson Elementary Stepping Stones YMCA IMV Bittner YMCA IMV Davenport Early Learning Center YMCA IMV North YMCA IMV Palmer Early Learning Center YMCA IMV West **Yvonne Mathis-Joiner** Eastern Iowa Community Colleges Hamilton Technical College Palmer College of Chiropractic Scott Community College

St. Ambrose University Genesis First Med Pharmacy 4404 N Linwood AVE, Davenport, IA, 52806 1827 W 66th ST, Davenport, IA, 52806 2033 W 1st ST, Davenport, IA, 52802 2605 Westwood PL, Davenport, IA, 52802 2605 Westwood PL, Davenport, IA, 52802 1601 N Harrison, Davenport, IA, 52803 1134 E 29th ST, Davenport, IA, 52803 5074 N Pine ST, Davenport, IA, 52806 6445 Fairhaven CT, Davenport, IA, 52806 1921 Lillie AVE, Davenport, IA, 52803 3520 Crow Creek RD, Davenport, IA, 52807 2839 E 44th ST, Davenport, IA, 52807 2626 Boies AVE, Davenport, IA, 52802

1301 W Lombard ST, Davenport, IA, 52804 2363 W 3rd ST, Davenport, IA, 52802 2136 Brady St, Davenport, IA, 52803 1023 E Rusholme St, Davenport, IA, 52803

1930 W 58th ST, Davenport, IA, 52806 2407 W 49TH ST, Davenport, IA, 52806 3235 W 18th ST, Davenport, IA, 52804 4117 N Elsie AVE, Davenport, IA, 52806 5106 Brown ST, Davenport, IA, 52806 2319 W 59th ST, Davenport, IA, 52806 1429 W Kimberly RD, Davenport, IA, 52804 2615 W. Central Park Ave, Davenport, IA, 52804 2615 W. Central Park Ave, Davenport, IA, 52804 7171 W 60th ST TRLR 169, Davenport, IA, 52804 3205 Tremont AVE, Davenport, IA, 52803 1914 N Clark ST, Davenport, IA, 52804

1122 W Central Park Ave, Davenport, IA, 52804 5506 N Pine St, Davenport, IA, 52806 2827 N ZENITH AVE, Davenport, IA, 52804 1218 Adams ST, Davenport, IA, 52803 1020 W Central Park AVE, Davenport, IA, 52804 2025 E 47th ST, Davenport, IA, 52807 1101 W Locust ST, Davenport, IA, 52804 3908 W River Drive, Davenport, IA, 52802

2002 N Clark St, Davenport, IA, 52804 630 E 4th ST, Davenport, IA, 52801 624 E 4th ST, Davenport, IA, 52801

624 W 53rd ST, Davenport, IA, 52806 724 N Harrison ST, Davenport, IA, 52803

3503 W Locust ST, Davenport, IA, 52804
2654 N Division ST, Davenport, IA, 52804
Eastern Iowa Community Colleges, Davenport, IA, 52807
Hamilton Technical College, Davenport, IA, 52801
Palmer College of Chiropractic, Davenport, IA, 52801
Scott Community College, Bettendorf, IA, 52803
St. Ambrose University, Davenport, IA, 52801
1227 E. Rusholme St., Davenport, IA, 52803

Drug Drop-off Site Hy-Vee Pharmacy Drug Drop-off Site Hy-Vee Pharmacy Drug Drop-off Site Hy-Vee Pharmacy #1 (1105) Drug Drop-off Site Hy-Vee Pharmacy #3 (1107) Drug Drop-off Site Hy-Vee Pharmacy #5 (1109) Drug Drop-off Site Main at Locust Pharmacy Drug Drop-off Site Walgreens Drug Drop-off Site Walgreens Family Support Specialist Children Integrated Health Home Family Support Specialist Children Integrated Health Home Football Field 1 Football Field Football Field **5** Football Fields Football Field 1 Football Field Hospital Genesis Medical Center Hospital Genesis Medical Center Davenport Hospital Select Specialty Hospital Intimate Partner Violence Amani Community Services -Main Office -Scott County Office Program Intimate Partner Violence Family Resources Survivor Services Program Lake **Bluegrass Lake** Lake of the Hills Lake Lake Lambach Lake Lake Railroad Lake **Davenport Public Library** Library Library Eastern Avenue Branch Library Library Fairmount Street Branch MAT Site Babatunde Emmanuel Aremu, NP MAT Site Dr. John Brian Dooley, M.D. MAT Site Dr. Joseph Michael Bertroche, D.O. MAT Site Mary Kathleen Kathleen Figaro, MD Mental & Behavioral Health **Community Centered Counseling** Center Services, LLC Vera French CMHC Mental & Behavioral Health Center **Other Sports Facilities Davenport Skatepark Other Sports Facilities** Horseshoe pitch **Other Sports Facilities** Horseshoes **Other Sports Facilities** 1 Other Sports Facility **Other Sports Facilities** 1 Other Sports Facility Public Park Bechtel Park Public Park Blackhawk Garden Park Public Park Buese Boat Launch Public Park Centennial Park Public Park Cork Hill Park Public Park Credit Island Park Public Park Duck Creek Park Public Park Eastern Avenue Park Public Park Emeis Park

2200 W Kimberly Rd, Davenport, IA, 52806 4064 E 53rd St, Davenport, IA, 52807 3019 Rockingham Road, Davenport, IA, 52802 1823 East Kimberly, Davenport, IA, 52807 2351 W. Locust, Davenport, IA, 52804 129 W. Locust, Davenport, IA, 52803 1525 E Kimberly Road, Davenport, IA, 52807 1660 W Locust Street, Davenport, IA, 52804 2800 Eastern Ave, Davenport, IA 52803 1441 W Central Park Ave, Davenport, IA 52804 Davenport, Scott County, Iowa, 52802, United States Davenport, Scott County, Iowa, 52804, United States Davenport, Scott County, Iowa, 52806, United States Inpatient Rehab Unit, 1401 West Central Park Davenport, la 52804 Genesis Medical Center Daven, 1227 Rusholme Street, Davenport, la 52803 1227 E Rusholme St 3rd Fl, Davenport, la 52803 1411 N. Brady Street, Apt 1, Davenport, IA 52803, US 2800 Eastern Avenue, Davenport, IA 52803, US No Address in Data No Address in Data No Address in Data No Address in Data 321 Main St, Davenport, IA, 6000 Eastern Ave, Davenport, IA, 3000 N Fairmount St, Davenport, IA, 4622 Progress Drive, davenport, IA 52807 5515 Utica Ridge Road, Suite 600, Davenport, IA 52807 4622 Progress Drive, Suite A, Davenport, IA 52807 4620 E. 53rd St. Suite 200, Davenport, IA 52807 2711 W. 63rd, Davenport, IA 1441 West Central Park Avenue, Davenport, IA Davenport, Scott County, Iowa, 52802, United States Davenport, Scott County, Iowa, 52802, United States Davenport, Scott County, Iowa, 52806, United States Davenport, Scott County, Iowa, 52804, United States Davenport, Scott County, Iowa, 52806, United States No Address in Data No Address in Data

Public Park Public Park

Public Park Peer Support Provider Peer Support Provider

Pickleball Court

Place of Worship Fejervary Park **Garfield Park** Gildea's Pocket Park Glen Armil Park Goose Creek Park Green Acres Park Harbor Road Park Herington Park Hilltop Park Indian Springs Park Izaak Walton League Park Jefferson Park Jersey Farms Park Junge Park Kaiserslautern Square Park Knights of Columbus Park Koenia Park Lafayette Park LeClaire Heights Park LeClaire Park Lindsay Park Marian Grotto Marquette Park Monroe Park North Gayman Park Northwest Park Old Schuetzen Park Petersen Park Prairie Heights Park Prospect Park **Recreation Park Commons Ridgeview Park River Heritage Park Riverview Terrace Park** Sculpture Park Silver Creek Park Sister Concetta Park Slattery Park Sunderbruch Park Svlvan Park Tyler Park Van Buren Park Vander Veer Botanical Park

Veteran's Memorial Park West Lake Park Whalen Park Adult Integrated Health Home ACT Team Adult Integrated Health Home Carol Center Community Based Drop-In Center Pre and Post Release Support and Services (PAPRSS) 8 Pickleball Courts

All Saints Lutheran Church Berea Church (historical) Berean Church Bethel Church Bnai Ameth (historical) Calvary Chapel

No Address in Data 215 West Central Park Avenue, Davenport, IA 52803 No Address in Data No Address in Data No Address in Data 2800 Eastern Ave, Davenport, IA 52803 808 N Harrison St, Davenport, IA 52803 1441 W Central Park Ave, Davenport, IA 52804 808 N Harrison St, Davenport, IA 52803 Davenport, Scott County, Iowa, 52806, United States

No Address in Data Place of Worship Calvary Church Calvary Temple Baptist Church Cedar Memorial Church Central Church of Christ Central Park Church Christ Apostolic Church **Christ Chapel** Christ Family Reformed Church Christ United Methodist Church Christ the King Chapel Christian Center Church Christian Science Reading Room Church of Christ Church of Latter Dav Saints Community of Christ Latter Day Saints **Davenport Church of Christ** Davenport Seventh Day Adventist Church **Edwards Church** El Bethel Assembly of God Church Evangelical Bible Church Faith Church Faith Gospel Church Faith United Church of Christ Faith United Methodist Church First Baptist Church First Bible Missionary Church First Christian Church First Church of Christ First Church of the Nazarene First Presbyterian Church Freedom Assembly of God Church Friends Church Full Gospel Lighthouse (historical) Gethsemane Church Good News Center **Gospel Mission Temple** Grace Brethren Church Grace Church Grace Evangelical Church Grace Lutheran Church Grace United Methodist Church Grand Avenue Church (historical) Grand Church Grandview Baptist Church Greater Faith Baptist Church Harrison Gospel Church Harvest Time Family Worship Heritage Free Will Baptist Church High Point Bible Chapel Hillcrest Church Holy Cross Lutheran Church Holy Family Church House of the Lord Mission Immanuel Church Immanuel Church (historical) Jerusalem Temple Apostolic Church Kimberly Road Church of Christ Kingdom Hall Jehovahs Witnesses Lamb of God Lutheran Mission Lutheran Church East Side Marantha Church of God

No Address in Data No Address in Data

Place of Worship Place of Worship

Playground

Playground

Playground

Playground

School

School

School

School

School

Recovery Housing

Recovery Housing

McClellan Heights United Church No Address in Data (historical) Messiahs Temple Metropolitan Community Church Mount Olive Church New Hope Baptist Church New Life Baptist Church New Testament Baptist Church Newcomb Memorial Church Northpark Church of God Northside Church Our Lady of Victory Church Pentecostal Apostolic Faith Church Pentecostal Church of God Prince of Peace Lutheran Church **Progressive Church** Quad Cities Vinevard Christian Church Quint City Baptist Temple **Ridgeview Church Risen Christ Lutheran Church River Valley Community Church** Sacred Heart Cathedral Saint Albans Church Saint Alphonsus Church Saint Andrews Church Saint Anthonys Church Saint Anthonys Church (historical) Saint Johns United Methodist Church Saint Joseph Church Saint Marks Church Saint Marys Church Saint Mathews Lutheran Church Saint Pauls Church Salvation Army (historical) Seventh Day Adventist Church Sovereign Grace Church Spiritualist Harmony Church Streetfire Gospel Church **Temple Baptist Church Temple Emanuel** The Church of God of Prophecy The Church of Jesus Christ of Latter Day Saints Third Missionary Baptist Church Trinity Episcopal Cathedral Unitarian Church Victory Baptist Church Vietnamese Baptist Church West Park Church Westside Assembly of God Church Word of Faith Tabernacle Church Zion Lutheran Church Belle of the Bends Gabe's Playground Mother Goose Land 66 Playgrounds **Quad Cities Sober Living** Unity House of Davenport Adams Elementary School **Buchanan Elementary School** Central High School Children's Village At Hoover Children's Village Hayes

No Address in Data 104 E Central Park Ave, Davenport, IA 808 W 8th St #806, Davenport, IA 3029 N Division Street, Davenport, IA, 52804 4515 N. Fairmount, Davenport, IA, 52806 1120 Main St, Davenport, IA, 52803 1002 Spring Street, Davenport, IA, 52802 622 S. Concord St, Davenport, IA, 52802

School Section 8 Housing Shelter Shelter Soccer Field

Soccer Field SUD or Gambling Treatment Center Tennis Court

Tennis Court

Children's Village West **Eisenhower Elementary School** Fillmore Elementary School Frank L Smart Intermediate Garfield Elementary School Harrison Elementary School Hayes Elementary School Jackson Elementary School Jefferson Elementary School Madison Elementary School McKinley Elementary School Mid City High Monroe Elementary School North High School Sudlow Intermediate Truman Elementary School Washington Elementary School West High School Williams Intermediate Wilson Elementary School Wood Intermediate All Saints Catholic School Assumption High School John F Kennedy Cath Sch St Paul The Apostle School Trinity Lutheran School Brady Village **Castlewood Apartments** Edgewater On Third **Emeis Park Apartments** Fairmount Pines Luther Crest Spring Village The Heritage Vera French Commons Westview Terrace Humility of Mary Shelter, Inc. The Salvation Army of The Quad Cities 12 Soccer Fields

9 Soccer Fields Center for Behavioral Health Iowa, Inc. Centers for Alcohol And Drug Services, Inc. (CADS) Centers for Alcohol And Drug Services, Inc. (CADS) Centers for Alcohol And Drug Services, Inc. (CADS) Family Counseling & Psychology Center, PC **Rosecrance Jackson Centers** Vera French Community Mental Health Center Vera French Community Mental Health Center Vera French Community Mental Health Center 6 Tennis Courts

14 Tennis Courts

1757 West 12th Street, Davenport, IA, 52804 2827 Jersey Ridge Rd, Davenport, IA, 52803 7307 N Pacific, Davenport, IA, 52806 1934 W 5th St, Davenport, IA, 52802 902 E 29th St, Davenport, IA, 52803 1032 W 53rd St, Davenport, IA, 52806 622 S Concord St, Davenport, IA, 52802 1307 Wisconsin, Davenport, IA, 52804 1027 Marquette St, Davenport, IA, 52804 116 E Locust St, Davenport, IA, 52803 1716 Kenwood Ave, Davenport, IA, 52803 3801 Marguette Street, Davenport, IA, 52806 1926 W 4th St, Davenport, IA, 52802 626 W 53rd St. Davenport, IA, 52806 1414 E Locust St, Davenport, IA, 52803 5506 N Pine, Davenport, IA, 52806 1608 E Locust St. Davenport, IA, 52803 3505 W Locust St, Davenport, IA, 52804 3040 N Division, Davenport, IA, 52804 2002 N Clark St, Davenport, IA, 52804 5701 N Division, Davenport, IA, 52806 1926 Marquette St, Davenport, IA, 52627 1020 W Central Park Ave, Davenport, IA, 52804 1627 W 42nd St, Davenport, IA, 52806 1007 E Rusholme St, Davenport, IA, 52803 1122 W Central Pk Ave, Davenport, IA, 52804 1928 E 38th St, Davenport, IA, 52807 2130 Emerald Dr, Davenport, IA, 52804 401 W 3rd St, Davenport, IA, 52801 1731 Emerald Dr, Davenport, IA, 52804 3525 W 42nd St, Davenport, IA, 52806 5430 N Gaines St, Davenport, IA, 52806 3320 Spring St, Davenport, IA, 52807 501 W 3rd St, Davenport, IA, 52801 211 E 37th St, Davenport, IA, 52806 7218 Hillandale Rd, Davenport, IA, 52806 1016 West 5th Street, Davenport, IA, 52802 100 Kirkwood Blvd, Davenport, IA, 52801 Davenport, Scott County, Iowa, 52806, United States Scott County, Iowa, 52807, United States Ste. 400, 3811 North Harrison Street, Davenport, IA, 52806, United States 1519 East Locust St, Davenport, IA, 52803, United States 1523 S. Fairmount, Davenport, IA, 52808, United States 4230 11th St., Rock Island, IL, 61201, United States 303 18th Street, Rock Island, IL, 61201, United States Ste. 200 N, 2322 E. Kimberly Road, Davenport, IA, 52807, United States 1411 Brady Street, Davenport, IA, 52804, United States 1441 W Central Park Ave, Davenport, IA, 52804, United States 808 N. Harrison St., Davenport, IA, 52803, United States Davenport, Scott County, Iowa, 52802, United States Davenport, Scott County, Iowa, 52803, United States

Tennis Court	19 Tennis Courts	Davenport, Scott County, Iowa, 52804, United States
Tennis Court	23 Tennis Courts	Davenport, Scott County, Iowa, 52806, United States
Tennis Court	11 Tennis Courts	Davenport, Scott County, Iowa, 52807, United States
Tennis Court	1 Tennis Court	Scott County, Iowa, 52806, United States
VA Hospital or Clinic	Community Resource and Referral Center - Davenport	415 N Perry St, Davenport, IA 52801
VA Hospital or Clinic	Oakdale Cemetery Soldiers' Lot	2501 Eastern Ave, Davenport, IA 52803
VA Hospital or Clinic	Quad Cities VA Clinic	2826 W Locust St, Ste A, Davenport, IA 52804
Outdoor Volleyball Court	6 Outdoor Volleyball Courts	Davenport, Scott County, Iowa, 52803, United States
Outdoor Volleyball Court	5 Outdoor Volleyball Courts	Davenport, Scott County, Iowa, 52804, United States
Outdoor Volleyball Court	7 Outdoor Volleyball Courts	Davenport, Scott County, Iowa, 52806, United States
Outdoor Volleyball Court	2 Outdoor Volleyball Courts	Davenport, Scott County, Iowa, 52807, United States
Outdoor Volleyball Court	4 Outdoor Volleyball Courts	Scott County, Iowa, 52804, United States
Outdoor Volleyball Court	1 Outdoor Volleyball Court	Scott County, Iowa, 52806, United States
Workforce Development	lowaWORKS Davenport	1801 E Kimberly Rd, Ste A, Davenport, IA
Office	•	52807
YMCA	North Family YMCA	624 W 53rd St, Davenport, IA 52806
YMCA	R. Richard Bittner Downtown YMCA	630 E 4th St, Davenport, IA 52801
YMCA	Utica Ridge YMCA	4885 Utica Ridge Rd, Davenport, IA 52807
YMCA	West Family YMCA	3503 W Locust St, Davenport, IA 52804