


# **Recovery Readiness Assessment: Cedar Falls**

September, 2024



Report provided to the Iowa Department of Health and Human Services

This project is supported by State Opioid Response funds through the Iowa Department of Health and Human Services, Bureau of Substance Use (IowaHHS) via a subaward from the Substance Abuse and Mental Health Services Administration (SAMHSA) of the U.S. Department of Health and Human Services (HHS). The contents are those of the author(s) and do not necessarily represent the official views of, nor an endorsement by, IowaHHS, SAMHSA/HHS, or the U.S. Government.

# **Table of contents**

Overview	. 2
Vhat is a Recovery-Ready Community?	. 2
What is Recovery Readiness?	. 3
Vhat is a Recovery Community Organization?	. 3
s Your Community Recovery Ready?	. 4
Vhat Are the Resources in Your Community?	. 5
SAMHSA Dimensions of Recovery Resources	
Which Neighborhoods in Your Community Need Additional Health Resources and Support?	
Substance Use Vulnerability	
Appendix 1: Data Used in this Report	. 18
Appendix 2: Mutual Aid Meetings Near Cedar Falls	. 19
Appendix 3: Resources Near Cedar Falls	. 20

#### **Overview**

At the request of the lowa Department of Health and Human Services, Bureau of Substance Use, the Public Science Collaborative (PSC) developed community-specific reports to support recovery efforts in lowa. Recognizing the need to strengthen substance use recovery efforts throughout the state, we identified a large number of existing recovery-oriented resources in Cedar Falls, which we describe and map in the following pages. We developed additional maps to identify at-risk neighborhoods that will benefit from targeted health interventions and additional community resources. For additional questions or information about this report, the data tools described, or the Public Science Collaborative, please reach out to the principal investigators of this study, Dr. Shawn Dorius at sdorius@iastate.edu, or Dr. Cassandra Dorius at cdorius@iastate.edu.

In this report, we define recovery and recovery-ready communities and describe some of the recovery organizations that are emerging across lowa. We then describe the recovery resources that we collected for your community, providing summary information about where your community has strength and where its resource base can look to grow in the future. We then show you how your community recovery services and resources align with the Substance Abuse and Mental Health Administration (SAMHSA) categories of recovery and where those resources are in your community. We also classified your community assets according to the Centers for Disease Control's social determinants of health framework, which can be useful as you think holistically about the health and well-being of people living there.

We have added two other sets of data and maps in this report that might be helpful in your recovery readiness planning. The first is a set of maps that identify substance use vulnerability for census tracts in your community. These can be helpful in knowing what kinds of substances people are most likely to be recovering from in your community, where to marshal resources and efforts to support at-risk neighborhoods, and where to plan events that meet people where they are. A second set of data and maps project neighborhood-level scores for a community health index that measures the social determinants of health problems. This index is designed to help practitioners and local community groups better understand neighborhoods that could use extra support, resources, and investments to improve the health and well-being of individuals and families.

## What is a Recovery-Ready Community?

#### What is Recovery?

The Iowa Department of Health and Human Services and the Substance Abuse and Mental Health Services Administration (SAMHSA) use the following working definition:

"A process of change through which individuals improve their health and wellness, live a self-directed life, and strive to reach their full potential."

A second useful definition of recovery that has influenced the PSC approach to recovery community readiness was developed by Bill White:

"Recovery is the experience through which individuals, families, and communities impacted by severe alcohol and other drug (AOD) problems utilize internal and external resources to voluntarily resolve these problems, heal the wounds inflicted by AOD-related problems, actively manage their continued vulnerability to such problems, and develop a healthy, productive, and meaningful life."

Common to both definitions is that recovery is not a state or moment in life, but a process of moving toward better health in an actively managed and self-directed way. Recovery takes time and often involves not just the individual, but family and community. For this reason, the external resources noted in the White definition are what motivate our emphasis on recovery-ready communities. Resources outside of the individual, including housing, transportation, recreation, alcohol advertising, and schools, can lead to an early onset of recovery, longer recovery, and more stable recovery. One way these external resources contribute to recovery is through their impact on individual recovery capital. If we knew which resources were most helpful to long-run recovery, we could target towns and cities with large stocks of 'recovery resources' to grow Recovery Community Centers.

#### What is Recovery Readiness?

A recovery-ready community provides a comprehensive and supportive environment for individuals recovering from substance use disorders (SUD). This includes a continuum of care that spans prevention, treatment, and long-term recovery support. Key elements include accessible healthcare, peer support networks, educational and employment opportunities, harm reduction services, anti-stigma initiatives, and a sense of purpose. By fostering collaboration among community members, institutions, and policymakers, a recovery-ready community aims to create a nurturing ecosystem that promotes sustained recovery and overall well-being.

In lowa, a recovery-ready community supports multiple recovery pathways, meets the needs of its recovery population, is integrated and coordinated across the formal and informal recovery-oriented system of care, and has a vibrant recovery culture.

## What is a Recovery Community Organization?

Recovery organizations are groups or institutions that support individuals recovering from substance use disorders. While recovery organizations come in many forms, they share a common commitment to providing a range of services and resources to help people sustain their recovery, improve their health and well-being, and reintegrate into society. Most community-based recovery organizations will offer some form of peer support, either in the form of peer support specialists, recovery coaches, or mutual aid meetings, and a range of activities and services to grow community and connection among people in recovery. These organizations also offer a substance-free environment where all are welcome and people in recovery can receive guidance in daily living activities such as finding stable housing, a job, volunteer opportunities, recreation and social groups, and linkages to legal support, for example. A few of the most well-known recovery organizations include:

- Recovery Houses: These are safe, substance-free living environments that support people in recovery from substance use disorders. Most recovery houses provide a structured and supportive community where residents can focus on their recovery journey and live among other people in recovery. Oxford Houses are among the most well-known recovery residences.
- Recovery Community Centers: These centers are free, universal access physical spaces that offer a variety
  of services to support individuals in recovery. A typical recovery community center will host mutual aid meetings, maintain a network of local recovery coaches, engage in community advocacy for people in recovery,
  and coordinate life-skills training, social activities, employment assistance, housing assistance, and linkages
  to educational resources. They will also coordinate with first responders, parole officers, and emergency departments to support people with substance use disorders.
- Recovery Cafes: These community spaces bring people in recovery together, providing a space to socialize
  with other people in recovery, support one another, and engage in service. Cafés often provide free hot meals,
  beverages, and other basic needs to support people in recovery. They might also offer peer support and other
  activities in a welcoming, substance-free environment. The Recovery Café Network<sup>1</sup> is a good starting place
  to learn more.
- Recovery High Schools and Collegiate Recovery Programs: These educational institutions provide a supportive environment for students in recovery, helping them achieve academic success while maintaining their sobriety. They do this in much the same way as community centers and cafes, by offering peer support, community, and recovery-focused activities. Iowa currently has three collegiate recovery programs.

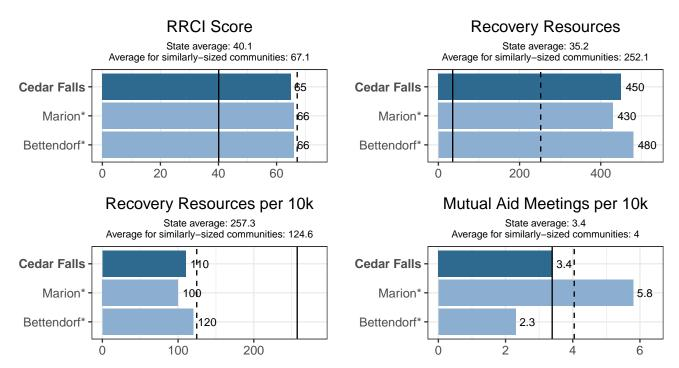
<sup>&</sup>lt;sup>1</sup>https://recoverycafenetwork.org/

## Is Your Community Recovery Ready?

We consulted scientific literature on substance use recovery and engaged key stakeholders, including people in recovery and individuals from around the country and in Iowa who work directly with recoverees. From these efforts, we identify 24 categories of community-based recovery resources and services. Collecting all of that data for each of Iowa's cities and towns yielded a total of nearly 40,000 community resources that support recovery. We mapped and analyzed these resources to identify a short list of 'Recovery Ready' communities across the state, culminating in the first-of-its-kind index: The Recovery Ready Community Index (RRCI).

The RRCI is comprised of three sub-indices: total number of resources, total resources per 10,000 population, and total mutual aid meetings per 10,000 population (the first two categories include all resources except mutual aid meetings). A community's score is calculated by its percentile rank among all lowa communities. For instance, the community with the most resources has a total resources percentile score of 99, while the one with the fewest has a score of 0. A community's overall recovery readiness score is the average of its percentile ranking across each of the three sub-indices. The Public Science Collaborative designed and created a public-facing, interactive dashboard that allows people to for further explore the RRCI, compare recovery readiness scores, and evaluate communities.

Figure 1 below displays recovery resources in Cedar Falls compared to the two lowa cities most similar in population, Marion and Bettendorf, as well as the state average and average for cities in a similar population group (10,000 - 49,999).



- \* The lowa cities most comparable to Cedar Falls by population are Marion and Bettendorf.
- \*\* The solid vertical line represents the average for all 944 communities in Iowa and the dashed vertical line represents the average for Iowa communities with populations of 10,000 49,999 people.

Figure 1: Recovery Resources in Cedar Falls

Cedar Falls ranks 20th of 31 on the RRCI in its size category (10,000 - 49,999). In the same population group, Cedar Falls ranks 4th in total resources, 20th in resources per 10,000 people, and 14th in mutual aid meetings per 10,000 people.

In addition to the RRCI, a community might also consider resource diversity. That is, whether Cedar Falls has a wide range of types of resources to support multiple pathways to recovery. On this measure, Cedar Falls has 15 types of non-meeting resources, compared to the average of 13.7 for cities with a population of 10,000 - 49,999.

<sup>&</sup>lt;sup>2</sup>https://publicsciencecollaborative.shinyapps.io/RRCI/

## What Are the Resources in Your Community?

Overall, Cedar Falls has 22 mutual aid meetings and 307 non-meeting recovery resources non-meeting recovery resources. The tables below include data about the specific kinds of mutual aid meetings and other recovery resources available in your community. Appendices 2 and 3 have a full list of these resources. Following the tables, we have prepared maps that break up the data into categories of similar types of resources and show where resources are located in Cedar Falls. These maps can be used to help identify areas that already have plentiful recovery resources and those that have limited resources and may need additional support.

Table 1: Types of Mutual Aid Meetings in Cedar Falls

Meeting Type	Total Meeting Locations	Total Meetings
Alcoholics Anonymous	10	18
Al-Anon	3	3
Celebrate Recovery	1	1

Table 2: Types of Recovery Resources in Cedar Falls

Resource Type	Total Resources
Public Park	62
Place of Worship	44
Playground	38
Childcare Provider	37
Baseball/Softball Diamond	19
Outdoor Basketball Court	18
Tennis Court	16
School	12
Outdoor Volleyball Court	11
Pickleball Court	10
Soccer Field	8
Football Field	7
Lake	6
Other Sports Facilities	5
Drug Drop-off Site	3
MAT Site	3
Section 8 Housing	3
College or University	1
Hospital	1
Library	1
Mental & Behavioral Health Center	1
SUD or Gambling Treatment Center	1

#### **SAMHSA Dimensions of Recovery Resources**

As defined by SAMHSA, recovery is "A process of change through which individuals improve their health and wellness, live self-directed lives, and strive to reach their full potential." Because recovery is holistic and can look different for everybody, the SAMHSA Dimensions of Recovery listed below help identify the different parts of life and the different resources that are useful in supporting recovery. The following maps identify resources in Cedar Falls that fit into each of those dimensions of recovery.

The SAMHSA Dimensions of Recovery include (Click here for more information<sup>3</sup>):

- **Community** (Peer Support–Specialists and Coaches, Recovery Organizations–Community and Collegiate, Mutual Aid Meetings, Libraries, Parks and Playgrounds, Lakes and Beaches, Trails, Sports Facilities)
- **Health** (Access Centers, Drug Drop Off Sites, Hospitals and Clinics, MAT Sites, Mental & Behavioral Health Centers, SUD and Gambling Treatment Centers, YMCA Gyms)
- **Home** (Childcare Providers, Recovery Housing, Section Eight Housing, Shelters, Intimate Partner Violence Programs)
- Purpose (Workforce Development Offices, Colleges and Universities, K-12 Schools, Places of Worship)

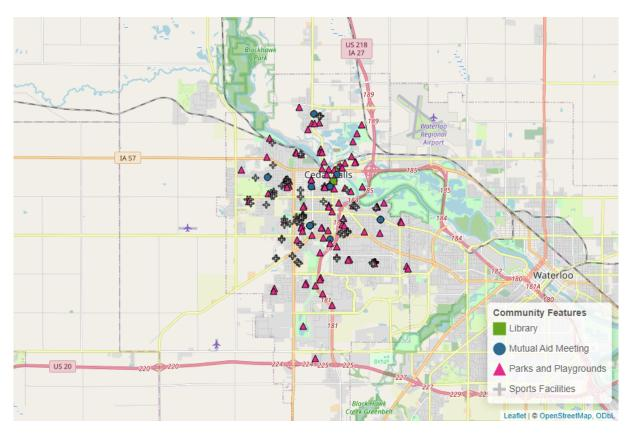


Figure 2: Community Resources in Cedar Falls

<sup>&</sup>lt;sup>3</sup>https://www.samhsa.gov/find-help/recovery

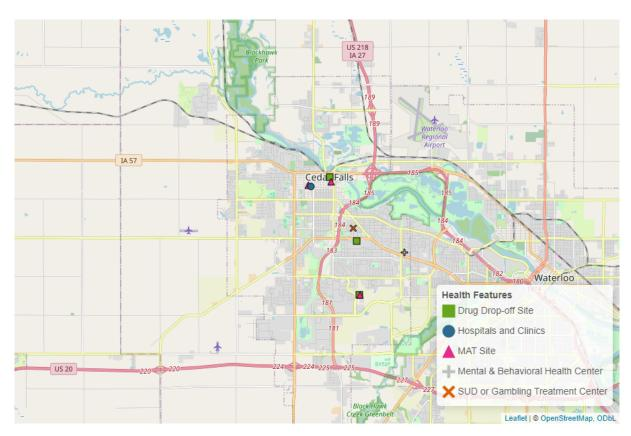


Figure 3: Health Resources in Cedar Falls

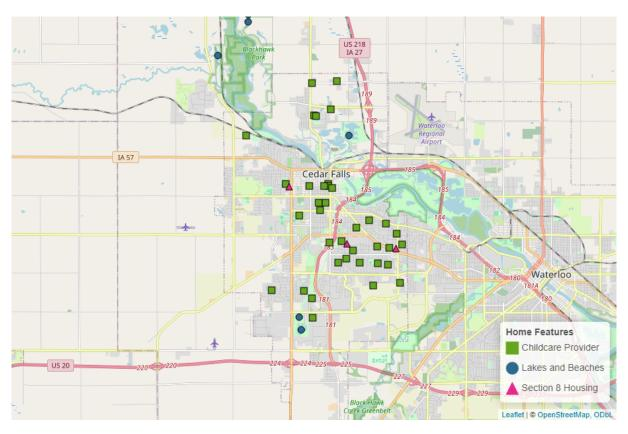


Figure 4: Home Resources in Cedar Falls

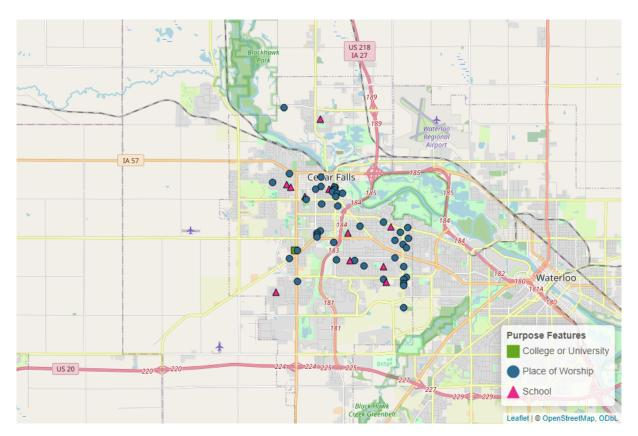


Figure 5: Purpose Resources in Cedar Falls

#### **Social Determinants of Health Recovery Resources**

The Social Determinants of Health is an established framework for thinking about the conditions of a person's life that contribute to their overall well-being. For example, a family that living in an area with limited resources supporting families and children (such as childcare providers and parks or playgrounds) may experience other struggles as a result, like increased transportation costs that place stressors on a family's finances. These maps can also be used in conjunction with the population data in the next section to help identify vulnerable populations and neighborhoods. Neighborhoods with health and substance use vulnerabilities may need greater access to specific supporting resources.

The SDOH categories include (Click here for more information<sup>4</sup>):

- Health Care Access and Quality (Access Centers, Drug Drop Off Sites, Hospitals and Clinics, MAT Sites, Mental & Behavioral Health Centers, SUD and Gambling Treatment Centers)
- Social and Community Context (Peer Support–Specialists and Coaches, Recovery Organizations–Community and Collegiate, Intimate Partner Violence Programs, Mutual Aid Meetings, Places of Worship)
- **Neighborhood and Built Environment** (Libraries, Parks and Playgrounds, YMCA Gyms, Lakes and Beaches, Trails, Sports Facilities)
- Education Access and Quality (Colleges and Universities, K-12 Schools)
- Economic Stability (Childcare Providers, Recovery Housing, Section Eight Housing, Shelters, Workforce Development Offices)

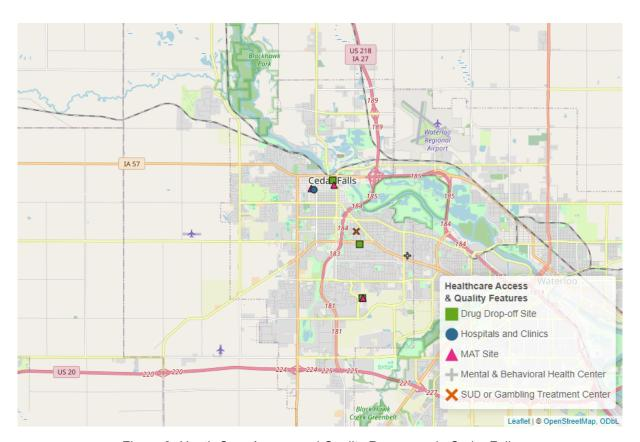


Figure 6: Heath Care Access and Quality Resources in Cedar Falls

<sup>&</sup>lt;sup>4</sup>https://health.gov/healthypeople/priority-areas/social-determinants-health

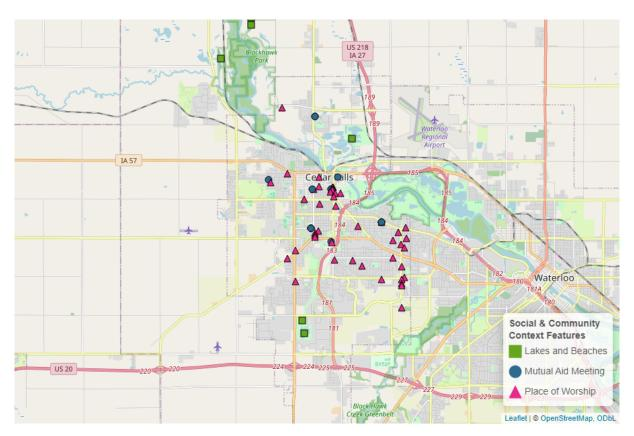


Figure 7: Social and Community Context Resources in Cedar Falls

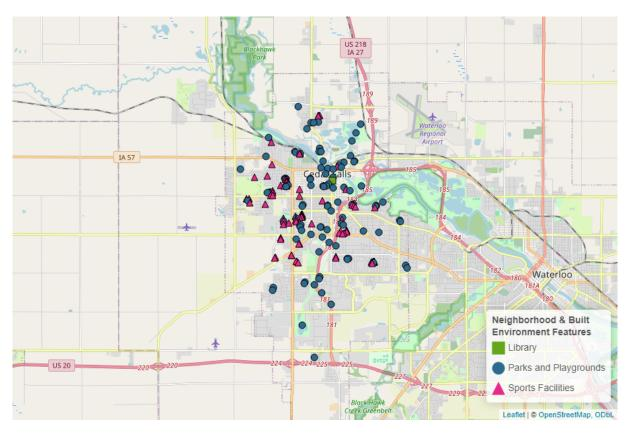


Figure 8: Neighborhood and Built Environment Resources in Cedar Falls

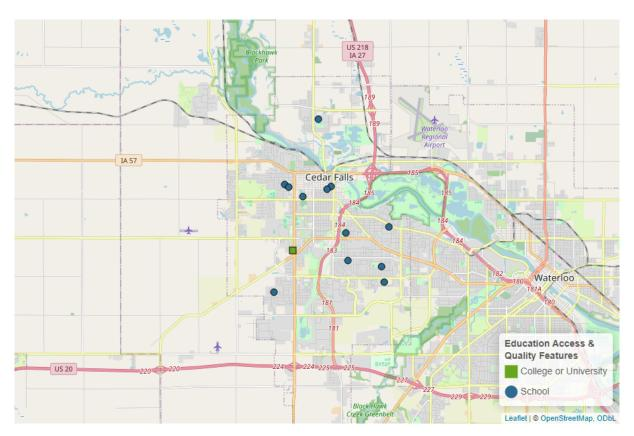


Figure 9: Education Access and Quality Resources in Cedar Falls

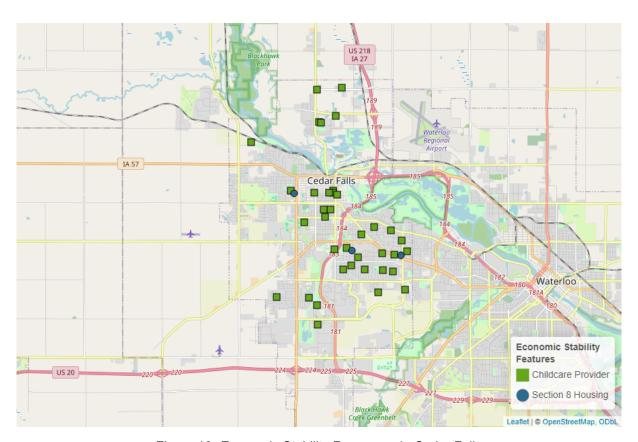


Figure 10: Economic Stability Resources in Cedar Falls

# Which Neighborhoods in Your Community Need Additional Health Resources and Support?

#### Substance Use Vulnerability

The Public Science Collaborative has developed data resources to help community organizations, local governments, and public health practitioners resources more effectively target substance use prevention, treatment, and recovery interventions to the places in greatest need. Geographic 'hot spots' identify places where local residents are at exceptionally high risk for substance use disorder. We estimated statistical models using administrative data from the Treatment Episode Admissions Dataset (TEDS-A) and the National Survey of Drug Use and Health (NSDUH) to measure significant relationships between substances of misuse and socio-demographic characteristics known to affect health equity and substance use vulnerability. These maps use Census Bureau estimates of these same neighborhood characteristics, by census tract, to create indexes for each substance. Once mapped, these data help us to identify places with especially high concentrations of at-risk characteristics that need targeted resources to reduce health inequities. You can explore the maps interactively and learn more about the underlying models on PSC's dashboard for substance use vulnerability.<sup>5</sup>

Identification of towns and neighborhoods with exceptionally high (or low) risk of harmful use of a specific substance can guide public health outreach efforts and enable more targeted, substance-specific interventions based on known neighborhood risk factors. To assist in this work, the following pages include substance use vulnerability maps for overall substance use, opioids, methamphetamine, heroin, alcohol, cannabis, cocaine, and benzodiazepines.

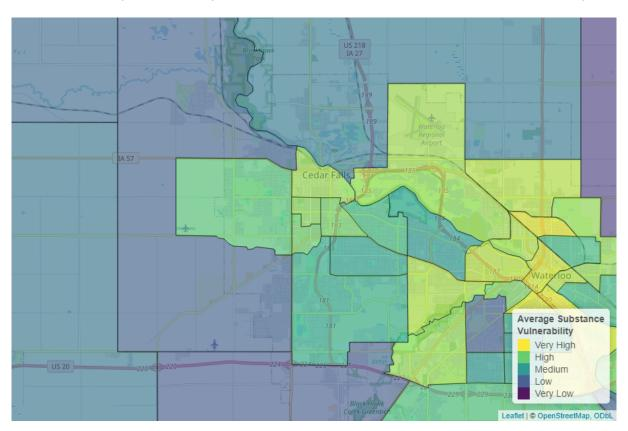


Figure 11: Overall Substance Use Vulnerability in Cedar Falls

Overall substance use vulnerability varies by neighborhood in Cedar Falls, but is generally higher than other communities in lowa. Due to neighborhood vulnerability, specific neighborhoods may benefit from a targeted approach rather than community-wide efforts. Community-wide vulnerability was highest for cannabis, and a breakdown for each substance is shown in the figures below.

<sup>&</sup>lt;sup>5</sup>https://publicsciencecollaborative.shinyapps.io/substance\_use\_vulnerability/

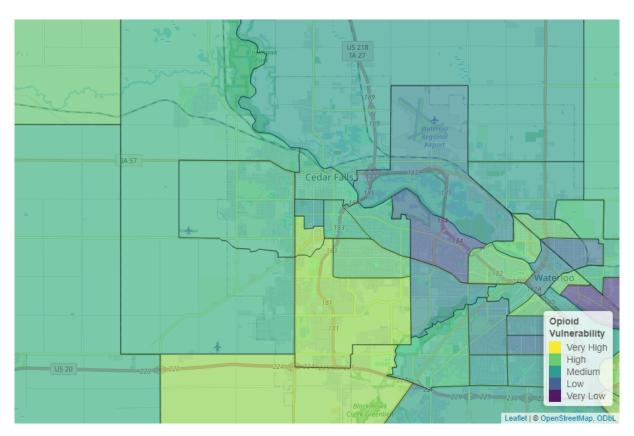


Figure 12: Opioid Vulnerability in Cedar Falls

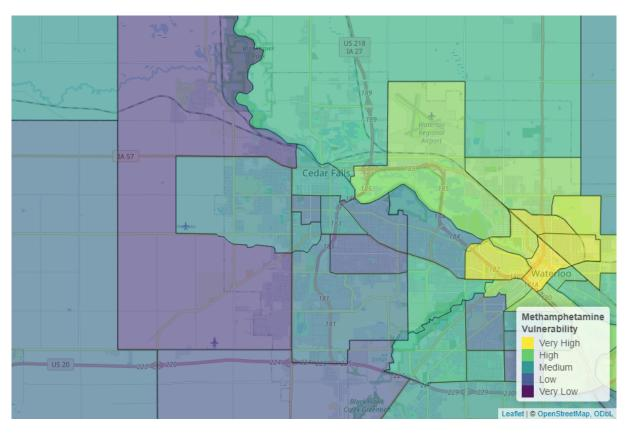


Figure 13: Methamphetamine Vulnerability in Cedar Falls

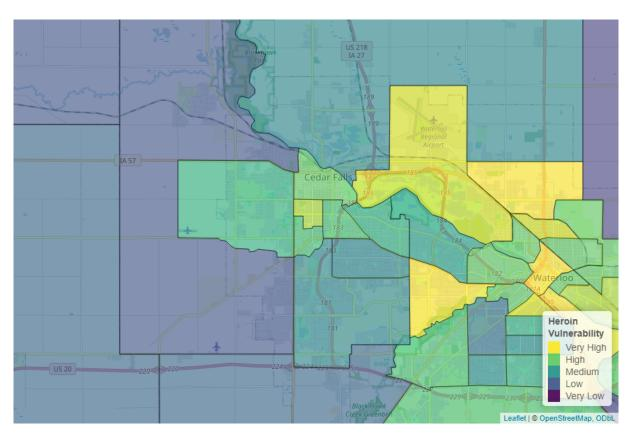


Figure 14: Heroin Vulnerability in Cedar Falls

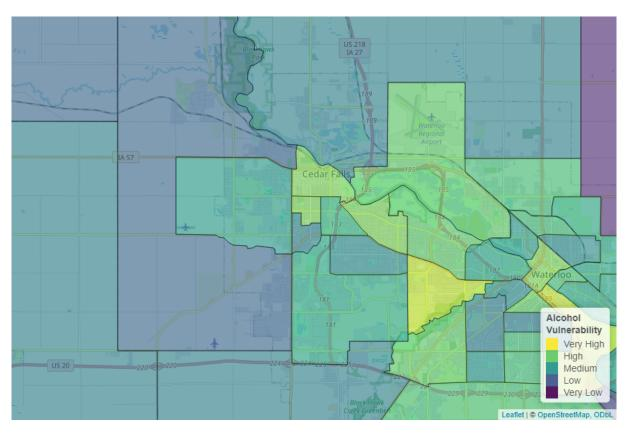


Figure 15: Alcohol Vulnerability in Cedar Falls

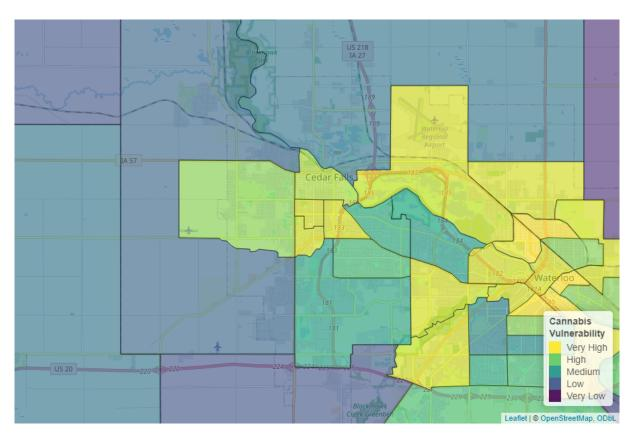


Figure 16: Cannabis Vulnerability in Cedar Falls

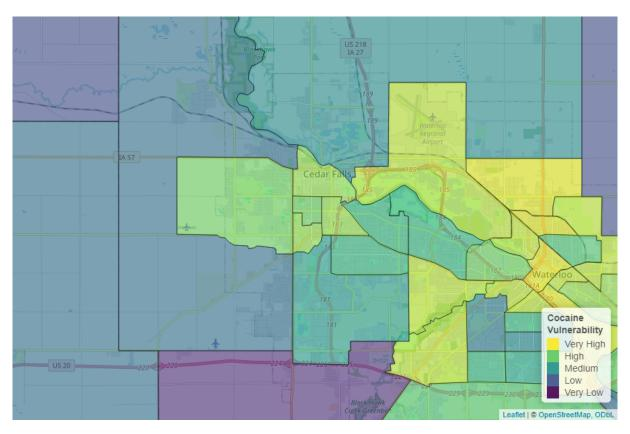


Figure 17: Cocaine Vulnerability in Cedar Falls

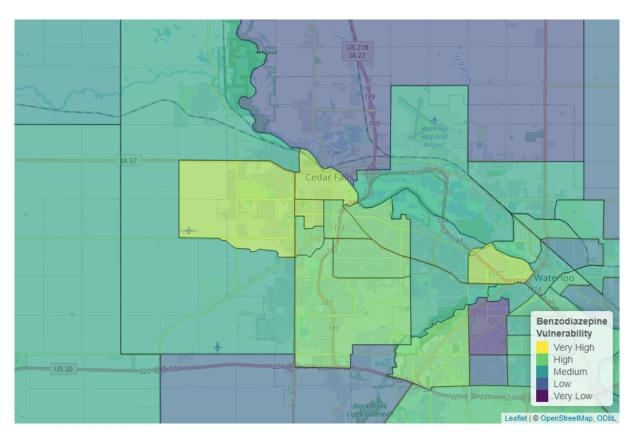


Figure 18: Benzodiazepine Vulnerability in Cedar Falls

#### **Social Determinants of Health**

In addition to the neighborhood vulnerability maps above, the Public Science Collaborative created a neighborhood map to understand health disparities in Cedar Falls that draws on well-established social determinants of health. By social determinants, we refer to social and environmental risks that can affect someone's overall health and well-being. For example, in places with high average levels of education and low unemployment rates, residents tend also to have better overall health (e.g. longer life span and more healthy years of living). In places where average incomes are low and the rates of single parenting are high, people often have worse health, including higher death rates due to overdose and fewer healthy days. Knowing something about where the social determinants of health support well-being and where their scarcity decreases well-being can help local community organizations and governments to target better investments to reduce health disparities between neighborhoods. You can interactively explore social determinants of health across the state and look at individual components on PSC's SDOH Dashboard.<sup>6</sup>

Our index of social determinants of health looks at overall health vulnerability, education, health insurance coverage, English proficiency, unemployment, and poverty. According to the social determinants we considered, poverty is the biggest risk factor for poor health in Cedar Falls. Overall, health risks in Cedar Falls are about equal to the average for communities in lowa.

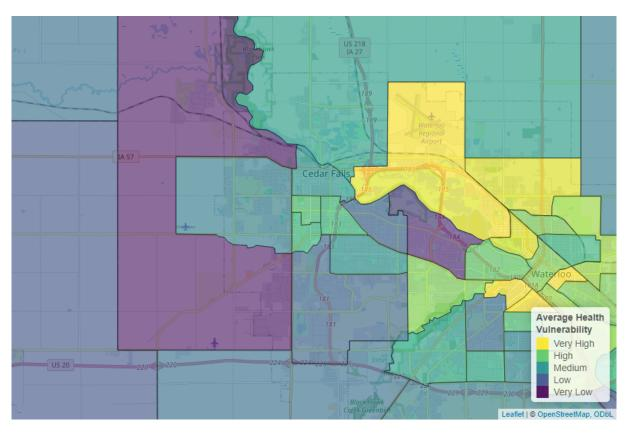


Figure 19: Overall Health Vulnerability in Cedar Falls

<sup>&</sup>lt;sup>6</sup>https://publicsciencecollaborative.shinyapps.io/sdoh/

### **Appendix 1: Data Used in this Report**

The data used in this report is a variety of recovery, community, and well-being resources that can be useful to individuals in recovery. To collect this data, we used various public resources, including government agencies and recovery websites. The data sources can be found in the table below. Our collection of data may not cover every single resource in lowa, but it represents the primarily publicly available data found through our research and following the advice of substance use experts and researchers. This data was acquired through several means, including simple downloads, manual data entry, computer reading of PDF files, scraping websites, and utilization of APIs. There are also several resource finder tools to help find a specific resource in an area, including the Recovery Resource Finder, Well-Being Resource Finder, and Physical Activity Resource Finder.

Table 3: Recovery Data Sources

Resource Type	Source
Beach	Iowa DNR
Library	Institute of Museum and Library Services
Playground	OpenStreetMap
Public Park	OpenStreetMap
Trail	OpenStreetMap
Outdoor Basketball Court	OpenStreetMap
Football Field	OpenStreetMap
Soccer Field	OpenStreetMap
Baseball/Softball Diamond	OpenStreetMap
Tennis Court	OpenStreetMap
Pickleball Court	OpenStreetMap
Outdoor Volleyball Court	OpenStreetMap
Other Sports Facilities	OpenStreetMap
Family Support Specialist	Wellpoint Peer Support Inventory
Mutual Aid Meeting	Various Websites
Peer Support Provider	Wellpoint Peer Support Inventory
Recovery Organizations (Community and Collegiate)	Manual Addition
SUD Recovery Coach	Wellpoint Peer Support Inventory
Lake	Iowa DNR
Access Center	Manual Addition
Drug Drop-off Site	Iowa Geodata
Hospital	Iowa Medicaid Provider Search
MAT Site	SAMHSA
Mental & Behavioral Health Center	Iowa DHHS
Rural Health Clinic	Iowa Association of Rural Health Clinics
SUD or Gambling Treatment Center	Iowa DHHS
VA Hospital or Clinic	U.S. Department of Veterans Affairs
YMCA	Heartland YMCA Alliance
Childcare Provider	Iowa DHHS
Recovery Housing	Iowa DHHS
Section 8 Housing	U.S. Department of Housing and Urban Development
Shelter	Homeless Shelters Directory
Intimate Partner Violence Program	Iowa Coalition Against Domestic Violence
Workforce Development Office	Iowa Workforce Development
College or University	Wikipedia
School	lowa Department of Education
Place of Worship	ExpertGPS.com
State Park	lowa DNR

<sup>&</sup>lt;sup>7</sup>http://public-science.org/recoveryresources

<sup>&</sup>lt;sup>8</sup>http://public-science.org/communityresources

<sup>&</sup>lt;sup>9</sup>http://public-science.org/physicalactivity

# **Appendix 2: Mutual Aid Meetings Near Cedar Falls**

Table 4: Mutual Aid Meetings in Cedar Falls

Meeting Type	Group	Address	Weekly Meeting #
Alcoholics Anonymous	AA Grapevine Meeting	7401 University Ave, Cedar Falls, IA 50613, USA	1
Alcoholics Anonymous	Beginner's on the Hill	1019 W 23rd St, Cedar Falls, IA 50613, USA	1
Alcoholics Anonymous	Cedar Heights	2015 Rainbow Dr, Cedar Falls, IA 50613, USA	1
Alcoholics Anonymous	Come As You Are	200 State St, Cedar Falls, IA 50613, USA	1
Alcoholics Anonymous	Keep It Simple	715 College St, Cedar Falls, IA 50613, USA	1
Alcoholics Anonymous	Miner	2513 Center St, Cedar Falls, IA 50613, USA	9
Alcoholics Anonymous	Serenity Seekers	718 Clay St, Cedar Falls, IA 50613, USA	1
Alcoholics Anonymous	Sunrise Group	2015 Rainbow Dr, Cedar Falls, IA 50613, USA	1
Alcoholics Anonymous	We Are Not Saints	1019 W 23rd St, Cedar Falls, IA 50613, USA	1
Alcoholics Anonymous	Women on Wednesdays	718 Clay St, Cedar Falls, IA 50613, USA	1
Al-Anon	Cedar Falls AFG	2513 Center St, Cedar Falls, IA, 50613, USA	1
Al-Anon	Cedar Falls Literature Study AFG	1019 W 23rd St, Cedar Falls, IA, 50613, USA	1
Al-Anon	Serenity Seekers Step Study AFG	2015 Rainbow Dr, Cedar Falls, IA, 50613, USA	1
Celebrate Recovery	Cedar Falls Christian Church	2727 W. 4th Street, Cedar Falls, Iowa 50613 United States	1

# **Appendix 3: Resources Near Cedar Falls**

Table 5: Recovery Resources in Cedar Falls

Resource Type	Name	Address
Baseball/Softball Diamond	Robinson-Dresser Sports Complex	Cedar Falls, Black Hawk County, Iowa, 50613, United States
Baseball/Softball Diamond	18 Baseball/Softball Diamonds	Cedar Falls, Black Hawk County, Iowa, 50613, United States
Outdoor Basketball Court	18 Outdoor Basketball Courts	Cedar Falls, Black Hawk County, Iowa, 50613, United States
Childcare Provider	A to Z Learning Center & Daycare-University Ave	4828 University Ave, Cedar Falls, IA, 50613
Childcare Provider	Ali's Daycare	3003 Tucson DR, Cedar Falls, IA, 50613
Childcare Provider	Ashley Anderson-Murphy	1409 Clay ST, Cedar Falls, IA, 50613
Childcare Provider	Bear Care Child Care	322 Joanne ST, Cedar Falls, IA, 50013
Childcare Provider	Betty Gruver	415 Bergstrom BLVD, Cedar Falls, IA, 50613
Childcare Provider	Blessed Beginnings School-Age	3001 S Main ST, Cedar Falls, IA, 50613
Childcare Provider		1715 Tremont ST, Cedar Falls, IA, 50013
Childcare Provider	Brandy Rolf	
	Brittany Muehling	2704 Alameda ST, Cedar Falls, IA, 50613
Childcare Provider	Bruna Howard	1208 Amelia DR, Cedar Falls, IA, 50613
Childcare Provider	Cedar Valley Preschool & Child Care Center	724 Lantz Ave, Cedar Falls, IA, 50613
Childcare Provider	Christina Gass	1623 Madison ST, Cedar Falls, IA, 50613
Childcare Provider	Circle of Care-St Patrick Catholic School	615 Washington St, Cedar Falls, IA, 50613
Childcare Provider	Clover Patch Day Care	802 Main St, Cedar Falls, IA, 50613
Childcare Provider	Community United Child Care Centers-Nordic Drive	5109 Nordic DR, Cedar Falls, IA, 50613
Childcare Provider	Community United Child Care Centers-Valley Park	1026 E Seerley BLVD, Cedar Falls, IA, 50613
Childcare Provider	First Kids Preschool and Child Care	718 Clay Street, Cedar Falls, IA, 50613
Childcare Provider	Immanuel Lutheran Preschool	4820 Oster Pkwy, Cedar Falls, IA, 50613
Childcare Provider	Kelli Youngton	103 E Lone Tree RD, Cedar Falls, IA, 50613
Childcare Provider	Kimberly Graves	3922 Veralta DR, Cedar Falls, IA, 50613
Childcare Provider	Learn and Play PS & DCC - Cedar Falls	4710 Cedar Heights DR, Cedar Falls, IA, 50613
Childcare Provider	Lora Retterath	1009 Lilac LN, Cedar Falls, IA, 50613
Childcare Provider	Mary Sink	1936 Maplewood DR, Cedar Falls, IA, 50613
Childcare Provider	Melissa Beebe	1408 Iowa ST, Cedar Falls, IA, 50613
Childcare Provider	Melissa Gray	3816 Winters DR, Cedar Falls, IA, 50613
Childcare Provider	Montessori System School	
Childcare Provider	Orchard Hill Church Preschool	3220 Terrace Dr, Cedar Falls, IA, 50613
Childcare Provider	Prairie Rose Montessori School	3900 Orchard Hill Dr, Cedar Falls, IA, 50613
Childcare Provider	St John Preschool and Childcare Center	6203 Chancellor DR, Cedar Falls, IA, 50613
Childcare Provider	The Farmstead Preschool Inc	715 College St, Cedar Falls, IA, 50613
Childcare Provider		3603 Skyview Dr, Cedar Falls, IA, 50613
-	UNI Child Development Center	1420 19th St, Cedar Falls, IA, 50614
Children Provider	Y's Kids at Langer	321 W 8th ST, Cedar Falls, IA, 50613
Childcare Provider	Y's Kids at Hansen	616 Holmes DR, Cedar Falls, IA, 50613
Childcare Provider Childcare Provider	Y's Kids at North Cedar YMCA School Age Care at Aldrich	2419 Fern AVE, Cedar Falls, IA, 50613 2526 Ashworth Dr, Cedar Falls, IA, 50613
	Elementary	
Childcare Provider	YMCA School Age Care at Cedar Heights Elem	2417 Rainbow Dr, Cedar Falls, IA, 50613
Childcare Provider	YMCA School Age Care at Orchard Hill Elem	3909 Rownd ST, Cedar Falls, IA, 50613
Childcare Provider	YMCA School Age Care at Southdale Elem	627 Orchard Dr, Cedar Falls, IA, 50613
College or University	University of Northern Iowa	University of Northern Iowa, Cedar Falls, IA,
Drug Drop off Site	Codar Falls Police Department	50613
Drug Drop off Site	Cedar Falls Police Department	220 Clay Street, Cedar Falls, IA, 50613
Drug Drop-off Site	Hy-Vee Pharmacy (1052)	6301 University, Cedar Falls, IA, 50613

Drug Drop-off Site Prairie Parkway Pharmacy Suite 106 5100 Prairie Pkwy, Cedar Falls, IA, Football Field 7 Football Fields Cedar Falls, Black Hawk County, Iowa, 50613, **United States** Mercyone Cedar Falls Medical Center 515 College St, Cedar Falls, la 50613 Hospital Lake Big Woods Lake No Address in Data Black Hawk Park Pond 1 Lake No Address in Data Lake Black Hawk Park Pond 2 No Address in Data North Prairie Lake Lake No Address in Data Lake Railroad Lake (Falls Access S.W.M.A.) No Address in Data Lake South Prairie Lake No Address in Data Library Cedar Falls Public Library 524 Main St, Cedar Falls, IA, MAT Site Dr. Thomas J. Pattee, D.O. Covenant Clinic, 516 South Division Street, Cedar Falls, IA 50613 MAT Site Morgan Christy Huls 409 Washington Street, Cedar Falls, IA 50613 MAT Site Rachel Helen Osweiler, NP 5100 Prairie Parkway, Suite 300, Cedar Falls, IA 50613 Mental & Behavioral Health Basurto Behavioral Health, LLC 3316 Cedar Heights Dr., Cedar Falls, IA Center Other Sports Facilities 5 Other Sports Facilities Cedar Falls, Black Hawk County, Iowa, 50613, **United States** No Address in Data Public Park Avenue of Flags Bessie Streeter Aldrich Park No Address in Data Public Park Big Woods No Address in Data Public Park Public Park Big Woods Lake Recreation Area No Address in Data Public Park Campus Street Park No Address in Data Public Park Central Park No Address in Data Clay Street Park No Address in Data Public Park Comunity Garden Public Park No Address in Data Public Park Country Terrace Park No Address in Data Downtown Square Public Park No Address in Data Public Park El Dorado Heights Park No Address in Data Eldorado Heights Park No Address in Data Public Park Fieldstone Neighboorhood Park No Address in Data Public Park Public Park Firemans Park No Address in Data Public Park Gateway Park No Address in Data Hearst Sculpture Garden No Address in Data Public Park Public Park Holmes Park No Address in Data Public Park Island Park No Address in Data Kiwanis Bluff Park No Address in Data Public Park Kuehns Park No Address in Data Public Park Public Park **Lawther Commons** No Address in Data Public Park Lawther Field No Address in Data Public Park Lincoln Park No Address in Data Lookout Park No Address in Data Public Park Lower Lookout Park No Address in Data Public Park Main Street Cul de Sac 5615 South Main Street, Cedar Falls, IA 50613 Public Park McCollum Path No Address in Data Public Park Neighbors Park No Address in Data Public Park Public Park Nest No Address in Data Public Park Noehren Field No Address in Data Nordic Ridge Park No Address in Data Public Park North Cedar Natural Resource Wetlands No Address in Data Public Park Public Park Orchard Hill Park No Address in Data Public Park Overman Park No Address in Data Public Park Peter Melendy Park No Address in Data Public Park Pfeiffer Park No Address in Data Public Park Place Park No Address in Data Public Park Place To Play Park No Address in Data Pleasant Oaks Park No Address in Data Public Park Policemans Park No Address in Data Public Park Public Park Prairie Lakes Park No Address in Data Public Park River Hills Park No Address in Data

Public Park	Riverfront Park	No Address in Data
Public Park	Robinson-Dresser Sports Complex	No Address in Data
Public Park	Roger Birdsall Memorial Park	No Address in Data
Public Park	Rotary Reserve	No Address in Data
Public Park	Round Park	No Address in Data
Public Park	Sartori Hospital Park	No Address in Data
Public Park	Seerley Park	No Address in Data
Public Park	Southdale Park	No Address in Data
Public Park	Sturgis Park	No Address in Data
Public Park	Tondro Pray Bike Park	No Address in Data
Public Park	Tourist Park	No Address in Data
Public Park	UNI Biology Reserve	No Address in Data
Public Park	UNI Practice Fields	No Address in Data
Public Park	UNI Sport Zone	No Address in Data
Public Park	Ulrich Park	No Address in Data
Public Park	Valley High Drive Park	No Address in Data
Public Park Public Park	Veterans Memorial Park	No Address in Data
	Washington Park	No Address in Data No Address in Data
Public Park Public Park	West George Wyth Wilson Park	No Address in Data
Pickleball Court	10 Pickleball Courts	
i ickiebali Court	10 1 ICKIEDAII COUITS	Cedar Falls, Black Hawk County, Iowa, 50613, United States
Place of Worship	Bahai Center	No Address in Data
Place of Worship	Bethany Bible Church	No Address in Data
Place of Worship	Bethlehem Lutheran Church	No Address in Data
Place of Worship	Cedar Falls Church of Christ	No Address in Data
Place of Worship	Cedar Falls Gospel Hall	No Address in Data
Place of Worship	Cedar Falls Mennonite Church	No Address in Data
Place of Worship	Cedar Heights Baptist Church	No Address in Data
Place of Worship	Cedar Heights Presbyterian Church	No Address in Data
Place of Worship	Christian Reformed Church	No Address in Data
Place of Worship	Church of Christ of Cedarloo	No Address in Data
Place of Worship	College Hill Lutheran Church	No Address in Data
Place of Worship	Cornerstone Fellowship Church	No Address in Data
Place of Worship	Covenant Presyterian Church	No Address in Data
Place of Worship	Ethiopian Evangelical Christian Church	No Address in Data
Place of Worship	Faith Wesleyan Church	No Address in Data
Place of Worship	First Baptist Church	No Address in Data
Place of Worship	First Christian Church	No Address in Data
Place of Worship	First Christian Science Church	No Address in Data
Place of Worship	First Church of Christ Scientist	No Address in Data
Place of Worship	First Church of the Nazarene	No Address in Data
Place of Worship	First Evangelical Free Church	No Address in Data
Place of Worship	First Presbyterian Church	No Address in Data
Place of Worship	First United Methodist Church	No Address in Data
Place of Worship	Glad Tidings Assembly of God Church	No Address in Data
Place of Worship	Greenhill Baptist Church	No Address in Data
Place of Worship	Immanuel Southern Baptist Church	No Address in Data
Place of Worship	Nazareth Evangelical Lutheran Church	No Address in Data
Place of Worship	Orchard Hill Reformed Church	No Address in Data
Place of Worship	Our Redeemer Lutheran Church	No Address in Data
Place of Worship	Prairie Springs Church	No Address in Data
Place of Worship	Reorganized Church of Jesus Christ of Latter Day Saints	No Address in Data
Place of Worship	Saint John Lutheran Church	No Address in Data
Place of Worship	Saint Lukes Episcopal Church	No Address in Data
Place of Worship	Saint Patrick Church	No Address in Data
Place of Worship	Saint Paul Lutheran Church	No Address in Data
Place of Worship	Saint Stephen the Witness Student Center	No Address in Data
Place of Worship	Saint Timothys United Methodist Church	No Address in Data
Place of Worship	The Church of Jesus Christ of Latter Day Saints	No Address in Data

Saints

Place of Worship Trinity Wesleyan Church

Place of Worship Unitarian Universalist Society of Black No Address in Data

Hawk County

Place of Worship United Church of Christ
Place of Worship Valley View Baptist Church

Place of Worship Washington United Methodist Church
Place of Worship Wesley Foundation United Methodist

Campus Ministry

Playground 38 Playgrounds

School Bess Streeter Aldrich Elementary

School Cedar Falls High School

School Cedar Heights Elementary School School Helen A Hansen Elementary School

School Holmes Junior High School
School Lincoln Elementary School
School North Cedar Elementary School
School Orchard Hill Elementary School
School Peet Junior High School
School Southdale Elementary School

School St Patrick School
School Valley Lutheran School

Section 8 Housing Cedar Square Family Housing

Section 8 Housing Horizon Towers
Section 8 Housing Park At Nine23
Soccer Field 8 Soccer Fields

SUD or Gambling Treatment

Center

Tennis Court

Outdoor Volleyball Court

Access Wellness and Recovery Center

16 Tennis Courts

11 Outdoor Volleyball Courts

No Address in Data No Address in Data

No Address in Data No Address in Data No Address in Data No Address in Data

No Address in Data

2526 Ashworth Drive, Cedar Falls, IA, 50613 1015 Division St, Cedar Falls, IA, 50613 2417 Rainbow Dr, Cedar Falls, IA, 50613 616 Holmes Dr. Cedar Falls, IA, 50613 505 Holmes Dr. Cedar Falls, IA, 50613 321 8th Street, Cedar Falls, IA, 50613 2419 Fern Ave, Cedar Falls, IA, 50613 3909 Rownd St. Cedar Falls, IA, 50613 525 E Seerley Blvd, Cedar Falls, IA, 50613 627 Orchard Dr. Cedar Falls, IA, 50613 615 Washington St, Cedar Falls, IA, 50613 4520 Rownd Street, Cedar Falls, IA, 52722 1811 W 8th St, Cedar Falls, IA, 50613 2724 Bicentennial Dr, Cedar Falls, IA, 50613 3112 Boulder Dr, Cedar Falls, IA, 50613 Cedar Falls, Black Hawk County, Iowa, 50613, **United States** 

016 Student Health Center, Cedar Falls, IA,

50613, United States

Cedar Falls, Black Hawk County, Iowa, 50613,

**United States** 

Cedar Falls, Black Hawk County, Iowa, 50613,

**United States**