


# **Recovery Readiness Assessment: Ankeny**

September, 2024



Report provided to the Iowa Department of Health and Human Services

This project is supported by State Opioid Response funds through the Iowa Department of Health and Human Services, Bureau of Substance Use (IowaHHS) via a subaward from the Substance Abuse and Mental Health Services Administration (SAMHSA) of the U.S. Department of Health and Human Services (HHS). The contents are those of the author(s) and do not necessarily represent the official views of, nor an endorsement by, IowaHHS, SAMHSA/HHS, or the U.S. Government.

## **Table of contents**

Overview	2
What is a Recovery-Ready Community?	
What is Recovery?	
What is a Recovery Community Organization?	3
Is Your Community Recovery Ready?	4
What Are the Resources in Your Community?	5
SAMHSA Dimensions of Recovery Resources	
Which Neighborhoods in Your Community Need Additional Health Resources and Support?	12
Substance Use Vulnerability	
Appendix 1: Data Used in this Report	
Appendix 2: Mutual Aid Meetings Near Ankeny	
Appendix 3: Resources Near Ankeny	

## Overview

At the request of the Iowa Department of Health and Human Services, Bureau of Substance Use, the Public Science Collaborative (PSC) developed community-specific reports to support recovery efforts in Iowa. Recognizing the need to strengthen substance use recovery efforts throughout the state, we identified a large number of existing recovery-oriented resources in Ankeny, which we describe and map in the following pages. We developed additional maps to identify at-risk neighborhoods that will benefit from targeted health interventions and additional community resources. For additional questions or information about this report, the data tools described, or the Public Science Collaborative, please reach out to the principal investigators of this study, Dr. Shawn Dorius at sdorius@iastate.edu, or Dr. Cassandra Dorius at cdorius@iastate.edu.

In this report, we define recovery and recovery-ready communities and describe some of the recovery organizations that are emerging across lowa. We then describe the recovery resources that we collected for your community, providing summary information about where your community has strength and where its resource base can look to grow in the future. We then show you how your community recovery services and resources align with the Substance Abuse and Mental Health Administration (SAMHSA) categories of recovery and where those resources are in your community. We also classified your community assets according to the Centers for Disease Control's social determinants of health framework, which can be useful as you think holistically about the health and well-being of people living there.

We have added two other sets of data and maps in this report that might be helpful in your recovery readiness planning. The first is a set of maps that identify substance use vulnerability for census tracts in your community. These can be helpful in knowing what kinds of substances people are most likely to be recovering from in your community, where to marshal resources and efforts to support at-risk neighborhoods, and where to plan events that meet people where they are. A second set of data and maps project neighborhood-level scores for a community health index that measures the social determinants of health problems. This index is designed to help practitioners and local community groups better understand neighborhoods that could use extra support, resources, and investments to improve the health and well-being of individuals and families.

## What is a Recovery-Ready Community?

#### What is Recovery?

The Iowa Department of Health and Human Services and the Substance Abuse and Mental Health Services Administration (SAMHSA) use the following working definition:

"A process of change through which individuals improve their health and wellness, live a self-directed life, and strive to reach their full potential."

A second useful definition of recovery that has influenced the PSC approach to recovery community readiness was developed by Bill White:

"Recovery is the experience through which individuals, families, and communities impacted by severe alcohol and other drug (AOD) problems utilize internal and external resources to voluntarily resolve these problems, heal the wounds inflicted by AOD-related problems, actively manage their continued vulnerability to such problems, and develop a healthy, productive, and meaningful life."

Common to both definitions is that recovery is not a state or moment in life, but a process of moving toward better health in an actively managed and self-directed way. Recovery takes time and often involves not just the individual, but family and community. For this reason, the external resources noted in the White definition are what motivate our emphasis on recovery-ready communities. Resources outside of the individual, including housing, transportation, recreation, alcohol advertising, and schools, can lead to an early onset of recovery, longer recovery, and more stable recovery. One way these external resources contribute to recovery is through their impact on individual recovery capital. If we knew which resources were most helpful to long-run recovery, we could target towns and cities with large stocks of 'recovery resources' to grow Recovery Community Centers.

#### What is Recovery Readiness?

A recovery-ready community provides a comprehensive and supportive environment for individuals recovering from substance use disorders (SUD). This includes a continuum of care that spans prevention, treatment, and long-term recovery support. Key elements include accessible healthcare, peer support networks, educational and employment opportunities, harm reduction services, anti-stigma initiatives, and a sense of purpose. By fostering collaboration among community members, institutions, and policymakers, a recovery-ready community aims to create a nurturing ecosystem that promotes sustained recovery and overall well-being.

In lowa, a recovery-ready community supports multiple recovery pathways, meets the needs of its recovery population, is integrated and coordinated across the formal and informal recovery-oriented system of care, and has a vibrant recovery culture.

## What is a Recovery Community Organization?

Recovery organizations are groups or institutions that support individuals recovering from substance use disorders. While recovery organizations come in many forms, they share a common commitment to providing a range of services and resources to help people sustain their recovery, improve their health and well-being, and reintegrate into society. Most community-based recovery organizations will offer some form of peer support, either in the form of peer support specialists, recovery coaches, or mutual aid meetings, and a range of activities and services to grow community and connection among people in recovery. These organizations also offer a substance-free environment where all are welcome and people in recovery can receive guidance in daily living activities such as finding stable housing, a job, volunteer opportunities, recreation and social groups, and linkages to legal support, for example. A few of the most well-known recovery organizations include:

- **Recovery Houses:** These are safe, substance-free living environments that support people in recovery from substance use disorders. Most recovery houses provide a structured and supportive community where residents can focus on their recovery journey and live among other people in recovery. Oxford Houses are among the most well-known recovery residences.
- Recovery Community Centers: These centers are free, universal access physical spaces that offer a variety of services to support individuals in recovery. A typical recovery community center will host mutual aid meetings, maintain a network of local recovery coaches, engage in community advocacy for people in recovery, and coordinate life-skills training, social activities, employment assistance, housing assistance, and linkages to educational resources. They will also coordinate with first responders, parole officers, and emergency departments to support people with substance use disorders.
- **Recovery Cafes:** These community spaces bring people in recovery together, providing a space to socialize with other people in recovery, support one another, and engage in service. Cafés often provide free hot meals, beverages, and other basic needs to support people in recovery. They might also offer peer support and other activities in a welcoming, substance-free environment. The Recovery Café Network<sup>1</sup> is a good starting place to learn more.
- Recovery High Schools and Collegiate Recovery Programs: These educational institutions provide a supportive environment for students in recovery, helping them achieve academic success while maintaining their sobriety. They do this in much the same way as community centers and cafes, by offering peer support, community, and recovery-focused activities. Iowa currently has three collegiate recovery programs.

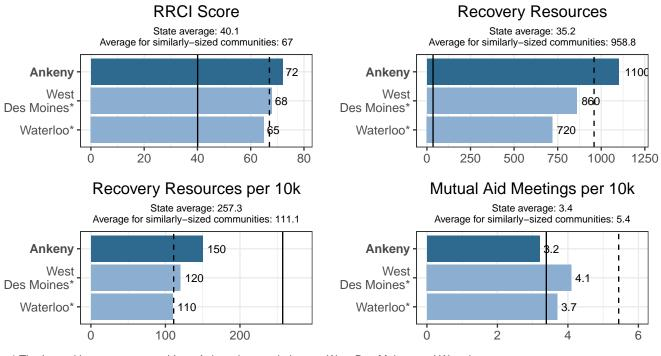
<sup>&</sup>lt;sup>1</sup>https://recoverycafenetwork.org/

## Is Your Community Recovery Ready?

We consulted scientific literature on substance use recovery and engaged key stakeholders, including people in recovery and individuals from around the country and in Iowa who work directly with recoverees. From these efforts, we identify 24 categories of community-based recovery resources and services. Collecting all of that data for each of Iowa's cities and towns yielded a total of nearly 40,000 community resources that support recovery. We mapped and analyzed these resources to identify a short list of 'Recovery Ready' communities across the state, culminating in the first-of-its-kind index: The Recovery Ready Community Index (RRCI).

The RRCI is comprised of three sub-indices: total number of resources, total resources per 10,000 population, and total mutual aid meetings per 10,000 population (the first two categories include all resources except mutual aid meetings). A community's score is calculated by its percentile rank among all lowa communities. For instance, the community with the most resources has a total resources percentile score of 99, while the one with the fewest has a score of 0. A community's overall recovery readiness score is the average of its percentile ranking across each of the three sub-indices. The Public Science Collaborative designed and created a public-facing, interactive dashboard<sup>2</sup> that allows people to for further explore the RRCI, compare recovery readiness scores, and evaluate communities.

Figure 1 below displays recovery resources in Ankeny compared to the two lowa cities most similar in population, West Des Moines and Waterloo, as well as the state average and average for cities in a similar population group (50,000+).



\* The lowa cities most comparable to Ankeny by population are West Des Moines and Waterloo.

\*\* The solid vertical line represents the average for all 944 communities in Iowa and the dashed vertical line represents the average for Iowa communities with populations of 50,000+ people.

Figure 1: Recovery Resources in Ankeny

Ankeny ranks 1st of 11 on the RRCI in its size category (50,000+). In the same population group, Ankeny ranks 3rd in total resources, 1st in resources per 10,000 people, and 10th in mutual aid meetings per 10,000 people.

In addition to the RRCI, a community might also consider resource diversity. That is, whether Ankeny has a wide range of types of resources to support multiple pathways to recovery. On this measure, Ankeny has 14 types of non-meeting resources, compared to the average of 19.7 for cities with a population of 50,000+.

<sup>&</sup>lt;sup>2</sup>https://publicsciencecollaborative.shinyapps.io/RRCI/

### What Are the Resources in Your Community?

Overall, Ankeny has 26 mutual aid meetings and 424 non-meeting recovery resources non-meeting recovery resources. The tables below include data about the specific kinds of mutual aid meetings and other recovery resources available in your community. Appendices 2 and 3 have a full list of these resources. Following the tables, we have prepared maps that break up the data into categories of similar types of resources and show where resources are located in Ankeny. These maps can be used to help identify areas that already have plentiful recovery resources and those that have limited resources and may need additional support.

Meeting Type	Total Meeting Locations	Total Meetings
Alcoholics Anonymous	18	22
Al-Anon	2	2
Gamblers Anonymous	1	1
Narcotics Anonymous	1	1

Table 2:	Types of Recove	erv Resources	in Ankenv

Resource Type	Total Resources
Childcare Provider	74
Playground	73
Public Park	54
Baseball/Softball Diamond	42
Tennis Court	28
Other Sports Facilities	24
Place of Worship	24
Soccer Field	22
School	20
Outdoor Basketball Court	19
Football Field	11
Outdoor Volleyball Court	10
Drug Drop-off Site	5
SUD or Gambling Treatment Center	5
Section 8 Housing	4
Pickleball Court	3
College or University	2
Family Support Specialist	1
	1
MAT Site	1
Mental & Behavioral Health Center	1

#### **SAMHSA Dimensions of Recovery Resources**

As defined by SAMHSA, recovery is "A process of change through which individuals improve their health and wellness, live self-directed lives, and strive to reach their full potential." Because recovery is holistic and can look different for everybody, the SAMHSA Dimensions of Recovery listed below help identify the different parts of life and the different resources that are useful in supporting recovery. The following maps identify resources in Ankeny that fit into each of those dimensions of recovery.

The SAMHSA Dimensions of Recovery include (Click here for more information<sup>3</sup>):

- **Community** (Peer Support–Specialists and Coaches, Recovery Organizations–Community and Collegiate, Mutual Aid Meetings, Libraries, Parks and Playgrounds, Lakes and Beaches, Trails, Sports Facilities)
- Health (Access Centers, Drug Drop Off Sites, Hospitals and Clinics, MAT Sites, Mental & Behavioral Health Centers, SUD and Gambling Treatment Centers, YMCA Gyms)
- Home (Childcare Providers, Recovery Housing, Section Eight Housing, Shelters, Intimate Partner Violence Programs)
- Purpose (Workforce Development Offices, Colleges and Universities, K-12 Schools, Places of Worship)

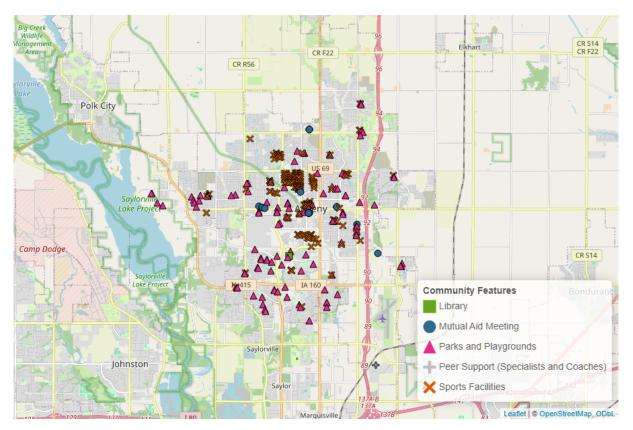


Figure 2: Community Resources in Ankeny

<sup>3</sup>https://www.samhsa.gov/find-help/recovery

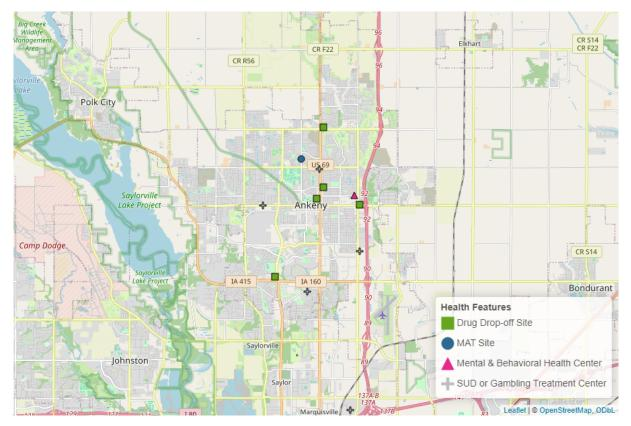


Figure 3: Health Resources in Ankeny

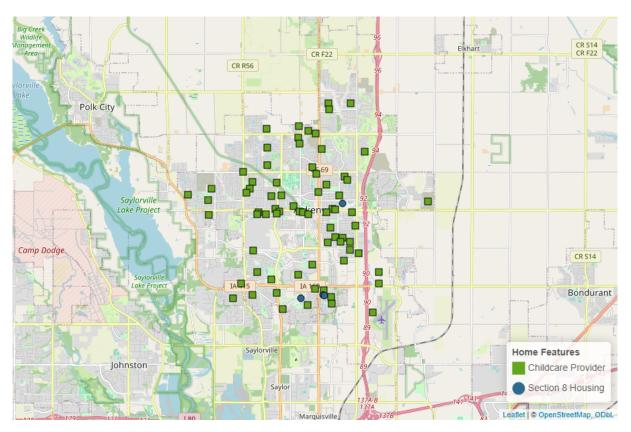


Figure 4: Home Resources in Ankeny

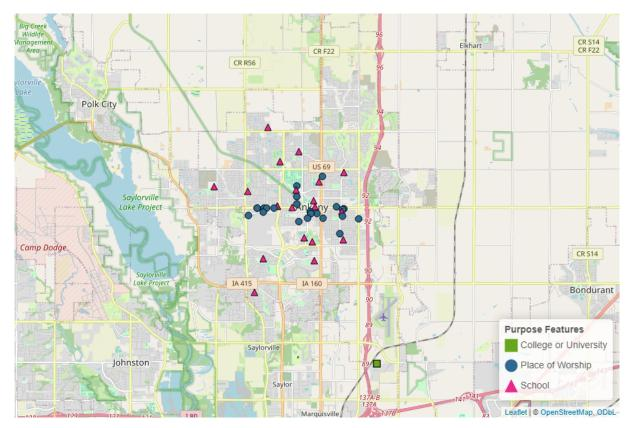


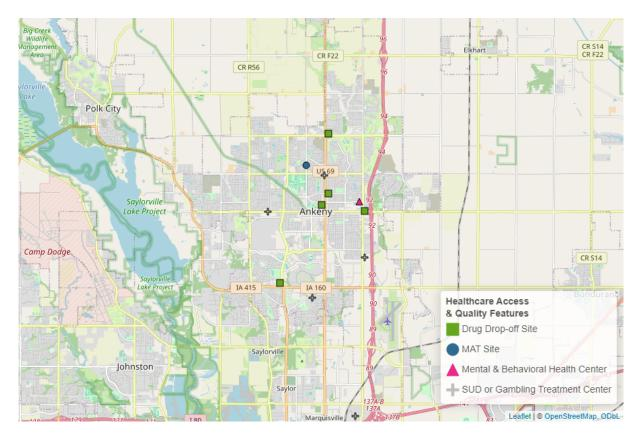
Figure 5: Purpose Resources in Ankeny

#### Social Determinants of Health Recovery Resources

The Social Determinants of Health is an established framework for thinking about the conditions of a person's life that contribute to their overall well-being. For example, a family that living in an area with limited resources supporting families and children (such as childcare providers and parks or playgrounds) may experience other struggles as a result, like increased transportation costs that place stressors on a family's finances. These maps can also be used in conjunction with the population data in the next section to help identify vulnerable populations and neighborhoods. Neighborhoods with health and substance use vulnerabilities may need greater access to specific supporting resources.

The SDOH categories include (Click here for more information<sup>4</sup>):

- Health Care Access and Quality (Access Centers, Drug Drop Off Sites, Hospitals and Clinics, MAT Sites, Mental & Behavioral Health Centers, SUD and Gambling Treatment Centers)
- Social and Community Context (Peer Support–Specialists and Coaches, Recovery Organizations– Community and Collegiate, Intimate Partner Violence Programs, Mutual Aid Meetings, Places of Worship)
- Neighborhood and Built Environment (Libraries, Parks and Playgrounds, YMCA Gyms, Lakes and Beaches, Trails, Sports Facilities)
- Education Access and Quality (Colleges and Universities, K-12 Schools)
- Economic Stability (Childcare Providers, Recovery Housing, Section Eight Housing, Shelters, Workforce Development Offices)



#### Figure 6: Heath Care Access and Quality Resources in Ankeny

<sup>&</sup>lt;sup>4</sup>https://health.gov/healthypeople/priority-areas/social-determinants-health

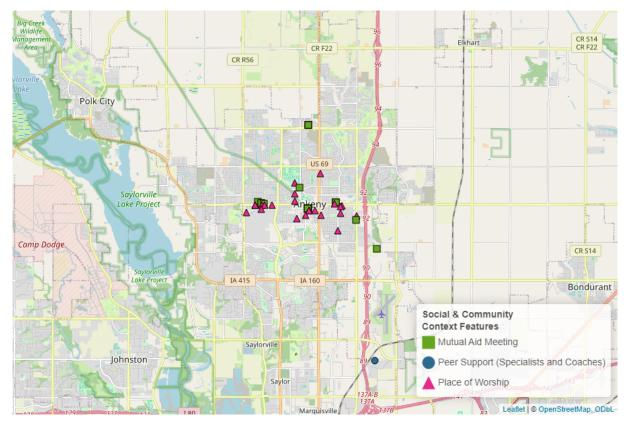


Figure 7: Social and Community Context Resources in Ankeny

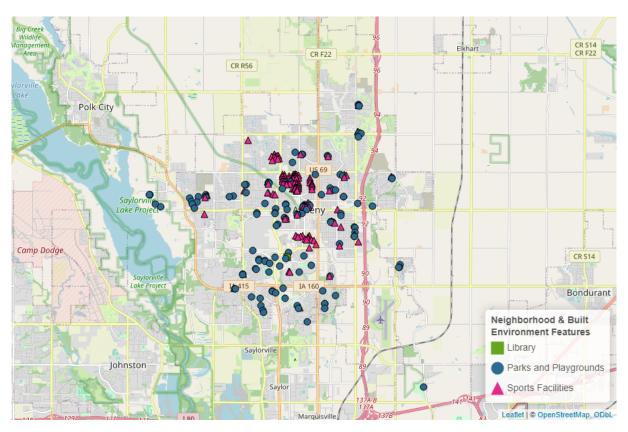


Figure 8: Neighborhood and Built Environment Resources in Ankeny

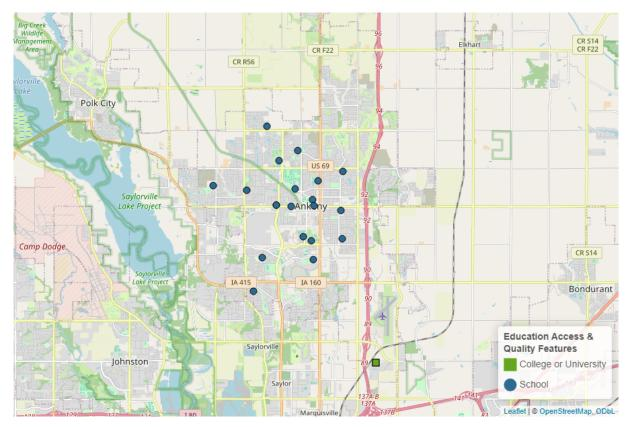


Figure 9: Education Access and Quality Resources in Ankeny

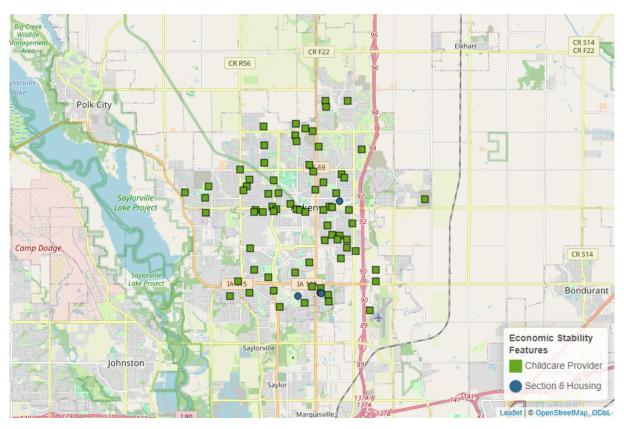


Figure 10: Economic Stability Resources in Ankeny

# Which Neighborhoods in Your Community Need Additional Health Resources and Support?

#### Substance Use Vulnerability

The Public Science Collaborative has developed data resources to help community organizations, local governments, and public health practitioners resources more effectively target substance use prevention, treatment, and recovery interventions to the places in greatest need. Geographic 'hot spots' identify places where local residents are at exceptionally high risk for substance use disorder. We estimated statistical models using administrative data from the Treatment Episode Admissions Dataset (TEDS-A) and the National Survey of Drug Use and Health (NSDUH) to measure significant relationships between substances of misuse and socio-demographic characteristics known to affect health equity and substance use vulnerability. These maps use Census Bureau estimates of these same neighborhood characteristics, by census tract, to create indexes for each substance. Once mapped, these data help us to identify places with especially high concentrations of at-risk characteristics that need targeted resources to reduce health inequities. You can explore the maps interactively and learn more about the underlying models on PSC's dashboard for substance use vulnerability.<sup>5</sup>

Identification of towns and neighborhoods with exceptionally high (or low) risk of harmful use of a specific substance can guide public health outreach efforts and enable more targeted, substance-specific interventions based on known neighborhood risk factors. To assist in this work, the following pages include substance use vulnerability maps for overall substance use, opioids, methamphetamine, heroin, alcohol, cannabis, cocaine, and benzodiazepines.

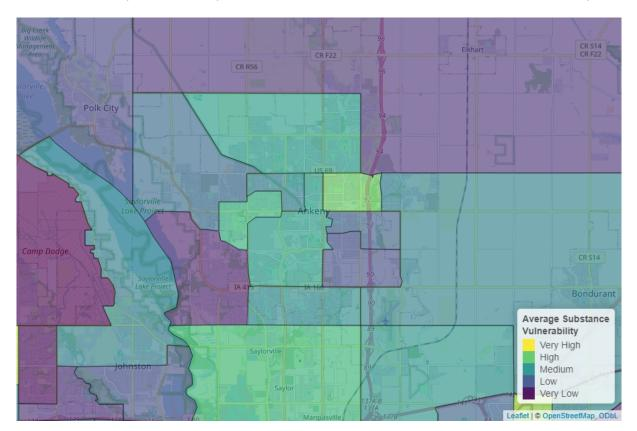


Figure 11: Overall Substance Use Vulnerability in Ankeny

Overall substance use vulnerability varies by neighborhood in Ankeny, but is generally about equal to other communities in Iowa. Due to neighborhood vulnerability, specific neighborhoods may benefit from a targeted approach rather than community-wide efforts. Community-wide vulnerability was highest for alcohol, and a breakdown for each substance is shown in the figures below.

<sup>&</sup>lt;sup>5</sup>https://publicsciencecollaborative.shinyapps.io/substance\_use\_vulnerability/

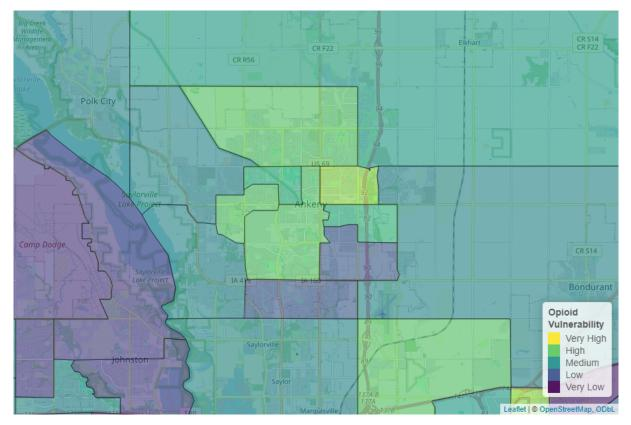


Figure 12: Opioid Vulnerability in Ankeny

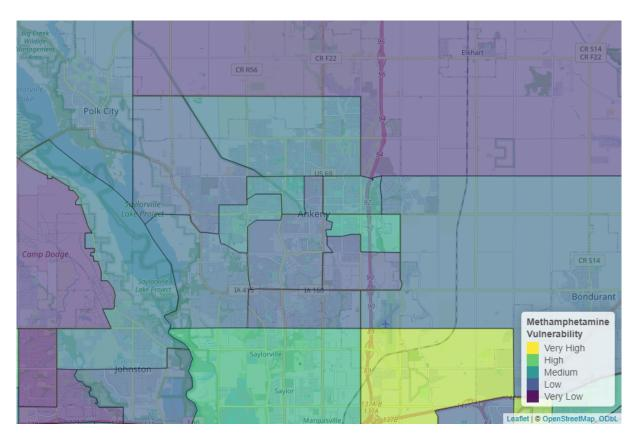


Figure 13: Methamphetamine Vulnerability in Ankeny

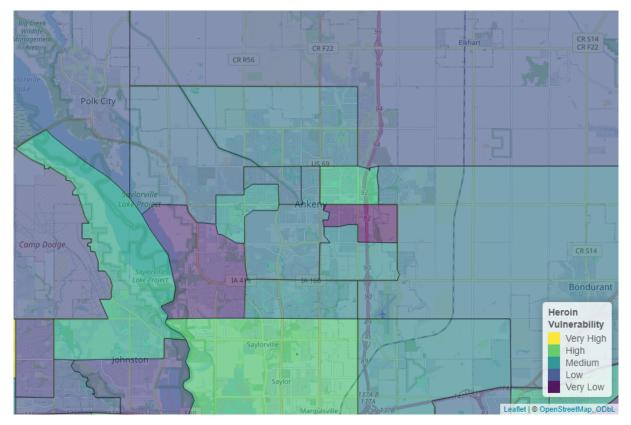


Figure 14: Heroin Vulnerability in Ankeny

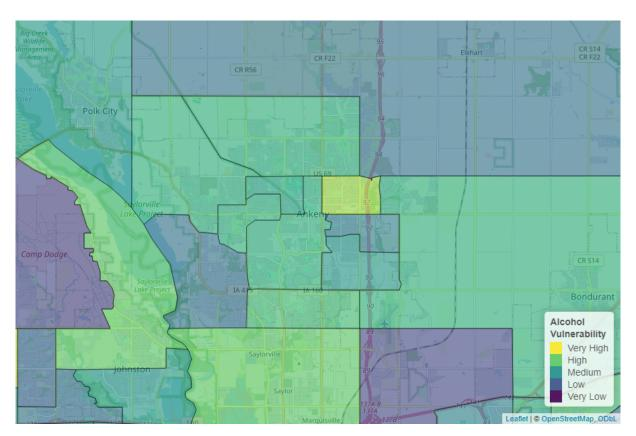


Figure 15: Alcohol Vulnerability in Ankeny

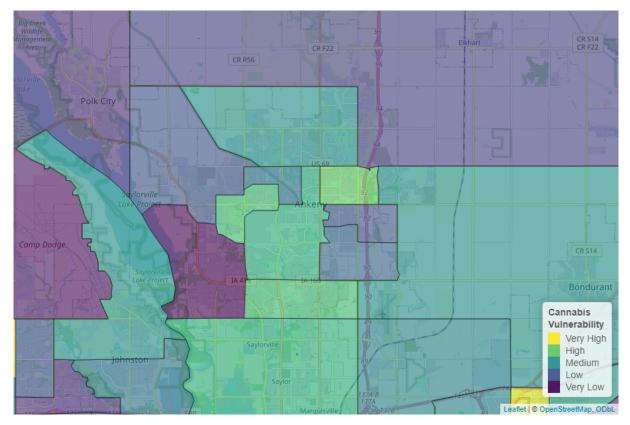


Figure 16: Cannabis Vulnerability in Ankeny

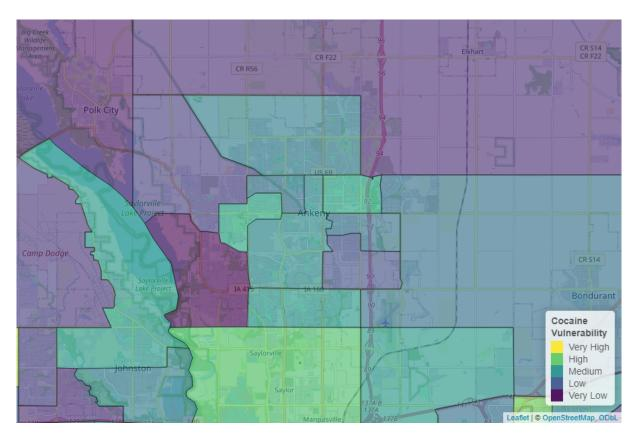


Figure 17: Cocaine Vulnerability in Ankeny

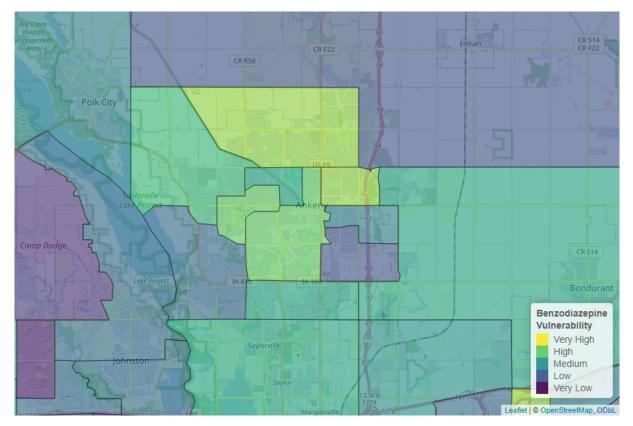


Figure 18: Benzodiazepine Vulnerability in Ankeny

#### **Social Determinants of Health**

In addition to the neighborhood vulnerability maps above, the Public Science Collaborative created a neighborhood map to understand health disparities in Ankeny that draws on well-established social determinants of health. By social determinants, we refer to social and environmental risks that can affect someone's overall health and wellbeing. For example, in places with high average levels of education and low unemployment rates, residents tend also to have better overall health (e.g. longer life span and more healthy years of living). In places where average incomes are low and the rates of single parenting are high, people often have worse health, including higher death rates due to overdose and fewer healthy days. Knowing something about where the social determinants of health support well-being and where their scarcity decreases well-being can help local community organizations and governments to target better investments to reduce health disparities between neighborhoods. You can interactively explore social determinants of health across the state and look at individual components on PSC's SDOH Dashboard.<sup>6</sup>

Our index of social determinants of health looks at overall health vulnerability, education, health insurance coverage, English proficiency, unemployment, and poverty. According to the social determinants we considered, lack of English is the biggest risk factor for poor health in Ankeny. Overall, health risks in Ankeny are about equal to the average for communities in Iowa.

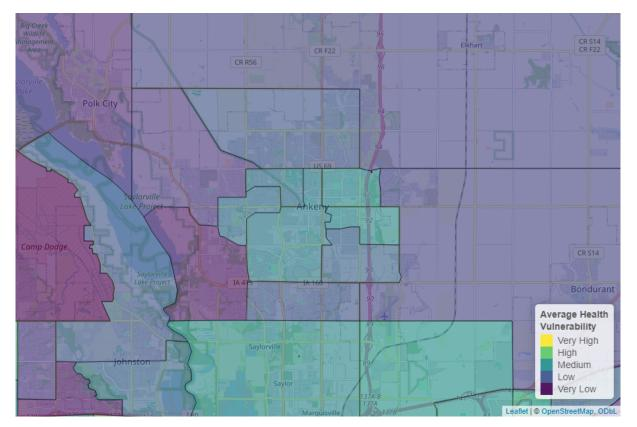


Figure 19: Overall Health Vulnerability in Ankeny

<sup>&</sup>lt;sup>6</sup>https://publicsciencecollaborative.shinyapps.io/sdoh/

## Appendix 1: Data Used in this Report

The data used in this report is a variety of recovery, community, and well-being resources that can be useful to individuals in recovery. To collect this data, we used various public resources, including government agencies and recovery websites. The data sources can be found in the table below. Our collection of data may not cover every single resource in lowa, but it represents the primarily publicly available data found through our research and following the advice of substance use experts and researchers. This data was acquired through several means, including simple downloads, manual data entry, computer reading of PDF files, scraping websites, and utilization of APIs. There are also several resource finder tools to help find a specific resource in an area, including the Recovery Resource Finder,<sup>7</sup> Well-Being Resource Finder,<sup>8</sup> and Physical Activity Resource Finder.<sup>9</sup>

Resource Type	Source
Beach	lowa DNR
Library	Institute of Museum and Library Services
Playground	OpenStreetMap
Public Park	OpenStreetMap
Trail	OpenStreetMap
Outdoor Basketball Court	OpenStreetMap
Football Field	OpenStreetMap
Soccer Field	OpenStreetMap
Baseball/Softball Diamond	OpenStreetMap
Tennis Court	OpenStreetMap
Pickleball Court	OpenStreetMap
Outdoor Volleyball Court	OpenStreetMap
Other Sports Facilities	OpenStreetMap
Family Support Specialist	Wellpoint Peer Support Inventory
Mutual Aid Meeting	Various Websites
Peer Support Provider	Wellpoint Peer Support Inventory
Recovery Organizations (Community and Collegiate)	Manual Addition
SUD Recovery Coach	Wellpoint Peer Support Inventory
Lake	Iowa DNR
Access Center	Manual Addition
Drug Drop-off Site	Iowa Geodata
Hospital	Iowa Medicaid Provider Search
MAT Site	SAMHSA
Mental & Behavioral Health Center	Iowa DHHS
Rural Health Clinic	Iowa Association of Rural Health Clinics
SUD or Gambling Treatment Center	Iowa DHHS
VA Hospital or Clinic	U.S. Department of Veterans Affairs
YMCA	Heartland YMCA Alliance
Childcare Provider	Iowa DHHS
Recovery Housing	Iowa DHHS
Section 8 Housing	U.S. Department of Housing and Urban Development
Shelter	Homeless Shelters Directory
Intimate Partner Violence Program	Iowa Coalition Against Domestic Violence
Workforce Development Office	Iowa Workforce Development
College or University	Wikipedia
School	Iowa Department of Education
Place of Worship	ExpertGPS.com
State Park	Iowa DNR

Table 3: Recovery Data Sources

<sup>&</sup>lt;sup>7</sup>http://public-science.org/recoveryresources

<sup>&</sup>lt;sup>8</sup>http://public-science.org/communityresources

<sup>&</sup>lt;sup>9</sup>http://public-science.org/physicalactivity

# Appendix 2: Mutual Aid Meetings Near Ankeny

Meeting Type	Group	Address	Weekly Meeting #
Alcoholics Anonymous	Ankeny Early Birds-	118 NW Linden St, Ankeny, IA 50023, USA	3
Alcoholics Anonymous	Ankeny Early Birds- ONLINE	2110 W 1st St, Ankeny, IA 50023, USA	3
Alcoholics Anonymous	Ankeny Friday Noon Reflections	511 SW 2nd St, Ankeny, IA 50023, USA	1
Alcoholics Anonymous	Ankeny Friends of Bill	520 NW 36th St, Ankeny, IA 50023, USA	1
Alcoholics Anonymous	Ankeny Happy Hour Friday 6 pm	511 SW 2nd St, Ankeny, IA 50023, USA	1
Alcoholics Anonymous	Ankeny KISS Saturday 6:30 pm	511 SW 2nd St, Ankeny, IA 50023, USA	1
Alcoholics Anonymous	Ankeny Monday 8pm	510 E 1st St, Ankeny, IA 50021, USA	1
Alcoholics Anonymous	Ankeny Saturday Discussion- ONLINE ONLY	Ankeny, IA 50023, USA	1
Alcoholics Anonymous	Ankeny Study Group-	511 SW 2nd St, Ankeny, IA 50023, USA	1
Alcoholics Anonymous	Ankeny Wednesday 8 pm	511 SW 2nd St, Ankeny, IA 50023, USA	1
Alcoholics Anonymous	Ankeny- AA Basics	510 E 1st St, Ankeny, IA 50021, USA	1
Alcoholics Anonymous	Ankeny- At or About Noon	914 NW Ash Dr, Ankeny, IA 50023, USA	1
Alcoholics Anonymous	Ankeny-YANA- You Are Never Alone	511 SW 2nd St, Ankeny, IA 50023, USA	1
Alcoholics Anonymous	Big Book Promises	520 NW 36th St, Ankeny, IA 50023, USA	1
Alcoholics Anonymous	Grimes/Ankeny Zoom- ONLINE ONLY	Ankeny, IA 50021, USA	1
Alcoholics Anonymous	Live and Let Live	510 E 1st St, Ankeny, IA 50021, USA	1
Alcoholics Anonymous	Men In Action -Permanent Location	206 SW Walnut St, Ánkeny, IA 50023, USA	1
Alcoholics Anonymous	Young & the Restless	602 SE Delaware Ave, Ankeny, IA 50021, USA	1
Al-Anon	Finding Hope and Serenity AFG	520 NW 36th St, Ankeny, IA, 50023, USA	1
Al-Anon	Monday Nite Ankeny AFG	206 S Walnut St, Ankeny, IA, 50023, USA	1
Gamblers Anonymous	Ankeny G.A.	118 NW Linden St, Ankeny, IA 50023, USA	1
Narcotics Anonymous	Miracles on First Street	511 SW 2nd St, Ankeny, IA 50023, USA	1

#### Table 4: Mutual Aid Meetings in Ankeny

# Appendix 3: Resources Near Ankeny

Resource Type	Name	Address
Baseball/Softball Diamond	7 Baseball/Softball Diamonds	Ankeny, Polk County, Iowa, 50021, United States
Baseball/Softball Diamond	35 Baseball/Softball Diamonds	Ankeny, Polk County, Iowa, 50023, United States
Outdoor Basketball Court	10 Outdoor Basketball Courts	Ankeny, Polk County, Iowa, 50021, United States
Outdoor Basketball Court	8 Outdoor Basketball Courts	Ankeny, Polk County, Iowa, 50023, United States
Outdoor Basketball Court	1 Outdoor Basketball Court	Polk County, Iowa, 50226, United States
Childcare Provider	2 For U Childcare-Ankeny	1670 SW Ankeny Rd, Ankeny, IA, 50023
Childcare Provider	Amy Welshhons	1314 NE 28th ST, Ankeny, IA, 50021
Childcare Provider	Andrea Boughton	814 SW 2nd ST PL, Ankeny, IA, 50023
Childcare Provider	Ankeny BASP-Crocker	2910 SW Applewood ST, Ankeny, IA, 50023
Childcare Provider	Ankeny BASP-Heritage	301 SW Prairie Trail Pkwy, Ankeny, IA, 50023
Childcare Provider	Ankeny BASP-Northeast	1705 NE Trilein DR, Ankeny, IA, 50021
Childcare Provider	Ankeny BASP-Rock Creek	3800 NW Abilene RD, Ankeny, IA, 50023
Childcare Provider	Ankeny BASP-Southeast	1005 SE Trilein DR, Ankeny, IA, 50021
Childcare Provider	Ankeny BASP-Westwood	2920 NW 9th ST, Ankeny, IA, 50023
Childcare Provider	Ankeny Christian Academy	1604 W 1st St, Ankeny, IA, 50023
Childcare Provider	Ankeny Christian Academy Childcare	1900 NW 4th St, Ankeny, IA, 50023
Childcare Provider	Ankeny Christian Childcare	2506 SW 3rd ST, Ankeny, IA, 50023
Childcare Provider	Ankeny Lil' Tots Daycare & Preschool LLC	732 SE Shurfine DR, Ankeny, IA, 50021
Childcare Provider	Ankeny Prep Preschool	602 SE Delaware Ave, Ankeny, IA, 50021
Childcare Provider	Anna Law	825 SE Cortina DR, Ankeny, IA, 50021
Childcare Provider	Brigette Hansen	214 SW Driftwood DR, Ankeny, IA, 50023
Childcare Provider	Bright Beginnings Preschool at AFUMC	206 SW Walnut St, Ankeny, IA, 50023
Childcare Provider	Cadence Academy Preschool - Ankeny	225 E 1st St, Ankeny, IA, 50021
Childcare Provider	Carisa Bartlett	2110 NW Abilene RD, Ankeny, IA, 50023
Childcare Provider	Casey's General Stores Child Development Center	1 SE Convenience Blvd, Ankeny, IA, 50021
Childcare Provider	Chelsey Stansberry	113 NE Bel-Aire RD, Ankeny, IA, 50021
Childcare Provider	Child's View Daycare	118 SW State St, Ankeny, IA, 50023
Childcare Provider	Christina Bass	2105 NW 30th CT, Ankeny, IA, 50023
Childcare Provider	Christine Eberhart	3009 SW Brookeline DR, Ankeny, IA, 50023
Childcare Provider	Creative Kids Learning Center	1535 SE Delaware AVE, Ankeny, IA, 50021
Childcare Provider	Crystal Thomason	1105 NW 3rd ST, Ankeny, IA, 50023
Childcare Provider	DMACC Child Development Center	2006 S Ankeny Blvd Bldg 9, Ankeny, IA, 50023
Childcare Provider	Devon Steinkamp	726 SE 9th ST, Ankeny, IA, 50021
Childcare Provider	Elizabeth Stanton	906 NW 39th ST, Ankeny, IA, 50023
Childcare Provider	Eskaleina Lappe	2103 SW Cascade Falls DR, Ankeny, IA, 50023
Childcare Provider	Extraordinary Learners LLC	3027 SW 25th CT, Ankeny, IA, 50023
Childcare Provider	Felicia Freeman	4117 NE 6th ST, Ankeny, IA, 50021
Childcare Provider	Generation Next-Prairie Trail Ankeny	1715 SW Plaza Parkway, Ankeny, IA, 50023
Childcare Provider	Hope Ankeny Preschool	520 NW 36th St, Ankeny, IA, 50023
Childcare Provider Childcare Provider	Jackson Family Child Care Center LLC	4309 NW 5th ST, Ankeny, IA, 50023
•	Jamie Hall	805 NE Canterbury DR, Ankeny, IA, 50021
Childcare Provider Childcare Provider	Jennifer Ickler-Albrecht Jennifer Reha	2009 NW Logan ST, Ankeny, IA, 50023
Childcare Provider	Jennier Rena Jerica Keenan	3319 SW Cherry CT, Ankeny, IA, 50023 807 NW 32nd ST, Ankeny, IA, 50023
Childcare Provider	Karen E Raimundo Valle	405 SE 30th ST, Ankeny, IA, 50023
Childcare Provider	Keri Bolles	605 NW Chapel DR, Ankeny, IA, 50021
Childcare Provider	Kim Greathouse	1404 SE Hayes DR, Ankeny, IA, 50025
Childcare Provider	KinderCare Learning Center - Ankeny	3055 N Ankeny BLVD, Ankeny, IA, 50021
Childcare Provider	La Petite Academy	929 E 1St St, Ankeny, IA, 50021
Childcare Provider	Little Endeavors	205 SE Oralabor RD, Ankeny, IA, 50021
		200 SE Oralabul ND, Alikeliy, IA, 3002 I

Table 5: Recovery Resources in Ankeny

Childcare Provider Childcare Provider Childcare Provider Childcare Provider Childcare Provider

Childcare Provider Childcare Provider Childcare Provider Childcare Provider

Childcare Provider Childcare Provider Childcare Provider Childcare Provider Childcare Provider

Childcare Provider Childcare Provider Childcare Provider Childcare Provider Childcare Provider Childcare Provider Childcare Provider

Childcare Provider Childcare Provider Childcare Provider Childcare Provider Childcare Provider Childcare Provider Childcare Provider Childcare Provider Childcare Provider Childcare Provider

College or University

Drug Drop-off Site Family Support Specialist Football Field

Library MAT Site Mental & Behavioral Health Center Other Sports Facilities

**Other Sports Facilities** 

Public Park Lorena Mayorquin Mary Brown **Michelle Wisecup** Natalie Bogaards New Creations Child Care & Learning Ctr at Ankeny **Oralabor KinderCare** Our Lady's Little Learners Preschool Preschool @ The Ridge Primrose School of Ankeny at Prairie Trail **Rebecca Collier Regina Melvin** Robin Benkufsky Sarah Beavers Shantel Bragg

Sharon Dubberke St Luke's Childcare St Paul Lutheran Preschool The Clubhouse Learning Center The Study Loft By Tree House The Study Loft at Autumn Crest The Tree House Growing & Learning Center The Tree House at Northview **Tinker Tots** Tracee Crusan **Triad Kids Campus** Wonder Sprouts Daycare, LLC Yellow Brick Road ECDC - Creekview Yellow Brick Road ECDC - Maple Yellow Brick Road ECDC - White Birch Faith Baptist Bible College and Theological Seminary Mercy College of Health Sciences

Ankeny Medical Park Pharmacy Hy-Vee Pharmacy Hy-Vee Pharmacy (1022) Medicap Pharmacy Walgreens Community Regional Center 11 Football Fields

Ankeny Kirkendall Public Library Dr. Melissa Sue Bruhl, DO Ujima Community Services

1 Other Sports Facility

23 Other Sports Facilities

Ankeny Market & Pavillion Ashland Meadows Park Bellagio Park Briarwood South Park Chautauqua Park Cherry Glen Greenway Cherry Glen Recreation Area Crestbruck Park Dean Park Deer Creek Park 1517 W 1st ST, Ankeny, IA, 50023 714 NE Trilein DR, Ankeny, IA, 50021 5009 NE Michael CT, Ankeny, IA, 50021 2606 NW 13th CT, Ankeny, IA, 50023 3004 NW 18th ST, Ankeny, IA, 50023

225 SW Oralabor RD, Ankeny, IA, 50023 510 E 1st St, Ankeny, IA, 50021 825 NW 36th St, Ankeny, IA, 50023 2620 SW Vintage Pkwy, Ankeny, IA, 50023

5211 NW 8th ST, Ankeny, IA, 50023 1319 NW Shoreline CT, Ankeny, IA, 50023 5005 NE Innsbruck DR, Ankeny, IA, 50021 4721 NE Innsbruck DR, Ankeny, IA, 50021 3139 SE Cherry Blossom DR, Ankeny, IA, 50021 2713 NW 10Th Ct, Ankeny, IA, 50023 1102 NW Weigel Dr, Ankeny, IA, 50023 1100 SE Sharon Dr, Ankeny, IA, 50023 110 NW 9th ST, Ankeny, IA, 50023 240 NW 36th St Suite 105, Ankeny, IA, 50021 2401 West 1st St, Ankeny, IA, 50023

205 NW 18th ST, Ankeny, IA, 50023 1010 SE Hayes DR, Ankeny, IA, 50021 222 NE 12th ST PL, Ankeny, IA, 50021 2202 SE Creekview Dr, Ankeny, IA, 50021 505 SE Sharon DR, Ankeny, IA, 50021 2501 SE Creekview DR, Ankeny, IA, 50021 110 SW Maple ST, Ankeny, IA, 50023 1620 SW White Birch CIR, Ankeny, IA, 50023 Faith Baptist Bible College and Theological Seminary, Ankeny, IA, 50015 Mercy College of Health Sciences, Des Moines, IA, 50301 3625 N Ankeny Blvd, Ankeny, IA, 50023 2510 SW State St, Ankeny, IA, 50023 410 N. Ankeny Blvd., Ankeny, IA, 50021 107 NE Delaware Ave, Ankeny, IA, 50021 901 N Ankeny Blvd, Ankeny, IA, 50023 Des Moines, IA 50301 Ankeny, Polk County, Iowa, 50023, United States 1250 Sw District Dr, Ankeny, IA, 802 NW 22nd Street, Ankeny, IA 50023 910 ne 5th Street, Ankeny, IA Ankeny, Polk County, Iowa, 50021, United States Ankeny, Polk County, Iowa, 50023, United States No Address in Data No Address in Data

No Address in Data No Address in Data No Address in Data No Address in Data No Address in Data No Address in Data No Address in Data No Address in Data No Address in Data

Public Park Pickleball Court Place of Worship Place of Worship

Place of Worship

Public Park

**Diamond Hills Greenway** Georgetown Park Glenbrooke Park Greentree Park Haubert Park Hawkeye Park Heritage Park Hillside Park Horizon Park Michael Park Midway Park North Creek Park Oak Grove Recreation Area Otter Creek Park Prairie Ridge Sports Complex Precedence Park Promenade Park Renaissance Park **Rock Creek Greenbelt** Sawgrass Park Somersby Park Springwood Central Park Springwood North Greenway Springwood South Park Summerbrook Park Sunrise Park Sunset Park Town Square Twin Gates Greenbelt Village Park Vintage Park Wagner Park Watercrest Park Westside Park Westwinds Park White Birch Park Wildflower Park **3 Pickleball Courts** Ankeny Baptist Church Ankeny Christian Church Ankeny Church of Brethren Ankeny Church of Christ Ankeny Evangelical Free Church Ankeny First United Methodist Church Ankeny Presbyterian Church Ankeny Seventh Day Adventist Church Ankeny United Church of Christ **Bible Fellowship Church** Church of the Nazarene **Cornerstone Baptist Church** Des Moines Church of God First Church of Christ Harvest Community Church Heartland Assembly of God Church Holy Trinity Lutheran Church Mount Zion Baptist Church **Open Bible Fellowship** Our Lady's Immaculate Heart Church Prairie Ridge Church **Resurrection Lutheran Church** 

No Address in Data Ankeny, Polk County, Iowa, 50023, United States No Address in Data No Address in Data

No Address in Data

Saint Anne's Episcopal Church

Place of Worship	The Church of Jesus Christ of Latter Day Saints	No Address in Data
Playground	Calific	No Address in Data
Playground	69 Playgrounds	No Address in Data
School	Ankeny Centennial High School	2220 NW State St, Ankeny, IA, 50023
School	Ankeny High School	1155 SW Cherry St, Ankeny, IA, 50023
School	Ashland Ridge Elementary	2600 NW Ash Drive, Ankeny, IA, 50023
School	Crocker Elementary School	2910 SW Applewood St, Ankeny, IA, 50023
School	East Elementary School	710 SE 3rd St, Ankeny, IA, 50021
School	Heritage Elementary	301 SW Prairie Trail Pky, Ankeny, IA, 50023
School	Northeast Elementary	1705 NE Trilein Dr, Ankeny, IA, 50021
School	Northview Middle School	1302 N Ankeny Blvd, Ankeny, IA, 50023
School	Northwest Elementary School	1202 W First St, Ankeny, IA, 50023
School	Parkview Middle School	105 NW Pleasant St, Ankeny, IA, 50023
School	Prairie Ridge Middle School	1010 NW Prairie Ridge Dr, Ankeny, IA, 50023
School	Prairie Trail Elementary	1850 SW College Ave, Ankeny, IA, 50023
School	Rock Creek Elementary	3800 NW Abilene Rd, Ankeny, IA, 50023
School	Southeast Elementary School	1005 SE Trilein Dr, Ankeny, IA, 50021
School	Southview Middle School	1020 SW Cherry St, Ankeny, IA, 50023
School	Terrace Learning Center	310 NW School St, Ankeny, IA, 50023
School	Westwood Elementary School	2920 NW 9th St, Ankeny, IA, 50023
School	Ankeny Christian Academy	1604 W. 1st Street, Ankeny, IA, 50025
School	Ankeny Christian Academy Elementary	1604 W 1st Street, Ankeny, IA, 52501
School	St Luke the Evangelist Catholic School	1102 NW Weigel Dr., Ankeny, IA, 50023
Section 8 Housing	Ahepa 192 li Apartments	202 SE 30th St, Ankeny, IA, 50023
Section 8 Housing	Ahepa 192 li Apartments	112 SE 30th St, Ankeny, IA, 50021
Section 8 Housing	Ahepa Penelope 38 Apartments	717 NE 5th St, Ankeny, IA, 50021
Section 8 Housing	The Apartments Of Owl Creek	717 NE Still St, Alkeny, IA, 50021 725 SW Ankeny Rd, Ankeny, IA, 50023
Soccer Field	1 Soccer Field	Ankeny, Polk County, Iowa, 50021, United
Soccer Field	1 Succei Field	States
Soccer Field	21 Soccer Fields	Ankeny, Polk County, Iowa, 50023, United
SUD or Compling Treatment	Pridace of lower los	States
SUD or Gambling Treatment Center	Bridges of Iowa, Inc.	1985 NE 51st Place, Des Moines, IA, 50313, United States
SUD or Gambling Treatment	Central Iowa Psychological Services	Suite 105, 215 NW 18th Street , Ankeny, IA,
Center	Contrait forma i ogonological Contraco	50023, United States
SUD or Gambling Treatment	Central Iowa Psychological Services	Suite C, 2202 W. 1st Street, Ankeny, IA, 50023,
Center		United States
SUD or Gambling Treatment	Children & Families of Iowa	501 SW Ankeny Road, Ankeny, IA, 50021,
Center		United States
SUD or Gambling Treatment	UCS Healthcare	Suite M, 1555 SE Delaware, Ankeny, IA,
Center		50021, United States
Tennis Court	28 Tennis Courts	Ankeny, Polk County, Iowa, 50023, United
		States
Outdoor Volleyball Court	1 Outdoor Volleyball Court	Ankeny, Polk County, Iowa, 50021, United
		States
Outdoor Volleyball Court	9 Outdoor Volleyball Courts	Ankeny, Polk County, Iowa, 50023, United
		States
		010100