

# **Recovery Readiness Assessment: Ames**

September, 2024



Report provided to the Iowa Department of Health and Human Services

This project is supported by State Opioid Response funds through the Iowa Department of Health and Human Services, Bureau of Substance Use (IowaHHS) via a subaward from the Substance Abuse and Mental Health Services Administration (SAMHSA) of the U.S. Department of Health and Human Services (HHS). The contents are those of the author(s) and do not necessarily represent the official views of, nor an endorsement by, IowaHHS, SAMHSA/HHS, or the U.S. Government.

# **Table of contents**

| Overview  | 2  |
|---|----|
| What is a Recovery-Ready Community?   | 2  |
| What is Recovery?   | 2  |
| What is Recovery Readiness?   | 3  |
| What is a Recovery Community Organization?  | 3  |
| Is Your Community Recovery Ready?   | 4  |
| What Are the Resources in Your Community?   | 5  |
| SAMHSA Dimensions of Recovery Resources   | 6  |
| Social Determinants of Health Recovery Resources                                    | 9  |
| Which Neighborhoods in Your Community Need Additional Health Resources and Support? | 12 |
| Substance Use Vulnerability   | 12 |
| Social Determinants of Health   |    |
| Appendix 1: Data Used in this Report  | 18 |
| Appendix 2: Mutual Aid Meetings Near Ames   | 19 |
| Appendix 3: Resources Near Ames   | 20 |

### **Overview**

At the request of the lowa Department of Health and Human Services, Bureau of Substance Use, the Public Science Collaborative (PSC) developed community-specific reports to support recovery efforts in Iowa. Recognizing the need to strengthen substance use recovery efforts throughout the state, we identified a large number of existing recovery-oriented resources in Ames, which we describe and map in the following pages. We developed additional maps to identify at-risk neighborhoods that will benefit from targeted health interventions and additional community resources. For additional questions or information about this report, the data tools described, or the Public Science Collaborative, please reach out to the principal investigators of this study, Dr. Shawn Dorius at sdorius@iastate.edu, or Dr. Cassandra Dorius at cdorius@iastate.edu.

In this report, we define recovery and recovery-ready communities and describe some of the recovery organizations that are emerging across lowa. We then describe the recovery resources that we collected for your community, providing summary information about where your community has strength and where its resource base can look to grow in the future. We then show you how your community recovery services and resources align with the Substance Abuse and Mental Health Administration (SAMHSA) categories of recovery and where those resources are in your community. We also classified your community assets according to the Centers for Disease Control's social determinants of health framework, which can be useful as you think holistically about the health and well-being of people living there.

We have added two other sets of data and maps in this report that might be helpful in your recovery readiness planning. The first is a set of maps that identify substance use vulnerability for census tracts in your community. These can be helpful in knowing what kinds of substances people are most likely to be recovering from in your community, where to marshal resources and efforts to support at-risk neighborhoods, and where to plan events that meet people where they are. A second set of data and maps project neighborhood-level scores for a community health index that measures the social determinants of health problems. This index is designed to help practitioners and local community groups better understand neighborhoods that could use extra support, resources, and investments to improve the health and well-being of individuals and families.

## What is a Recovery-Ready Community?

## What is Recovery?

The Iowa Department of Health and Human Services and the Substance Abuse and Mental Health Services Administration (SAMHSA) use the following working definition:

"A process of change through which individuals improve their health and wellness, live a self-directed life, and strive to reach their full potential."

A second useful definition of recovery that has influenced the PSC approach to recovery community readiness was developed by Bill White:

"Recovery is the experience through which individuals, families, and communities impacted by severe alcohol and other drug (AOD) problems utilize internal and external resources to voluntarily resolve these problems, heal the wounds inflicted by AOD-related problems, actively manage their continued vulnerability to such problems, and develop a healthy, productive, and meaningful life."

Common to both definitions is that recovery is not a state or moment in life, but a process of moving toward better health in an actively managed and self-directed way. Recovery takes time and often involves not just the individual, but family and community. For this reason, the external resources noted in the White definition are what motivate our emphasis on recovery-ready communities. Resources outside of the individual, including housing, transportation, recreation, alcohol advertising, and schools, can lead to an early onset of recovery, longer recovery, and more stable recovery. One way these external resources contribute to recovery is through their impact on individual recovery capital. If we knew which resources were most helpful to long-run recovery, we could target towns and cities with large stocks of 'recovery resources' to grow Recovery Community Centers.

#### What is Recovery Readiness?

A recovery-ready community provides a comprehensive and supportive environment for individuals recovering from substance use disorders (SUD). This includes a continuum of care that spans prevention, treatment, and long-term recovery support. Key elements include accessible healthcare, peer support networks, educational and employment opportunities, harm reduction services, anti-stigma initiatives, and a sense of purpose. By fostering collaboration among community members, institutions, and policymakers, a recovery-ready community aims to create a nurturing ecosystem that promotes sustained recovery and overall well-being.

In lowa, a recovery-ready community supports multiple recovery pathways, meets the needs of its recovery population, is integrated and coordinated across the formal and informal recovery-oriented system of care, and has a vibrant recovery culture.

# What is a Recovery Community Organization?

Recovery organizations are groups or institutions that support individuals recovering from substance use disorders. While recovery organizations come in many forms, they share a common commitment to providing a range of services and resources to help people sustain their recovery, improve their health and well-being, and reintegrate into society. Most community-based recovery organizations will offer some form of peer support, either in the form of peer support specialists, recovery coaches, or mutual aid meetings, and a range of activities and services to grow community and connection among people in recovery. These organizations also offer a substance-free environment where all are welcome and people in recovery can receive guidance in daily living activities such as finding stable housing, a job, volunteer opportunities, recreation and social groups, and linkages to legal support, for example. A few of the most well-known recovery organizations include:

- Recovery Houses: These are safe, substance-free living environments that support people in recovery from substance use disorders. Most recovery houses provide a structured and supportive community where residents can focus on their recovery journey and live among other people in recovery. Oxford Houses are among the most well-known recovery residences.
- Recovery Community Centers: These centers are free, universal access physical spaces that offer a variety
  of services to support individuals in recovery. A typical recovery community center will host mutual aid meetings, maintain a network of local recovery coaches, engage in community advocacy for people in recovery,
  and coordinate life-skills training, social activities, employment assistance, housing assistance, and linkages
  to educational resources. They will also coordinate with first responders, parole officers, and emergency departments to support people with substance use disorders.
- Recovery Cafes: These community spaces bring people in recovery together, providing a space to socialize
  with other people in recovery, support one another, and engage in service. Cafés often provide free hot meals,
  beverages, and other basic needs to support people in recovery. They might also offer peer support and other
  activities in a welcoming, substance-free environment. The Recovery Café Network<sup>1</sup> is a good starting place
  to learn more.
- Recovery High Schools and Collegiate Recovery Programs: These educational institutions provide a supportive environment for students in recovery, helping them achieve academic success while maintaining their sobriety. They do this in much the same way as community centers and cafes, by offering peer support, community, and recovery-focused activities. Iowa currently has three collegiate recovery programs.

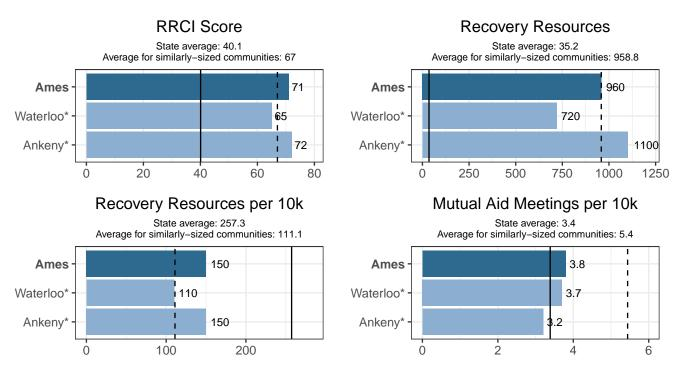
<sup>&</sup>lt;sup>1</sup>https://recoverycafenetwork.org/

## Is Your Community Recovery Ready?

We consulted scientific literature on substance use recovery and engaged key stakeholders, including people in recovery and individuals from around the country and in lowa who work directly with recoverees. From these efforts, we identify 24 categories of community-based recovery resources and services. Collecting all of that data for each of lowa's cities and towns yielded a total of nearly 40,000 community resources that support recovery. We mapped and analyzed these resources to identify a short list of 'Recovery Ready' communities across the state, culminating in the first-of-its-kind index: The Recovery Ready Community Index (RRCI).

The RRCI is comprised of three sub-indices: total number of resources, total resources per 10,000 population, and total mutual aid meetings per 10,000 population (the first two categories include all resources except mutual aid meetings). A community's score is calculated by its percentile rank among all lowa communities. For instance, the community with the most resources has a total resources percentile score of 99, while the one with the fewest has a score of 0. A community's overall recovery readiness score is the average of its percentile ranking across each of the three sub-indices. The Public Science Collaborative designed and created a public-facing, interactive dashboard that allows people to for further explore the RRCI, compare recovery readiness scores, and evaluate communities.

Figure 1 below displays recovery resources in Ames compared to the two lowa cities most similar in population, Waterloo and Ankeny, as well as the state average and average for cities in a similar population group (50,000+).



<sup>\*</sup> The lowa cities most comparable to Ames by population are Waterloo and Ankeny.

Figure 1: Recovery Resources in Ames

Ames ranks 2nd of 11 on the RRCI in its size category (50,000+). In the same population group, Ames ranks 5th in total resources, 2nd in resources per 10,000 people, and 8th in mutual aid meetings per 10,000 people.

In addition to the RRCI, a community might also consider resource diversity. That is, whether Ames has a wide range of types of resources to support multiple pathways to recovery. On this measure, Ames has 19 types of non-meeting resources, compared to the average of 19.7 for cities with a population of 50,000+.

<sup>\*\*</sup> The solid vertical line represents the average for all 944 communities in Iowa and the dashed vertical line represents the average for Iowa communities with populations of 50,000+ people.

<sup>&</sup>lt;sup>2</sup>https://publicsciencecollaborative.shinyapps.io/RRCI/

# What Are the Resources in Your Community?

Overall, Ames has 52 mutual aid meetings and 454 non-meeting recovery resources non-meeting recovery resources. The tables below include data about the specific kinds of mutual aid meetings and other recovery resources available in your community. Appendices 2 and 3 have a full list of these resources. Following the tables, we have prepared maps that break up the data into categories of similar types of resources and show where resources are located in Ames. These maps can be used to help identify areas that already have plentiful recovery resources and those that have limited resources and may need additional support.

Table 1: Types of Mutual Aid Meetings in Ames

| Meeting Type         | Total Meeting Locations | Total Meetings |
|----------------------|-------------------------|----------------|
| Alcoholics Anonymous | 16                      | 42             |
| Al-Anon              | 7                       | 7              |
| Narcotics Anonymous  | 2                       | 3              |

Table 2: Types of Recovery Resources in Ames

| Resource Type                                     | Total Resources |
|---|-----------------|
| Playground  | 82              |
| Place of Worship                                  | 58              |
| Public Park                                       | 53              |
| Baseball/Softball Diamond                         | 36              |
| Soccer Field                                      | 35              |
| Childcare Provider                                | 34              |
| Outdoor Basketball Court                          | 33              |
| Tennis Court                                      | 29              |
| Other Sports Facilities                           | 24              |
| Outdoor Volleyball Court                          | 20              |
| School  | 10              |
| SUD or Gambling Treatment Center                  | 7               |
| Mental & Behavioral Health Center                 | 5               |
| Drug Drop-off Site                                | 4               |
| Hospital  | 3               |
| Section 8 Housing                                 | 3<br>2<br>2     |
| Football Field                                    | 2               |
| Lake  | 2               |
| Library   | 2               |
| MAT Site  | 2               |
| Peer Support Provider                             | 2               |
| Shelter   | 2               |
| Beach   | 1               |
| College or University                             | 1               |
| Family Support Specialist                         | 1               |
| Intimate Partner Violence Program                 | 1               |
| Recovery Organizations (Community and Collegiate) | 1               |
| SUD Recovery Coach                                | 1               |

#### **SAMHSA Dimensions of Recovery Resources**

As defined by SAMHSA, recovery is "A process of change through which individuals improve their health and wellness, live self-directed lives, and strive to reach their full potential." Because recovery is holistic and can look different for everybody, the SAMHSA Dimensions of Recovery listed below help identify the different parts of life and the different resources that are useful in supporting recovery. The following maps identify resources in Ames that fit into each of those dimensions of recovery.

The SAMHSA Dimensions of Recovery include (Click here for more information<sup>3</sup>):

- **Community** (Peer Support–Specialists and Coaches, Recovery Organizations–Community and Collegiate, Mutual Aid Meetings, Libraries, Parks and Playgrounds, Lakes and Beaches, Trails, Sports Facilities)
- Health (Access Centers, Drug Drop Off Sites, Hospitals and Clinics, MAT Sites, Mental & Behavioral Health Centers, SUD and Gambling Treatment Centers, YMCA Gyms)
- **Home** (Childcare Providers, Recovery Housing, Section Eight Housing, Shelters, Intimate Partner Violence Programs)
- Purpose (Workforce Development Offices, Colleges and Universities, K-12 Schools, Places of Worship)

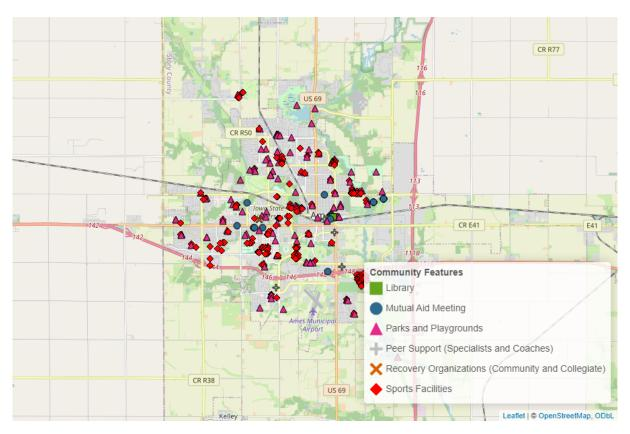


Figure 2: Community Resources in Ames

<sup>&</sup>lt;sup>3</sup>https://www.samhsa.gov/find-help/recovery

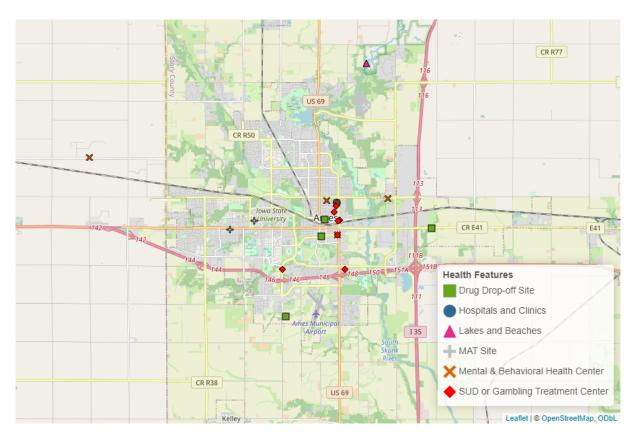


Figure 3: Health Resources in Ames

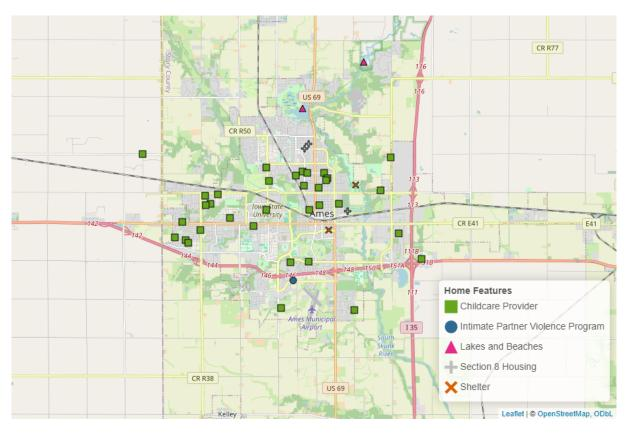


Figure 4: Home Resources in Ames

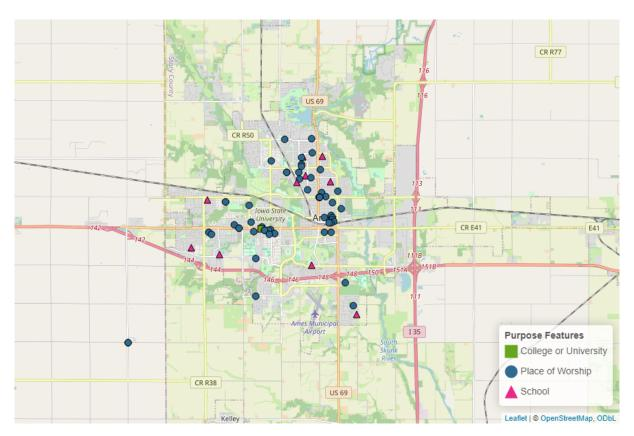


Figure 5: Purpose Resources in Ames

#### **Social Determinants of Health Recovery Resources**

The Social Determinants of Health is an established framework for thinking about the conditions of a person's life that contribute to their overall well-being. For example, a family that living in an area with limited resources supporting families and children (such as childcare providers and parks or playgrounds) may experience other struggles as a result, like increased transportation costs that place stressors on a family's finances. These maps can also be used in conjunction with the population data in the next section to help identify vulnerable populations and neighborhoods. Neighborhoods with health and substance use vulnerabilities may need greater access to specific supporting resources.

The SDOH categories include (Click here for more information<sup>4</sup>):

- Health Care Access and Quality (Access Centers, Drug Drop Off Sites, Hospitals and Clinics, MAT Sites, Mental & Behavioral Health Centers, SUD and Gambling Treatment Centers)
- Social and Community Context (Peer Support–Specialists and Coaches, Recovery Organizations–Community and Collegiate, Intimate Partner Violence Programs, Mutual Aid Meetings, Places of Worship)
- **Neighborhood and Built Environment** (Libraries, Parks and Playgrounds, YMCA Gyms, Lakes and Beaches, Trails, Sports Facilities)
- Education Access and Quality (Colleges and Universities, K-12 Schools)
- Economic Stability (Childcare Providers, Recovery Housing, Section Eight Housing, Shelters, Workforce Development Offices)

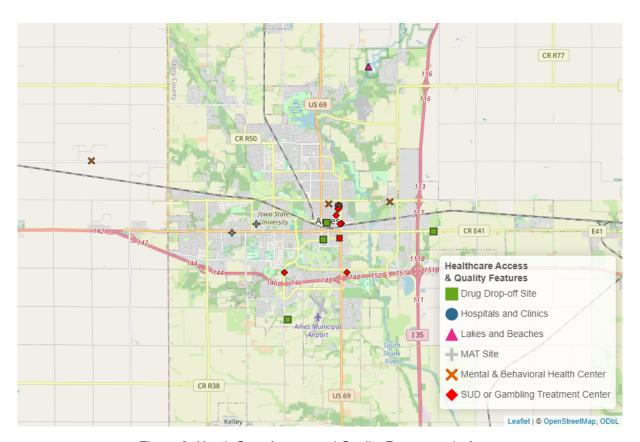


Figure 6: Heath Care Access and Quality Resources in Ames

<sup>&</sup>lt;sup>4</sup>https://health.gov/healthypeople/priority-areas/social-determinants-health

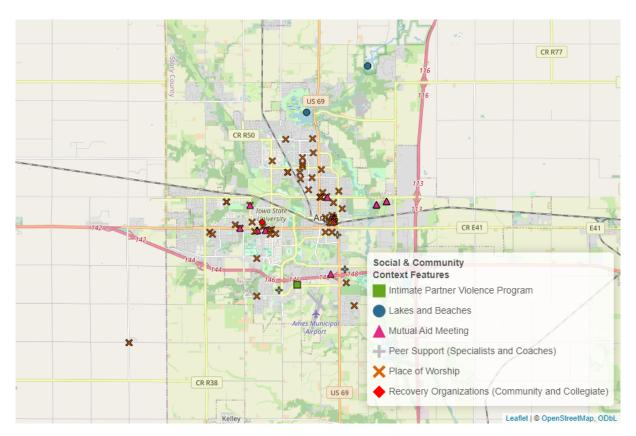


Figure 7: Social and Community Context Resources in Ames

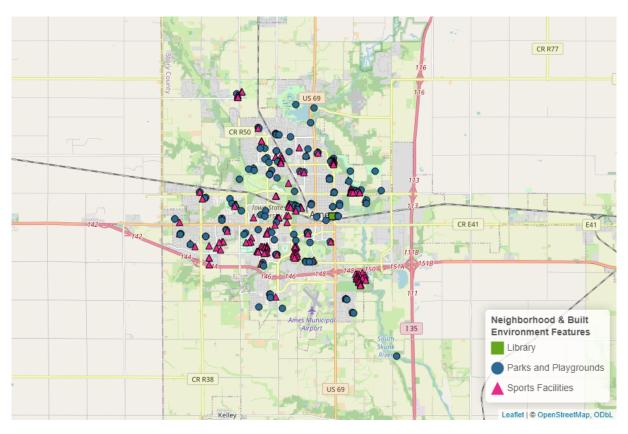


Figure 8: Neighborhood and Built Environment Resources in Ames

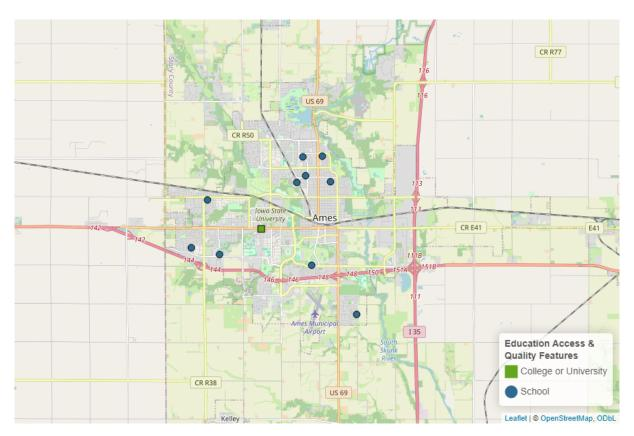


Figure 9: Education Access and Quality Resources in Ames

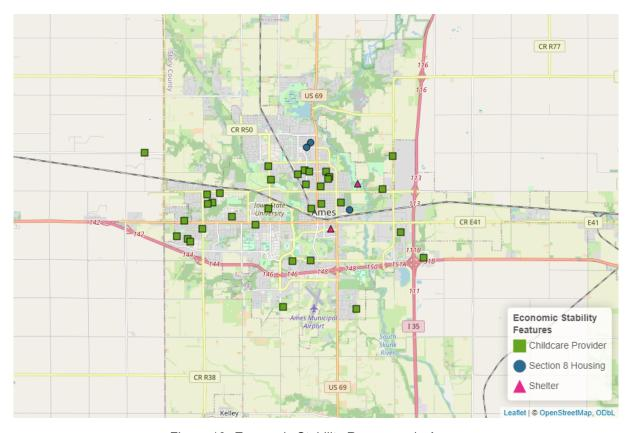


Figure 10: Economic Stability Resources in Ames

# Which Neighborhoods in Your Community Need Additional Health Resources and Support?

#### Substance Use Vulnerability

The Public Science Collaborative has developed data resources to help community organizations, local governments, and public health practitioners resources more effectively target substance use prevention, treatment, and recovery interventions to the places in greatest need. Geographic 'hot spots' identify places where local residents are at exceptionally high risk for substance use disorder. We estimated statistical models using administrative data from the Treatment Episode Admissions Dataset (TEDS-A) and the National Survey of Drug Use and Health (NSDUH) to measure significant relationships between substances of misuse and socio-demographic characteristics known to affect health equity and substance use vulnerability. These maps use Census Bureau estimates of these same neighborhood characteristics, by census tract, to create indexes for each substance. Once mapped, these data help us to identify places with especially high concentrations of at-risk characteristics that need targeted resources to reduce health inequities. You can explore the maps interactively and learn more about the underlying models on PSC's dashboard for substance use vulnerability.<sup>5</sup>

Identification of towns and neighborhoods with exceptionally high (or low) risk of harmful use of a specific substance can guide public health outreach efforts and enable more targeted, substance-specific interventions based on known neighborhood risk factors. To assist in this work, the following pages include substance use vulnerability maps for overall substance use, opioids, methamphetamine, heroin, alcohol, cannabis, cocaine, and benzodiazepines.

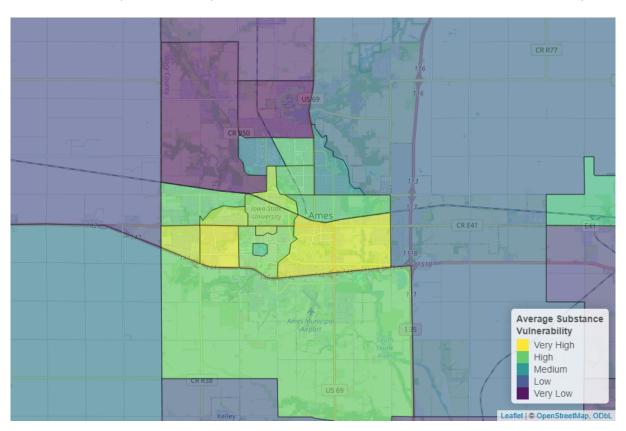


Figure 11: Overall Substance Use Vulnerability in Ames

Overall substance use vulnerability varies by neighborhood in Ames, but is generally higher than other communities in lowa. Due to neighborhood vulnerability, specific neighborhoods may benefit from a targeted approach rather than community-wide efforts. Community-wide vulnerability was highest for alcohol, and a breakdown for each substance is shown in the figures below.

<sup>&</sup>lt;sup>5</sup>https://publicsciencecollaborative.shinyapps.io/substance\_use\_vulnerability/

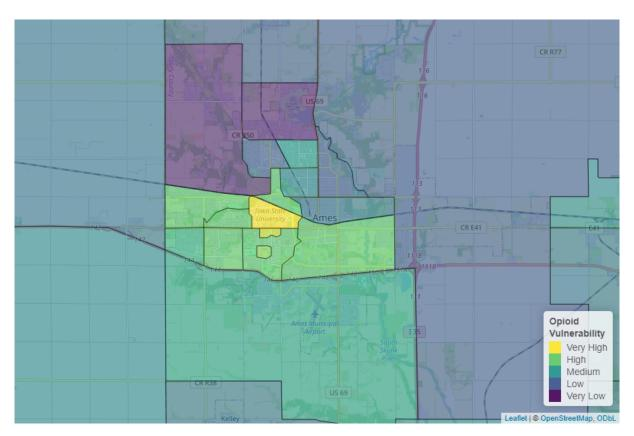


Figure 12: Opioid Vulnerability in Ames

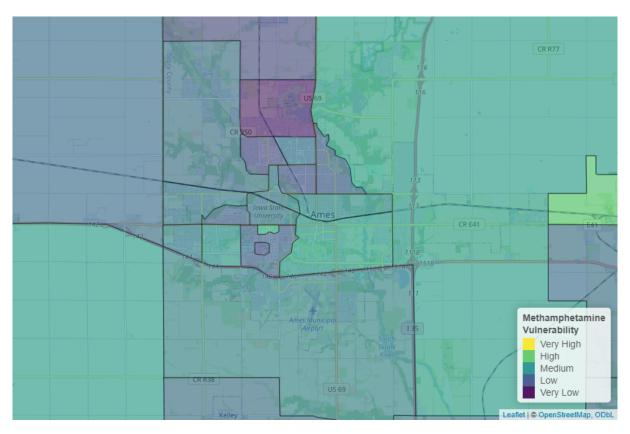


Figure 13: Methamphetamine Vulnerability in Ames

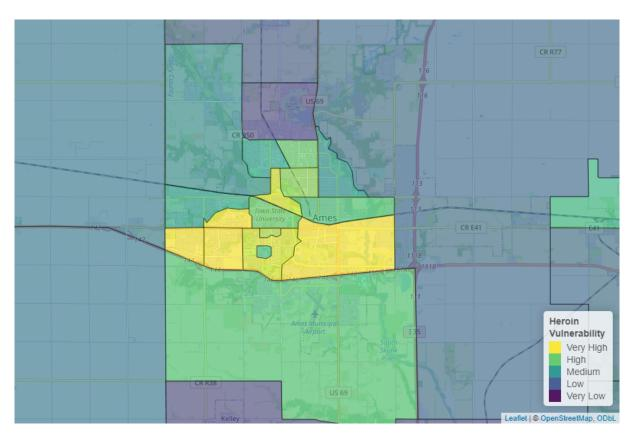


Figure 14: Heroin Vulnerability in Ames

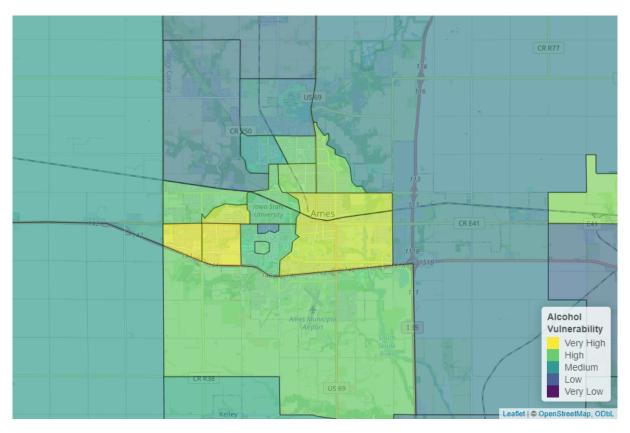


Figure 15: Alcohol Vulnerability in Ames

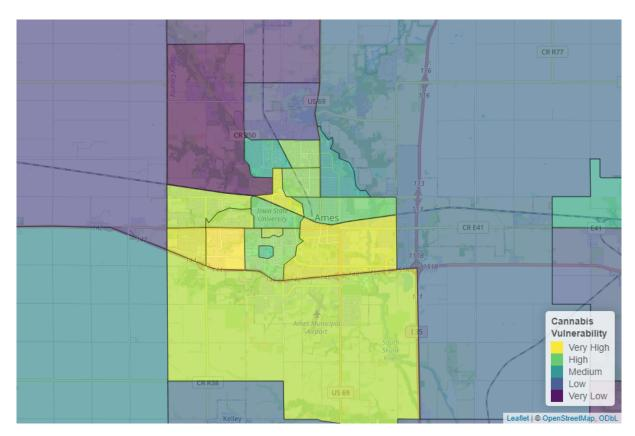


Figure 16: Cannabis Vulnerability in Ames

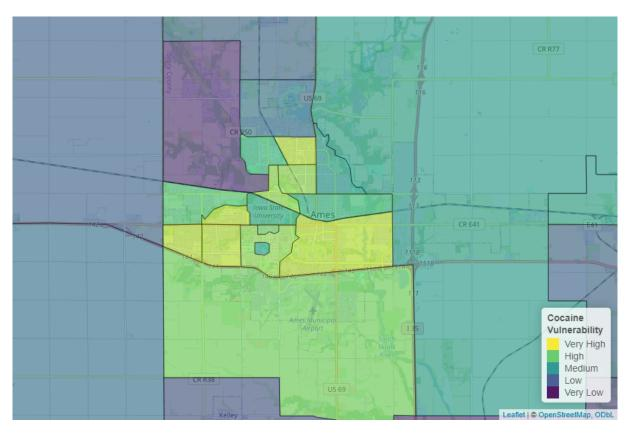


Figure 17: Cocaine Vulnerability in Ames

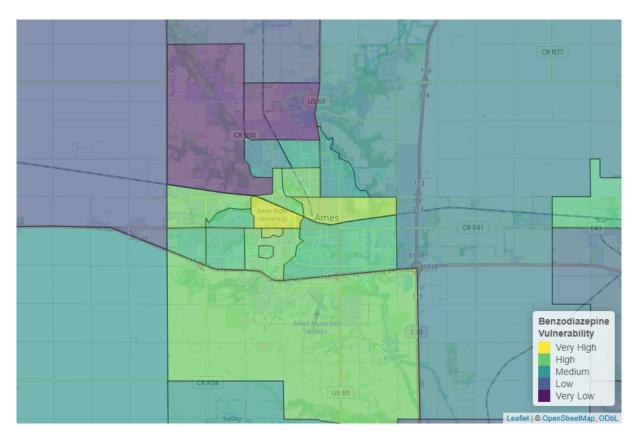


Figure 18: Benzodiazepine Vulnerability in Ames

#### **Social Determinants of Health**

In addition to the neighborhood vulnerability maps above, the Public Science Collaborative created a neighborhood map to understand health disparities in Ames that draws on well-established social determinants of health. By social determinants, we refer to social and environmental risks that can affect someone's overall health and well-being. For example, in places with high average levels of education and low unemployment rates, residents tend also to have better overall health (e.g. longer life span and more healthy years of living). In places where average incomes are low and the rates of single parenting are high, people often have worse health, including higher death rates due to overdose and fewer healthy days. Knowing something about where the social determinants of health support well-being and where their scarcity decreases well-being can help local community organizations and governments to target better investments to reduce health disparities between neighborhoods. You can interactively explore social determinants of health across the state and look at individual components on PSC's SDOH Dashboard. 6

Our index of social determinants of health looks at overall health vulnerability, education, health insurance coverage, English proficiency, unemployment, and poverty. According to the social determinants we considered, lack of English is the biggest risk factor for poor health in Ames. Overall, health risks in Ames are about equal to the average for communities in Iowa.

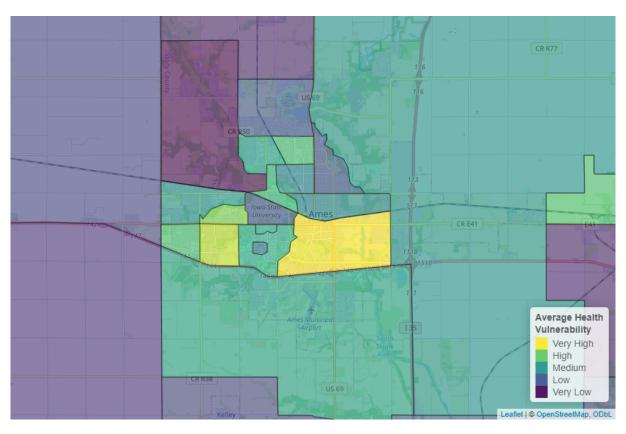


Figure 19: Overall Health Vulnerability in Ames

<sup>&</sup>lt;sup>6</sup>https://publicsciencecollaborative.shinyapps.io/sdoh/

## **Appendix 1: Data Used in this Report**

The data used in this report is a variety of recovery, community, and well-being resources that can be useful to individuals in recovery. To collect this data, we used various public resources, including government agencies and recovery websites. The data sources can be found in the table below. Our collection of data may not cover every single resource in lowa, but it represents the primarily publicly available data found through our research and following the advice of substance use experts and researchers. This data was acquired through several means, including simple downloads, manual data entry, computer reading of PDF files, scraping websites, and utilization of APIs. There are also several resource finder tools to help find a specific resource in an area, including the Recovery Resource Finder, Well-Being Resource Finder, and Physical Activity Resource Finder.

Table 3: Recovery Data Sources

| Resource Type                                     | Source   |
|---|--|
| Beach   | Iowa DNR   |
| Library   | Institute of Museum and Library Services         |
| Playground  | OpenStreetMap                                    |
| Public Park                                       | OpenStreetMap                                    |
| Trail   | OpenStreetMap                                    |
| Outdoor Basketball Court                          | OpenStreetMap                                    |
| Football Field                                    | OpenStreetMap                                    |
| Soccer Field                                      | OpenStreetMap                                    |
| Baseball/Softball Diamond                         | OpenStreetMap                                    |
| Tennis Court                                      | OpenStreetMap                                    |
| Pickleball Court                                  | OpenStreetMap                                    |
| Outdoor Volleyball Court                          | OpenStreetMap                                    |
| Other Sports Facilities                           | OpenStreetMap                                    |
| Family Support Specialist                         | Wellpoint Peer Support Inventory                 |
| Mutual Aid Meeting                                | Various Websites                                 |
| Peer Support Provider                             | Wellpoint Peer Support Inventory                 |
| Recovery Organizations (Community and Collegiate) | Manual Addition                                  |
| SUD Recovery Coach                                | Wellpoint Peer Support Inventory                 |
| Lake  | Iowa DNR   |
| Access Center                                     | Manual Addition                                  |
| Drug Drop-off Site                                | Iowa Geodata                                     |
| Hospital  | Iowa Medicaid Provider Search                    |
| MAT Site  | SAMHSA   |
| Mental & Behavioral Health Center                 | Iowa DHHS  |
| Rural Health Clinic                               | Iowa Association of Rural Health Clinics         |
| SUD or Gambling Treatment Center                  | Iowa DHHS  |
| VA Hospital or Clinic                             | U.S. Department of Veterans Affairs              |
| YMCA  | Heartland YMCA Alliance                          |
| Childcare Provider                                | Iowa DHHS  |
| Recovery Housing                                  | Iowa DHHS  |
| Section 8 Housing                                 | U.S. Department of Housing and Urban Development |
| Shelter   | Homeless Shelters Directory                      |
| Intimate Partner Violence Program                 | Iowa Coalition Against Domestic Violence         |
| Workforce Development Office                      | Iowa Workforce Development                       |
| College or University                             | Wikipedia  |
| School  | Iowa Department of Education                     |
| Place of Worship                                  | ExpertGPS.com                                    |
| State Park  | lowa DNR   |

<sup>&</sup>lt;sup>7</sup>http://public-science.org/recoveryresources

<sup>&</sup>lt;sup>8</sup>http://public-science.org/communityresources

<sup>&</sup>lt;sup>9</sup>http://public-science.org/physicalactivity

# **Appendix 2: Mutual Aid Meetings Near Ames**

Table 4: Mutual Aid Meetings in Ames

| Meeting Type         | Group                                      | Address                                     | Weekly<br>Meeting # |
|----------------------|--|---|---------------------|
| Alcoholics Anonymous | Ames Downtowners                           | 516 Kellogg Ave, Ames, IA 50010, USA        | 1                   |
| Alcoholics Anonymous | Come As You Are Women's Group              | Ames, IA 50010, USA                         | 1                   |
| Alcoholics Anonymous | EyeOpeners                                 | Ames, IA 50010, USA                         | 1                   |
| Alcoholics Anonymous | Fellowship Friday Night                    | 217 6th St, Ames, IA 50010, USA             | 1                   |
| Alcoholics Anonymous | Friday Night Online Book Club              | Ames, IA 50010, USA                         | 1                   |
| Alcoholics Anonymous | Full Support Women's Group                 | 104 N Wilmoth Ave, Ames, IA 50014,<br>USA   | 1                   |
| Alcoholics Anonymous | Harvest Vineyard                           | 320 S 17th St, Ames, IA 50010, USA          | 1                   |
| Alcoholics Anonymous | McCormick Clubhouse                        | 1201 McCormick Ave, Ames, IA 50010,<br>USA  | 19                  |
| Alcoholics Anonymous | McCormick Clubhouse -<br>Beginners Meeting | 1201 McCormick Ave, Ames, IA 50010,<br>USA  | 1                   |
| Alcoholics Anonymous | Morning Eleventh Step Meditation Meeting   | 1201 McCormick Ave, Ames, IA 50010,<br>USA  | 1                   |
| Alcoholics Anonymous | Noon Group                                 | 1015 N Hyland Ave, Ames, IA 50014,<br>USA   | 5                   |
| Alcoholics Anonymous | Online Breakfast Club                      | Ames, IA 50010, USA                         | 5                   |
| Alcoholics Anonymous | Online Sunday Morning                      | Ames, IA 50010, USA                         | 1                   |
| Alcoholics Anonymous | Sunday Night Grapeviners Group             | 2338 Lincoln Way, Ames, IA 50014, USA       | 1                   |
| Alcoholics Anonymous | The Four Horsemen                          | 420 Kellogg Ave, Ames, IA 50010, USA        | 1                   |
| Alcoholics Anonymous | Tuesday Night Big Book Discussion Group    | 217 6th St, Ames, IA 50010, USA             | 1                   |
| Al-Anon              | Adult Children AFG                         | 1517 Northwestern Ave, Ames, IA, 50010, USA | 1                   |
| Al-Anon              | Alateen Survivors                          | 217 6th St., Ames, IA, 50010, USA           | 1                   |
| Al-Anon              | Beginner's AFG                             | 1201 Mccormick Ave, Ames, IA, 50010, USA    | 1                   |
| Al-Anon              | Daily Hope and Courage AFG                 | 1201 McCormick Ave, Ames, IA, 50010,<br>USA | 1                   |
| Al-Anon              | New Hope Group AFG                         | 2622 Lincoln Way, Ames, IA, 50014, USA      | 1                   |
| Al-Anon              | Progress Not Perfection AFG                | 1201 McCormick Ave, Ames, IA, 50010,<br>USA | 1                   |
| Al-Anon              | Tuesday Night How It Works AFG             | 217 6th St, Ames, IA, 50010, USA            | 1                   |
| Narcotics Anonymous  | A New Hope                                 | 2622 Lincoln Way, Ames, IA 50014, USA       | 1                   |
| Narcotics Anonymous  | A New Hope                                 | 423 13th St, Ames, IA 50010, USA            | 2                   |

# **Appendix 3: Resources Near Ames**

Table 5: Recovery Resources in Ames

| Resource Type             | Name  | Address   |
|---------------------------|---|---|
| Baseball/Softball Diamond | Ames High School Baseball Field             | Ames, Story County, Iowa, 50010, United States    |
| Baseball/Softball Diamond | Ames High School Softball Field             | Ames, Story County, Iowa, 50010, United States    |
| Baseball/Softball Diamond | Cap Timm Field                              | Ames, Story County, Iowa, 50014, United States    |
| Baseball/Softball Diamond | Rotary Club of Ames Miracle Field           | Ames, Story County, Iowa, 50010, United<br>States |
| Baseball/Softball Diamond | 29 Baseball/Softball Diamonds               | Ames, Story County, Iowa, 50010, United<br>States |
| Baseball/Softball Diamond | 3 Baseball/Softball Diamonds                | Ames, Story County, Iowa, 50014, United<br>States |
| Outdoor Basketball Court  | Basketball Court                            | Ames, Story County, Iowa, 50010, United<br>States |
| Outdoor Basketball Court  | Basketball Courts                           | Ames, Story County, Iowa, 50012, United<br>States |
| Outdoor Basketball Court  | 18 Outdoor Basketball Courts                | Ames, Story County, Iowa, 50010, United States    |
| Outdoor Basketball Court  | 1 Outdoor Basketball Court                  | Ames, Story County, Iowa, 50012, United States    |
| Outdoor Basketball Court  | 12 Outdoor Basketball Courts                | Ames, Story County, Iowa, 50014, United States    |
| Beach                     | Peterson Park Beach                         | No Address in Data                                |
| Childcare Provider        | ACPC-Edwards                                | 820 Miller ST, Ames, IA, 50014                    |
| Childcare Provider        | ACPC-Fellows                                | 1235 20th St, Ames, IA, 50010                     |
| Childcare Provider        | ACPC-Main Center                            | 920 Carroll Ave, Ames, IA, 50010                  |
| Childcare Provider        | ACPC-Meeker                                 | 300 20th St, Ames, IA, 50010                      |
| Childcare Provider        | ACPC-Mitchell                               | 3521 Jewel DR, Ames, IA, 50010                    |
| Childcare Provider        | ACPC-Northminster Site                      | 1416 20th St, Ames, IA, 50010                     |
| Childcare Provider        | ACPC-Sawyer                                 | 4316 Ontario ST, Ames, IA, 50014                  |
| Childcare Provider        | Adventures Preschool                        | 2622 Lincoln Way, Ames, IA, 50014                 |
| Childcare Provider        | Amanda Olsen                                | 3812 Ontario ST, Ames, IA, 50014                  |
| Childcare Provider        | Ames Christian School                       | 925 S 16th St, Ames, IA, 50010                    |
| Childcare Provider        | Cassie Nance                                | 2810 Pinehurst CIR, Ames, IA, 50010               |
| Childcare Provider        | Childserve Child Care - Ames                | 1915 Philadelphia ST, Ames, IA, 50010             |
| Childcare Provider        | Christy Parker                              | 2347 210th ST, Ames, IA, 50014                    |
| Childcare Provider        | Debbie Harris                               | 1704 Burnett AVE, Ames, IA, 50010                 |
| Childcare Provider        | Eagle's Loft Early Learning Center          | 2715 Dayton Ave, Ames, IA, 50010                  |
| Childcare Provider        | Edythe Williams                             | 812 Arizona AVE, Ames, IA, 50014                  |
| Childcare Provider        | Formative Years Growing and Learning Center | 4510 Todd Dr, Ames, IA, 50014                     |
| Childcare Provider        | Foundations Learning Center                 | 56829 US Highway 30, Ames, IA, 50010              |
| Childcare Provider        | ISU Child Development Lab School            | 2222 OSBORN DR STE 351, Ames, IA, 50011           |
| Childcare Provider        | Jessica Lawson-Clipper                      | 2009 Burnett AVE, Ames, IA, 50010                 |
| Childcare Provider        | Joni King                                   | 2003 Hunziker DR, Ames, IA, 50010                 |
| Childcare Provider        | Julianne Faas                               | 5002 Clemens BLVD, Ames, IA, 50014                |
| Childcare Provider        | Kim Farrar                                  | 715 Northwestern AVE, Ames, IA, 50010             |
| Childcare Provider        | Kimberly Sitzman                            | 5416 Thackeray DR, Ames, IA, 50014                |
| Childcare Provider        | LilyPad Learning Center, Ames Research Park | 3500 University BLVD STE 102, Ames, IA, 50010     |
| Childcare Provider        | Little Peoples Childcare & Exploratory      | 306 N Franklin AVE, Ames, IA, 50014               |
| Childcare Provider        | Melanie Reed                                | 831 Wilson AVE, Ames, IA, 50010                   |
| Childcare Provider        | Natalie Short                               | 904 Arkansas AVE, Ames, IA, 50014                 |
| Childcare Provider        | Play and Learn Children's Center            | 301 Alexander AVE STE A, Ames, IA, 50010          |
| Childcare Provider        | Prairie Flower Children's Center            | 1517 Northwestern AVE, Ames, IA, 50010            |
| Childcare Provider        | Rachel Weiss                                | 124 Hartford DR, Ames, IA, 50014                  |

Childcare Provider St Paul Lutheran Preschool 610 15th St, Ames, IA, 50010 Childcare Provider University Community Childcare Inc 2623 Bruner DR, Ames, IA, 50010 Childcare Provider Vet Med Child Care Center 1520 Christensen Dr, Ames, IA, 50011 College or University Iowa State University Iowa State University, Ames, IA, 50013 Drug Drop-off Site Ames Police Department 515 Clarke Ave, Ames, IA, 50010 Hy-Vee Pharmacy 640 Lincoln Way, Ames, IA, 50010 Drug Drop-off Site Drug Drop-off Site Hy-Vee Pharmacy #1 (1013) 3800 West Lincoln Way, Ames, IA, 50010 Drug Drop-off Site NuCara Pharmacy-Ames 3600 University Blvd, Ames, IA, 50010 Family Support Specialist Children Integrated Health Home 125 S 3rd St, Ames, IA 50010 Football Field 1 Football Field Ames, Story County, Iowa, 50010, United States Football Field 1 Football Field Ames, Story County, Iowa, 50014, United States Hospital Mary Greeley Medical Center 1111 Duff Ave., Ames, la 50010 Hospital Mary Greeley Medical Ctr Psych Unit 1111 Duff Ave. Ames. la 50010 Mary Greeley Medical Ctr Rehab Unit Hospital 1111 Duff Ave, Ames, la 50010 Intimate Partner Violence A.C.C.E.S.S.- Assault Care Center 1525 Airport Road, Suite 101, Ames, IA 50014, Program Extending Shelter & Support -Main Office Lake Ada Hayden Heritage Park Lake No Address in Data No Address in Data Petersons Pit, West Lake Ames Public Library 515 Douglas Ave, Ames, IA, Library Ames Public Library Bookmobile 515 Douglas Ave, Ames, IA, Library Dr. Carver William Nebbe, MD Thielen Student Health Center, 2647 Union MAT Site Drive, Ames, IA 50011 MAT Site Katherine Eaton, NP Primary Health Care- Story County Clinic, 3510 West Lincoln Way, Ames, IA 50014 Mental & Behavioral Health JEM Enterprises of Iowa LLC 1208 Clark Ave., Ames, IA Center Mental & Behavioral Health Mainstream Living, Inc. 2012 East 13th, Ames, IA Center Mary Greeley Medical Center Mental & Behavioral Health 1111 Duff, Ames, IA Center Mental & Behavioral Health Romans Ranch, Inc. 2197 210th ST., Boone, IA Center Mental & Behavioral Health Youth and Shelter Services, Inc. 125 South 3rd ST., Ames, IA Center Georgie Tsushima Memorial Skate Park Ames, Story County, Iowa, 50010, United Other Sports Facilities States Other Sports Facilities Maple-Willow-Larch Intramural Fields Ames, Story County, Iowa, 50011, United States Other Sports Facilities 3 Other Sports Facilities Ames, Story County, Iowa, 50010, United States Other Sports Facilities 15 Other Sports Facilities Ames, Story County, Iowa, 50014, United States 4 Other Sports Facilities Story County, Iowa, 50014, United States Other Sports Facilities No Address in Data Public Park 265th Street Canoe Access Public Park Ada Hayden Heritage Park 5205 Grand Avenue, Ames, IA 50010 Ames Veterans Memorial 500 Grand Avenue, Ames, IA 50010 Public Park Anderson Sculpture Garden No Address in Data Public Park Public Park Bandshell Park 125 East 5th Street, Ames, IA 50010 Public Park Brookside Park 1325 6th Street, Ames, IA 50010 Public Park Campustown Court 204 Welch Avenue, Ames, IA 50014 Carr Park 1704 Meadowlane Avenue, Ames, IA 50010 Public Park Public Park Central Campus No Address in Data Public Park Charles & June Calhoun Park No Address in Data Public Park Christofferson Park 2130 Oakwood Road, Ames, IA 50010 Public Park Christopher Gartner Park 400 Abraham Drive, Ames, IA 50014 Public Park Country Gables Park 500 Crystal Street, Ames, IA 50010 Daley Park 340 Wilder Boulevard, Ames, IA 50014 Public Park 1323 Duff Avenue, Ames, IA 50010 **Duff Park** Public Park Emma McCarthy Lee Park No Address in Data Public Park

Franklin Park

Public Park

Public Park

Emma McCarthy Lee Park Access

3005 Oakland Street, Ames, IA 50014

147 South Franklin Avenue, Ames, IA 50014

1500 Gateway Hills Park Drive, Ames, IA 50014 Public Park Gateway Park

Greek Triangle No Address in Data Public Park

Public Park Greenbriar Park 1120 South 16th Street, Ames, IA 50010 Public Park **Hutchison Park** 4517 Hutchison Street, Ames, IA 50014

Public Park ISU Arboretum No Address in Data

Public Park Inis Grove Park 2500 Duff Avenue, Ames, IA 50010

600 South Maple Avenue, Ames, IA 50010 Public Park Ioway Creek Park

Public Park Izaak Walton League Park No Address in Data No Address in Data Public Park Landon's Lawn Public Park Lloyd Kurtz Park No Address in Data McDonald Woods Public Park No Address in Data

Public Park Moore Memorial Park 3050 Northridge Parkway, Ames, IA 50014

Public Park Moore Park No Address in Data North River Valley Park No Address in Data Public Park

Public Park Northridge Heights Park 2901 Harrison Road, Ames, IA 50010 Public Park O'Neil Park 300 South Maple Avenue, Ames, IA 50010

Public Park Old Town Park No Address in Data Public Park Parkview Park No Address in Data Public Park Reactor Woods No Address in Data No Address in Data Public Park Richardson Court Park No Address in Data Public Park Roosevelt Park No Address in Data Public Park Seating Area Sleepy Hollow Canoe Access No Address in Data Public Park South River Valley Park Public Park No Address in Data

Public Park Stuart Smith Park 1501 South 4th Street, Ames, IA 50011

Public Park Sunset Ridge Park No Address in Data

Public Park Tahira & Labh Hira Park 3622 Woodland Street, Ames, IA 50014

The Corner Lawn No Address in Data Public Park The Crescent Lawn Public Park No Address in Data Public Park The Grove No Address in Data Public Park The Horse Shoe Lawn No Address in Data Public Park The Somerset Lawn No Address in Data No Address in Data Public Park The Square Lawn Public Park Tom Evans Park No Address in Data Public Park Top-O-Hollow Park No Address in Data

Peer Support Provider Adult Integrated Health Home 2521 University Blvd, Ste 121, Ames, IA 50010

Peer Support Provider Wellness Center

424 5th St, Ames, IA 50010 Place of Worship Ames Church of the Nazarene No Address in Data Place of Worship Ames Community Church No Address in Data Place of Worship Ames Four Square Church No Address in Data Place of Worship Ames Jewish Congregation No Address in Data Place of Worship Ames Mennonite Church No Address in Data Place of Worship Ames Reformed Church No Address in Data Place of Worship Ames Seventh Day Adventist Church No Address in Data Place of Worship Ascension Lutheran Church No Address in Data No Address in Data Place of Worship Bethany Lutheran Church

Place of Worship Bethesda Lutheran Church No Address in Data Place of Worship **Bridgeway Church** No Address in Data Place of Worship Calvary United Methodist Church No Address in Data Place of Worship Campus Baptist Church No Address in Data

Place of Worship Chinese Evangelical Free Church No Address in Data Place of Worship Christ Apostolic Faith Temple No Address in Data Place of Worship Collegiate Presbyterian Church No Address in Data Place of Worship Collegiate United Methodist Church No Address in Data Community of Christ Church Place of Worship No Address in Data Place of Worship Cornerstone Church of Ames No Address in Data Place of Worship **Episcopal Parish of Ames** No Address in Data Place of Worship **Evangelical Free Church** No Address in Data First Assembly of God Church Place of Worship No Address in Data First Baptist Church of Ames Place of Worship No Address in Data Place of Worship First Christian Church No Address in Data

First Church of Christ Scientist

First Evangelical Free Church

Place of Worship

Place of Worship

No Address in Data

No Address in Data

| Place of Worship           | First United Methodist Church            | No Address in Data                             |
|----------------------------|--|--|
| Place of Worship           | Friends Meeting                          | No Address in Data                             |
| Place of Worship           | Friendship Baptist Church                | No Address in Data                             |
| Place of Worship           | Grand Avenue Baptist Church              | No Address in Data                             |
| Place of Worship           | Heartland Baptist Church                 | No Address in Data                             |
| Place of Worship           | Kingdom Hall of Jehovahs Witnesses       | No Address in Data                             |
| Place of Worship           | Korean Christian Reformed Church         | No Address in Data                             |
| Place of Worship           | Korean United Methodist Church           | No Address in Data                             |
| Place of Worship           | Lord of Life Lutheran Church             | No Address in Data                             |
| Place of Worship           | Memorial Lutheran Church                 | No Address in Data                             |
| Place of Worship           | Napier Community Church                  | No Address in Data                             |
| Place of Worship           | Napier United Methodist Church           | No Address in Data                             |
| Place of Worship           | New Life United Pentecostal Church       | No Address in Data                             |
| Place of Worship           | North Grand Church of Christ             | No Address in Data                             |
| Place of Worship           | Northminster Presbyterian Church         | No Address in Data                             |
| Place of Worship           | Oakwood Road Church                      | No Address in Data                             |
| Place of Worship           | Pleasant Grove Church                    | No Address in Data                             |
| Place of Worship           | Reorganized Church of Jesus Christ of    | No Address in Data                             |
| Flace of Worship           |  | No Address III Data                            |
| Diago of Monobin           | Latter Day Saints                        | No Address in Data                             |
| Place of Worship           | Saint Andrews Lutheran Church            | No Address in Data                             |
| Place of Worship           | Saint Cecilia Church                     | No Address in Data                             |
| Place of Worship           | Saint Johns by the Campus Church         | No Address in Data                             |
| Place of Worship           | Saint Paul Lutheran Church               | No Address in Data                             |
| Place of Worship           | Saint Thomas Aquinas Catholic Church     | No Address in Data                             |
| Place of Worship           | Stonbrook Community Church               | No Address in Data                             |
| Place of Worship           | The Church of Jesus Christ of Latter Day | No Address in Data                             |
|                            | Saints                                   |  |
| Place of Worship           | Trinity Christian Reformed Church        | No Address in Data                             |
| Place of Worship           | Unitarian Fellowship of Ames             | No Address in Data                             |
| Place of Worship           | United Church of Christ                  | No Address in Data                             |
| Place of Worship           | Unity Church of Ames                     | No Address in Data                             |
| Place of Worship           | University Lutheran Congregational       | No Address in Data                             |
|                            | Church                                   |  |
| Place of Worship           | Westside Church of Church                | No Address in Data                             |
| Place of Worship           | Willow Creek Open Bible Church           | No Address in Data                             |
| Playground                 | Barnes Family Inclusive Playground       | No Address in Data                             |
| Playground                 | Mushroom Cove                            | No Address in Data                             |
| Playground                 | Sensory Plaza                            | No Address in Data                             |
|                            |  | No Address in Data                             |
| Playground                 | Slider's Canyon                          |  |
| Playground                 | Spinner's Squall                         | No Address in Data                             |
| Playground                 | Swing Alley                              | No Address in Data                             |
| Playground                 | Swingset                                 | No Address in Data                             |
| Playground                 | 74 Playgrounds                           | No Address in Data                             |
| SUD Recovery Coach         | Recovery Support Services                | 1619 S High Ave, Ames, IA 50010                |
| Recovery Organizations     | Iowa State University Collegiate         | Student Services Bldg, 2505 Union Dr, Ames,    |
| (Community and Collegiate) | Recovery Program                         | IA 50011                                       |
| School                     | Ames High School                         | 1801 Ridgewood Drive, Ames, IA, 50010          |
| School                     | Ames Middle School                       | 3915 Mortensen Road, Ames, IA, 50014           |
| School                     | Edwards Elementary School                | 820 Miller Ave, Ames, IA, 50014                |
| School                     | Fellows Elementary School                | 1235 20th St., Ames, IA, 50010                 |
| School                     | Meeker Elementary School                 | 300 20th Street, Ames, IA, 50010               |
| School                     | Mitchell Elementary School               | 3521 Jewel Dr, Ames, IA, 50010                 |
| School                     | Northwood Pre-School                     | 3012 Duff Avenue, Ames, IA, 50010              |
| School                     | Sawyer Elementary School                 | 4316 Ontario St, Ames, IA, 50010               |
| School                     | Ames Christian School                    | 925 S 16th St, Ames, IA, 50010                 |
| School                     | St Cecilia School                        | 2900 Hoover Ave, Ames, IA, 50010               |
| Section 8 Housing          | Eastwood Apartments                      | 420 E 7th St, Ames, IA, 50010                  |
| Section 8 Housing          | Keystone And Stonehaven Apartments       | 3115 Roy Key Ave, Ames, IA, 50010              |
| Section 8 Housing          | Regency V Apartments                     | 3001 Regency Ct, Ames, IA, 50010               |
| Shelter                    | Martha's House of Hope                   | Address Confidential, Ames, IA, 50010          |
| Shelter                    | The Bridge Home                          | 225 S. Kellogg Ave, Ames, IA, 50010            |
| Soccer Field               | 27 Soccer Fields                         |  |
| Sociel Field               | ZI JUUGEI FICIUS                         | Ames, Story County, Iowa, 50010, United States |
|                            |  | Giaico   |

| Soccer Field                        | 2 Soccer Fields                              | Ames, Story County, Iowa, 50012, United                        |
|-------------------------------------|--|--|
|                                     |  | States   |
| Soccer Field                        | 6 Soccer Fields                              | Ames, Story County, Iowa, 50014, United States                 |
| SUD or Gambling Treatment<br>Center | Central Iowa Psychological Services          | Suite 100, 600 5th Street, Ames, IA, 50010,<br>United States   |
| SUD or Gambling Treatment<br>Center | Community and Family Resources, Inc.         | 1619 South High Avenue, Ames, IA, 50010,<br>United States      |
| SUD or Gambling Treatment<br>Center | Eyerly Ball Community Mental Health Services | Ste 121, 2521 University Blvd., Ames, IA, 50010, United States |
| SUD or Gambling Treatment<br>Center | New Journey Addiction Counseling, LLC        | Suite 150, 208 5th Street , Ames, IA, 50010,<br>United States  |
| SUD or Gambling Treatment<br>Center | Yss  | 1002 Douglas Street, Ames, IA, 50010, United States            |
| SUD or Gambling Treatment Center    | Yss  | 125 S. 3rd St., Ames, IA, 50010, United States                 |
| SUD or Gambling Treatment Center    | Yss  | 804 Kellogg Ave., Ames, IA, 50010, United States               |
| Tennis Court                        | 11 Tennis Courts                             | Ames, Story County, Iowa, 50010, United<br>States              |
| Tennis Court                        | 11 Tennis Courts                             | Ames, Story County, Iowa, 50012, United States                 |
| Tennis Court                        | 5 Tennis Courts                              | Ames, Story County, Iowa, 50014, United States                 |
| Tennis Court                        | 2 Tennis Courts                              | Story County, Iowa, 50010, United States                       |
| Outdoor Volleyball Court            | Sand Volleyball Court                        | Ames, Story County, Iowa, 50010, United States                 |
| Outdoor Volleyball Court            | 8 Outdoor Volleyball Courts                  | Ames, Story County, Iowa, 50010, United<br>States              |
| Outdoor Volleyball Court            | 2 Outdoor Volleyball Courts                  | Ames, Story County, Iowa, 50012, United<br>States              |
| Outdoor Volleyball Court            | 8 Outdoor Volleyball Courts                  | Ames, Story County, Iowa, 50014, United<br>States              |